NOTICE OF MEETING OF THE GOVERNING BODY OF THE CITY OF NAVASOTA, TEXAS NOVEMBER 12, 2019

Notice is hereby given that a Regular Meeting of the governing body of the City of Navasota will be held on the 12th of November, 2019 at 6:00 PM at the City Hall in the City Council Chambers, Room No. 161, located at 200 E. McAlpine Street, Navasota, Texas 77868, at which time the following subjects will be considered, to wit:

- 1. Call to Order.
- 2. Invocation Pledge of Allegiance
- 3. Remarks of visitors: Any citizen may address the City Council on any matter. Registration forms are available on the podium and/or table in the back of the city council chambers. This form should be completed and delivered to the City Secretary by 5:45 p.m. Please limit remarks to three minutes. The City Council will receive the information, ask staff to look into the matter, or place the issue on a future agenda. Topics of operational concerns shall be directed to the City Manager.
- 4. Staff Report:
 - (a) Update on ground storage tank;
 - (b) Results of Treats on the Streets;
 - (c) Report on attendance of the Texas Downtown Association Conference;
 - (d) Board and Commission update; and

(e) Reports from City Staff or City Officials regarding items of community interests, including expressions of thanks, congratulations or condolence; information regarding holiday schedules; honorary or salutary recognition of public officials, public employees, or other citizens; reminders about upcoming events organized or sponsored by the City; information regarding social, ceremonial, or community events organized or sponsored by a non-City entity that is scheduled to be attended by City officials or employees; and announcements involving imminent threats to the public health and safety of people in the City that has arisen after the posting of the agenda.

- 5. Public hearing on proposed Navasota Economic Development Corporation budget for FY 2019-2020 and a proposed Economic Development Corporation, 4B Project; a Business Improvement Grant Program in the amount of \$50,000.
- Consideration and possible action on the second reading of Resolution No. 661-19, approving the Navasota Economic Development Corporation Budget for FY 2019-2020.
- Consideration and possible action on the second reading of Resolution No. 662-19, approving a proposed Economic Development Corporation, 4B Project; a Business Improvement Grant Program in the amount of \$50,000.
- 8. Consideration and possible action on the bids received from Rent-A-Ruminant Texas

- 9. Consideration and possible action on Resolution No. 664-19, regarding the requested annexation submitted by James C. Hassell of a 102.4197 acre tract of land in the James Whitesides Survey, A-62 and the Daniel Tyler Survey, A-55, Grimes County, Texas, setting a date, time and place for a public hearing on a proposed annexation of said property by the City of Navasota.
- 10. Status Report regarding the order to repair 1519 S LaSalle.
- 11. Consideration and possible action on an extension requested for the order to repair the structure located at 1519 S LaSalle, Navasota, Texas.
- Consideration and possible action on the first reading of Ordinance No. 907-19, amending Chapter 2 Animal Control of the code of ordinances, City of Navasota, Texas.
- 13. Consent Agenda: The following items may be acted upon with one motion and vote. No separate discussion or action is necessary unless requested by the Mayor or a City Councilmember, in which event the item will be removed from the Consent Agenda for separate discussion and/or action by the City Council as part of the regular agenda.

Consent Items Are:

A. Consideration and possible action on the minutes for the month of October, 2019;

B. Consideration and possible action on the expenditures for the month of October, 2019;

C. Consideration and possible action on the second reading of Ordinance No. 908-19, Appraisal Roll - Brazos County portion; and

D. Consideration and possible action the second reading of Ordinance No. 909-19, Appraisal Roll - Grimes County portion.

14. Adjourn.

DATED THIS THE 6TH OF NOVEMBER, 2019

/BS/

BY: BRAD STAFFORD, CITY MANAGER

I, the undersigned authority, do hereby certify that the above notice of meeting of the governing body of the CITY OF NAVASOTA, is a true and correct copy of said notice and that I posted a true and correct copy of said notice in the glass bulletin board, in the foyer, on the south side of the Municipal Building as well as in the bulletin board on the north side of the Municipal Building of the City of Navasota, Texas, a place convenient and readily accessible to the general public at all times, and said notice was posted on the 6th of November, 2019 at 02:37 PM and will remain posted continuously for at least 72 hours preceding the scheduled time of said meeting. Agendas may be viewed at www.navasotatx.gov.

The City Council reserves the right to convene in Executive Session at any time deemed necessary for the consideration of confidential matters under the Texas Government Code, Sections 551.071-551.084.

DATED THIS THE 6TH OF NOVEMBER, 2019

/SMH/

BY: SUSIE M. HOMEYER, CITY SECRETARY

THIS FACILITY IS WHEELCHAIR ACCESSIBLE AND ACCESSIBLE PARKING SPACES ARE AVAILABLE. REQUESTS FOR ACCOMMODATIONS OR INTERPRETIVE SERVICES MUST BE MADE 48 HOURS PRIOR TO THIS MEETING. PLEASE CONTACT THE CITY SECRETARY'S OFFICE AT(936) 825I6475 OR (936) 825I6408 OR BY FAX AT (936) 825I2403. City of Navasota City Council Meeting 11-12-19

1. Call to order

2. Invocation and Pledges of Allegiance

3. Remarks of Visitors

Staff is unaware of anyone wishing to address the City Council.

4. Staff Report:

Update on ground storage tank – DN Tanks subcontractor is working to complete the project. Staff will provide a status report on the project.

Results of Treats on the Streets – Navasota Police Department will provide the results of Treats on the Streets.

Report on attendance of the Texas Downtown Association Conference – Jonathan Sosebee, Economic Development Specialist attended the Texas Downtown Association Annual Conference and will provide a report on the conference.

5. Public hearing on proposed Navasota Economic Development Corporation budget for FY 2019-2020 and a proposed Economic Development Corporation, 4B Project; a Business Improvement Grant Program in the amount of \$50,000.

State law requires the City Council to hold a public hearing and approve the annual budget for the Economic Development Corporation. The budget includes the parking and drainage project for downtown and \$50,000 for the Business Improvement Grant program.

6. Consideration and possible action on the second reading of Resolution No. 661-19, approving the Navasota Economic Development Corporation Budget for FY 2019-2020.

The City Council is required to approve the annual budget for the Economic Development Corporation. The NEDC Board previously approved the budget which includes funding a parking lot and drainage improvements on Railroad Street, and \$50,000 for the Business Improvement Grant program.

7. Consideration and possible action on the second reading of Resolution No. 662-19, approving a proposed Economic Development Corporation, 4B Project; a Business Improvement Grant Program in the amount of \$50,000. Proposed projects funded by the NEDC are required to be approved by the City Council if the project exceeds \$10,000. The Board approved a budget with \$50,000 allocated for the Business Improvement Grant that provides assistance to local business owners who are qualified to improve their business.

8. Consideration and possible action on the bids received from Rent-A-Ruminant Texas.

Staff has discussed utilizing goats for several years to help clean cedar creek, however, we have been unable to find a local rancher who was able to perform the work. We discovered Rent-A-Ruminant who contracts with other cities and counties for clean up projects. Rent-A-Ruminant will present their proposal for cleanup of two sections of the creek. Proposal 1 is from Brosig to LaSalle for a fee of \$10,368 and Proposal 2 from LaSalle to the Union Pacific railroad tracks for a fee of \$2,737.50. The total cost is \$13,105.50.

9. Consideration and possible action on Resolution No. 664-19, regarding the requested annexation submitted by James C. Hassell of a 102.4197 acre tract of land in the James Whitesides Survey, A-62 and the Daniel Tyler Survey, A-55, Grimes County, Texas, setting a date, time and place for a public hearing on a proposed annexation of said property by the City of Navasota. Jim Hassell recently requested that the city annex a 102.4197-acre tract of land adjacent to Pecan Lakes Golf Course and Pecan Lakes Estates. Mr. Hassell plans to develop the property into phase III of Pecan Lakes Estates.

10. Status Report regarding the order to repair 1519 S LaSalle.

The owners of 1519 S. LaSalle were asked to provide the City Council with a status report on the repairs to 1519 S. LaSalle. Staff remains in contact with the owners, and the 90-day time frame expired with a considerable amount of work remaining. Staff will provide their report at this time as well.

- 11. Consideration and possible action on an extension requested for the order to repair the structure located at 1519 S LaSalle, Navasota, Texas. The owners of 1519 S. LaSalle requested an extension to complete repairs as required by order of the City Council. Staff informed the owners they would need to provide a status report to City Council and request the extension that would be considered by City Council.
- 12. Consideration and possible action on the first reading of Ordinance No. 907-19, amending Chapter 2 Animal Control of the code of ordinances, City of Navasota, Texas.

Navasota Police Department and Animal Control officer have researched and worked to improve and update the animal control ordinance for the City. Staff addressed the changes requested by City Council during the previous meeting. 13. Consent Agenda: The following items may be acted upon with one motion and vote. No separate discussion or action is necessary unless requested by the Mayor or a City Councilmember, in which event the item will be removed from the Consent Agenda for separate discussion and/or action by the City Council as part of the regular agenda.

Consent Items Are:

A. Consideration and possible action on the minutes for the month of October 2019;

B. Consideration and possible action on the expenditures for the month of October 2019;

C. Consideration and possible action on the second reading of Ordinance No. 908-

19, Appraisal Roll - Brazos County portion; and

D. Consideration and possible action the second reading of Ordinance No. 909-

19, Appraisal Roll - Grimes County portion.

Calendar of Events

November 15 th	TCMA Region 7 Meeting
11:30 a.m.	Austin, Texas
November 25 th	City Council Meeting
6:00 p.m.	Municipal Building
November 28 th &29 th	Thanksgiving Holiday City Offices Closed
December 4 th	Food for Families Food Drive
6:00 a.m 7:00 p.m.	Mid-South Synergy Offices
December 9 th 6:00 p.m. December 24 th & 25 th	City Council Meeting Municipal Building Christmas Holidays City offices closed
January 1 st	New Year Holiday City Offices Closed

Respectfully submitted,

Brad Stafford City Manager



Vísíon Statement:

Navasota 2027: What America Wants To Be "A beautiful, progressive, vibrant, service-oriented, close-knit community filled with historical charm and promise for people and business."

Mission Statement:

"To guide Navasota's growth in a way that maintains our heritage, culture, and uniqueness while maximizing our economic and social development."



THE CITY OF NAVASOTA COUNCIL LEADERSHIP POLICY

It is the desire of the Navasota City Council to demonstrate responsible leadership by:

- (a) Establishing a 2027 Strategic Growth Map for the City of Navasota.
- (b) Assuring stable and effective city operations.
- *(c) Developing and adopting policies that will guide the growth of the City of Navasota.*
- (d) Facilitating private/public sector partnerships at the local, regional, state and federal level that will invest in the future of Navasota.
- (e) Ensuring all Navasota boards, commissions and committees are aligned with the Council's growth policies.

The Management Connection, Inc. PROFESSIONAL FACILITATORS

S.M.A.R.T. GOAL SETTING SYSTEM

Area	Today's Date	Target Date	Date Achieved
City Council Retreat	10/2/19	2019-2020	

Goal Statement: A descriptive statement of the DESIRED OUTCOME. (a S.M.A.R.T. Goal is Specific, Measurable, Actionable, Responsible and Time-bound)

The Management Connection, Inc. provided professional facilitation to the City of Navasota Council on September 4th, 2019. This document captures the Council's direction to staff.

ction	Steps (List the specific actions you will take to achieve this goal)	Target Date	Who	Percentage Completion					
	Outcome	es							
	Direction from	Council							
1.	There needs to be a discussion on how to get								
	state lawmakers to partner with the City.								
	a. Potentially inviting Schwertner,								
	Leman, and Kolkhorst to visit and	2019-	Navasota Staff						
	tour the city	2020	Ivavasota Stall						
	b. Alan Bojorquez is creating a report	lan Bojorquez is creating a report							
	card on all the legislature and looking								
	for help								
2.	Figure out a way to speed up the billing								
	cycle to reduce the lag time from end of								
	month to bill date for payments								
	a. We can make every period longer or	2019-	Navasota Staff						
	each period 31 days—it will take a	2013							
	few years, but you'll catch up	2020							
	b. Propose a staff member under Lance								
	and Rita to handle all meters—Meter								
	Maintenance Technician								
3.	The City Manager will do a cost benefit								
	analysis on the Boys and Girls Club	2019-							
	a. Benefit of having them in the	2019	Navasota Staff						
	community along with the mechanics	2020							
	of it to present to the council								



The Management Connection, Inc. PROFESSIONAL FACILITATORS

PROFESSIONAL FACIL		
 4. <u>The Council will move forward with the concept of bonds for utility and street improvements</u> a. Bonds will be broken into three-year small increments i. Focus will be on high traffic roads first ii. Host community meetings to get more buy in from the city iii. City Manager will present the numbers to council 	2019- 2020	Navasota Staff
 5. <u>Gather a proposal for a new look and cost of renovating fire station at the current location.</u> a. A rendering needs to be created to show the public 	2019- 2020	Navasota Staff
 6. <u>Review the Social Media policy (specifically</u> <u># 3 & 4) as it relates to non-city employees</u> <u>and council members</u>. a. It's a developing area legally. We should review the policy because it's from 2014 and make sure it's in accordance with current situation. 	2019- 2020	Navasota Staff
 7. <u>Design the new website</u> a. Have 2-3 citizens sit in to consult about the ease of receiving notifications. Get a mixture of people who are and aren't familiar with computers 	2019- 2020	Navasota Staff
 <u>Find more ways to get coverage in the news</u> a. <u>neighbors@theeagle.com</u> - send pictures to get included 	2019- 2020	Navasota Staff
 9. <u>Develop relationships with Boards and</u> <u>Commissions:</u> a. Have a mandatory annual meeting with members to talk about what a comp plan is, what the Council's expectations are, and that they need to be able to make decisions as a board. They need to know about open 	2019- 2020	Navasota Staff

The Management Connection, Inc. PROFESSIONAL FACILITATORS

meetings act, public information act,	
Robert's Rules of Order, ect.	
i. By being involved, we have a	
chance to educate them about	
how the city works	
ii. We don't want to take away	
their ability to think, but we	
can give them parameters	
iii. We should create a statement	
to be read before each meeting	
that says "we are our own	
board, we work toward the	
goals of the city and will stand	
by the final decision". It's a	
reminder that we're all here to	
do the best for the city. A	
mission statement to go at the	
top of the packet.	

CITY OF NAVASOTA CITY COUNCIL AGENDA

AGENDA ITEM NO.: 4. AGENDA DATE: November 12, 2019

PREPARED BY: Brad Stafford, City Manager

APPROVED BY: BS

ITEM: Staff Report:

(a) Update on ground storage tank;

(b) Results of Treats on the Streets;

(c) Report on attendance of the Texas Downtown Association Conference;

(d) Board and Commission update; and

(e) Reports from City Staff or City Officials regarding items of community interests, including expressions of thanks, congratulations or condolence; information regarding holiday schedules; honorary or salutary recognition of public officials, public employees, or other citizens; reminders about upcoming events organized or sponsored by the City; information regarding social, ceremonial, or community events organized or sponsored by a non-City entity that is scheduled to be attended by City officials or employees; and announcements involving imminent threats to the public health and safety of people in the City that has arisen after the posting of the agenda.

ITEM BACKGROUND:

BUDGETARY AND FINANCIAL SUMMARY:

STAFF RECOMMENDATION:

ATTACHMENTS:

CITY OF NAVASOTA CITY COUNCIL AGENDA

AGENDA ITEM NO.: 5. AGENDA DATE: November 12, 2019

PREPARED BY: Jonathan Sosebee, Economic Development Specialist

APPROVED BY: BS

ITEM: Public hearing on proposed Navasota Economic Development Corporation budget for FY 2019-2020 and a proposed Economic Development Corporation, 4B Project; a Business Improvement Grant Program in the amount of \$50,000.

ITEM BACKGROUND:

Each year, the Navasota Economic Development Corporation, after board approval, presents a budget to the Navasota City Council for consideration. The budget includes funding for the Railroad Street parking lot and drainage improvements and \$50,000 for the Business Improvement Grant.

Public hearing opened at _____ p.m.

Public hearing closed at _____ p.m.

BUDGETARY AND FINANCIAL SUMMARY:

STAFF RECOMMENDATION:

Staff recommends holding the public hearing.

ATTACHMENTS:

1. Proposed EDC Budget for FY2019-2020

TOTAL REVENUES

CITY OF NAVASOTA PROPOSED BUDGET WORKSHEET

181,395 178,149 160,407 360,000 252,919 0 682,000

			OSED BUDGET WOF OF: SEPTEMBEF	KSHEET 30TH, 2019				
550-ECONOMIC DEVELOPMENT				,				
REVENUES			(-		2018-2019) (2019-2	020)
	2015-2016 ACTUAL	2016-2017 ACTUAL	2017-2018 ACTUAL	CURRENT BUDGET	Y-T-D ACTUAL	PROJECTED YEAR END	REQUESTED BUDGET	PROPOSED BUDGET
TAXES AND OTHER GOVERNMT								
4-105.01 EDC PORTION OF SALES TAX	175,194	172,250	157,852	150,000	160,060	0	150,000	
4-105.02 EDC LOAN REPAYMENT	5,328	5,328	1,776	0	0	0	0	
4-120.00 INTEREST	873	571	778	0	972	0	0	
TOTAL TAXES AND OTHER GOVERNMT	181,395	178,149	160,407	150,000	161,031	0	150,000	
MISCELLANEOUS								
4-913.00 MISC. INCOME	0	0	0	10,000	0	0	10,000	
4-999.01 TRANSFER FRO RESERVES	0	0	0	200,000	0	0	122,000	
4-999.02 TRANSFER FROM BOND	0	0	0	0	91,888	0	400,000	
TOTAL MISCELLANEOUS	0	0	0	210,000	91,888	0	532,000	

CITY OF NAVASOTA PROPOSED BUDGET WORKSHEET AS OF: SEPTEMBER 30TH, 2019

550-ECONOMIC DEVELOPMENT									
ION-DEPARTMENTAL EXPENDITURES			(-		2018-2019	2019-		2020!	
	2015-2016 ACTUAL	2016-2017 ACTUAL	2017-2018 ACTUAL	CURRENT BUDGET	Y-T-D ACTUAL	PROJECTED YEAR END	REQUESTED BUDGET	PROPOSED BUDGET	
<u>30ND & LOAN DEBT</u> 500-701.00 INTEREST PAYMENT	0	0	0	30,000	13,504	0	28,000		
500-710.00 PRINCIPAL PAYMENT	0	0	0	191,000	0	0	115,000		
TOTAL BOND & LOAN DEBT	0	0	0	221,000	13,504	0	143,000		
TOTAL NON-DEPARTMENTAL	0	0	0	221,000	13,504	0	143,000		

CITY OF NAVASOTA PROPOSED BUDGET WORKSHEET AS OF: SEPTEMBER 30TH, 2019

550-ECONOMIC	DEVELOPMENT
--------------	-------------

EXPENDITURES			(-		2018-2019	2019-2020		
	2015-2016 ACTUAL	2016-2017 ACTUAL	2017-2018 ACTUAL	CURRENT BUDGET	Y-T-D ACTUAL	PROJECTED YEAR END	REQUESTED BUDGET	PROPOSED BUDGET
PERSONNEL SERVICES								
591-150.00 TRAVEL AND EDUCATION	5,378	0	50	10,000	5,200	0	10,000	
91-151.00 MEMBERSHIP & DUES	0	0	0	1,000	0	0	1,000	
TOTAL PERSONNEL SERVICES	5,378	0	50	11,000	5,200	0	11,000	
ATERIALS & SUPPLIES								
91-201.00 SPECIAL PROJECTS-GRANTS	69,400	10,152	0	10,000	0	0	110,000	
91-202.00 GENERAL SUPPLIES	48	0	0	0	0	0	0	
91-202.02 SMALL GRANTS (FASCADE SIGN E	BUS 47,805	42,420	4,907	10,000	4,200	0	10,000	
TOTAL MATERIALS & SUPPLIES	117,253	52,573	4,907	20,000	4,200	0	120,000	
ROFESSIONAL FEES								
91-600.00 PROFESSIONAL FEES	60,000	45,000	29,337	105,500	103,488	0	5,500	
TOTAL PROFESSIONAL FEES	60,000	45,000	29,337	105,500	103,488	0	5,500	
ISCELLANEOUS								
91-804.00 ADVERTISING	0	0	8,006	2,500	0	0	2,500	
91-837.00 DRUG TESTING	0	0	0	0	0	0	0	
TOTAL MISCELLANEOUS	0	0	8,006	2,500	0	0	2,500	
APITAL OUTLAY								
91-910.00 CAPITAL OUTLAY	0	0	0	0	0	0	400,000	
TOTAL CAPITAL OUTLAY	0	0	0	0	0	0	400,000	
91-910.00 CAPITAL OUTLAY	CURRENT YEAR NO PARKING LOT COM							
TOTAL COMMUNITY DEVELOPMENT	182,630	97,573	42,300	139,000	112,888	0	539,000	
OTAL EXPENDITURES	182,630	97,573	42,300	360,000	126,392	0	682,000	
EVENUE OVER/(UNDER) EXPENDITURES	(1,235)	80,576	118,106	0	126,527	0	0	

*** END OF REPORT ***

CITY OF NAVASOTA CITY COUNCIL AGENDA

AGENDA ITEM NO.: 6. AGENDA DATE: November 12, 2019

PREPARED BY: Jonathan Sosebee, Economic Development Specialist

APPROVED BY: BS

ITEM: Consideration and possible action on the second reading of Resolution No. 661-19, approving the Navasota Economic Development Corporation Budget for FY 2019-2020.

ITEM BACKGROUND:

Each year, the Navasota Economic Development Corporation, presents a budget to the Navasota City Council for consideration. The budget includes funding for the Railroad Street drainage and parking lot, as well as \$50,000 for Business Improvement Grants.

BUDGETARY AND FINANCIAL SUMMARY:

STAFF RECOMMENDATION:

Staff recommends approval of the second reading of Resolution No. 661-19, approving the Navasota Economic Development Corporation Budget for FY 2019-2020.

ATTACHMENTS:

1. Resolution No. 661-19 2. EDC Budget for FY 2019-2020

RESOLUTION NO. <u>661-19</u>

A RESOLUTION ADOPTING THE BUDGET FOR THE FISCAL YEAR BEGINNING OCTOBER 1, 2019 AND ENDING SEPTEMBER 30, 2020 FOR THE NAVASOTA ECONOMIC DEVELOPMENT CORPORATION

WHEREAS, pursuant to the laws of the State of Texas and Article VIII, Section 2 of the City Charter of the City of Navasota, the City Manager of Navasota prepared this budget covering income and expenditures for the fiscal year 2019-2020, and caused Notice of Hearing on same to be published as required by law; and

WHEREAS, a public hearing will be held by the City Council of the City of Navasota, Texas, on said proposed budget on October 28, 2019 and November 12, 2019, at which time said budget was fully considered, and interested taxpayers were heard by said City Council, which said proposed budget with changes are made a part thereof;

WHEREAS, the Navasota Economic Development Corporation voted to approve said budget at a regular meeting on October 16, 2019;

NOW THEREFORE, BE IT ORDAINED by the City Council of the City of Navasota, Texas as follows:

SECTION 1. That the budget hereto attached, is made a part hereof, and hereby approved as the official budget covering the Navasota Economic Development Corporation operation during the fiscal year beginning October 1, 2019 and ending September 30, 2020, and income and expenditures of the said city and during such time shall be on the basis of said budget.

SECTION 2. That the City Manager and/or Finance Director is authorized to invest any funds not needed for current use, whether operating funds or bond funds, as approved by the City of Navasota Investment Policy and in accordance with State Law.

SECTION 3. That the City Manager be and is hereby authorized to make intra and inter department fund transfers during the fiscal year as becomes necessary in order to avoid over expenditure of a particular budget item.

PASSED AND APPROVED ON THE FIRST READING THIS THE 28TH DAY OF OCTOBER, 2019.

BERT MILLER, MAYOR

ATTEST:

PASSED, APPROVED AND ADOPTED ON THE SECOND AND FINAL READING THIS THE $12^{\rm TH}$ DAY OF NOVEMBER, 2019.

BERT MILLER, MAYOR

ATTEST:

SUSIE M. HOMEYER, CITY SECRETARY

TOTAL REVENUES

CITY OF NAVASOTA PROPOSED BUDGET WORKSHEET

181,395 178,149 160,407 360,000 252,919 0 682,000

			OSED BUDGET WOF OF: SEPTEMBER	KSHEET 30TH, 2019				
550-ECONOMIC DEVELOPMENT				,				
REVENUES			(-		2018-2019) (2019-2	020)
	2015-2016 ACTUAL	2016-2017 ACTUAL	2017-2018 ACTUAL	CURRENT BUDGET	Y-T-D ACTUAL	PROJECTED YEAR END	REQUESTED BUDGET	PROPOSED BUDGET
TAXES AND OTHER GOVERNMT								
4-105.01 EDC PORTION OF SALES TAX	175,194	172,250	157,852	150,000	160,060	0	150,000	
4-105.02 EDC LOAN REPAYMENT	5,328	5,328	1,776	0	0	0	0	
4-120.00 INTEREST	873	571	778	0	972	0	0	
TOTAL TAXES AND OTHER GOVERNMT	181,395	178,149	160,407	150,000	161,031	0	150,000	
MISCELLANEOUS								
4-913.00 MISC. INCOME	0	0	0	10,000	0	0	10,000	
4-999.01 TRANSFER FRO RESERVES	0	0	0	200,000	0	0	122,000	
4-999.02 TRANSFER FROM BOND	0	0	0	0	91,888	0	400,000	
TOTAL MISCELLANEOUS	0	0	0	210,000	91,888	0	532,000	

CITY OF NAVASOTA PROPOSED BUDGET WORKSHEET AS OF: SEPTEMBER 30TH, 2019

550-ECONOMIC DEVELOPMENT									
ION-DEPARTMENTAL EXPENDITURES			(-		2018-2019	2019-		2020!	
	2015-2016 ACTUAL	2016-2017 ACTUAL	2017-2018 ACTUAL	CURRENT BUDGET	Y-T-D ACTUAL	PROJECTED YEAR END	REQUESTED BUDGET	PROPOSED BUDGET	
<u>30ND & LOAN DEBT</u> 500-701.00 INTEREST PAYMENT	0	0	0	30,000	13,504	0	28,000		
500-710.00 PRINCIPAL PAYMENT	0	0	0	191,000	0	0	115,000		
TOTAL BOND & LOAN DEBT	0	0	0	221,000	13,504	0	143,000		
TOTAL NON-DEPARTMENTAL	0	0	0	221,000	13,504	0	143,000		

CITY OF NAVASOTA PROPOSED BUDGET WORKSHEET AS OF: SEPTEMBER 30TH, 2019

550-ECONOMIC	DEVELOPMENT
--------------	-------------

EXPENDITURES			(•		2018-2019) (2019-2020)		
	2015-2016 ACTUAL	2016-2017 ACTUAL	2017-2018 ACTUAL	CURRENT BUDGET	Y-T-D ACTUAL	PROJECTED YEAR END	REQUESTED BUDGET	PROPOSED BUDGET
PERSONNEL SERVICES								
591-150.00 TRAVEL AND EDUCATION	5,378	0	50	10,000	5,200	0	10,000	
91-151.00 MEMBERSHIP & DUES	0	0	0	1,000	0	0	1,000	
TOTAL PERSONNEL SERVICES	5,378	0	50	11,000	5,200	0	11,000	
ATERIALS & SUPPLIES								
91-201.00 SPECIAL PROJECTS-GRANTS	69,400	10,152	0	10,000	0	0	110,000	
91-202.00 GENERAL SUPPLIES	48	0	0	0	0	0	0	
91-202.02 SMALL GRANTS (FASCADE SIGN B	BUS <u>47,805</u>	42,420	4,907	10,000	4,200	0	10,000	
TOTAL MATERIALS & SUPPLIES	117,253	52,573	4,907	20,000	4,200	0	120,000	
ROFESSIONAL FEES								
91-600.00 PROFESSIONAL FEES	60,000	45,000	29,337	105,500	103,488	0	5,500	
TOTAL PROFESSIONAL FEES	60,000	45,000	29,337	105,500	103,488	0	5,500	
ISCELLANEOUS								
91-804.00 ADVERTISING	0	0	8,006	2,500	0	0	2,500	
91-837.00 DRUG TESTING	0	0	0	0	0	0	0	
TOTAL MISCELLANEOUS	0	0	8,006	2,500	0	0	2,500	
APITAL OUTLAY								
91-910.00 CAPITAL OUTLAY	0	0	0	0	0	0	400,000	
TOTAL CAPITAL OUTLAY	0	0	0	0	0	0	400,000	
91-910.00 CAPITAL OUTLAY	CURRENT YEAR NO PARKING LOT COM							
TOTAL COMMUNITY DEVELOPMENT	182,630	97 , 573	42,300	139,000	112,888	0	539,000	
OTAL EXPENDITURES	182,630	97,573	42,300	360,000	126,392	0	682,000	
EVENUE OVER/(UNDER) EXPENDITURES	(1,235)	80,576	118,106	0	126,527	0	0	

*** END OF REPORT ***

CITY OF NAVASOTA CITY COUNCIL AGENDA

AGENDA ITEM NO.: 7. AGENDA DATE: November 12, 2019

PREPARED BY: Jonathan Sosebee, Economic Development Specialist

APPROVED BY: BS

ITEM: Consideration and possible action on the second reading of Resolution No. 662-19, approving a proposed Economic Development Corporation, 4B Project; a Business Improvement Grant Program in the amount of \$50,000.

ITEM BACKGROUND:

Annually the Navasota Economic Development Corporation approves a Business Improvement Grant Program for the purpose of promoting the development and expansion of new and existing business enterprises within the City of Navasota. The program is considered a special project and the Navasota Economic Development Corporation is required to hold a public hearing on the program. Additionally, the Navasota City Council must approve any expenditure by the Economic Development Corporation over \$10,000.

BUDGETARY AND FINANCIAL SUMMARY:

This year, the Navasota Economic Development Corporation approved a budget of \$50,000 for the Business Improvement Grant Program.

STAFF RECOMMENDATION:

Staff recommends approval on the second reading of Resolution No. 662-19, approving a proposed Economic Development Corporation, 4B Project; a Business improvement Grant Program in the amount of \$50,000.

ATTACHMENTS:

1. Resolution No. 662-19

RESOLUTION NO. <u>662-19</u>

A RESOLUTION APPROVING A PROJECT OF THE NAVASOTA ECONOMIC DEVELOPMENT CORPORATION

WHEREAS, the Navasota Economic Development Corporation desires to expend funds for a Business Improvement Grant Program administered by the Navasota Economic Development Corporation, for the City of Navasota, and as authorized by Chapter 505, Texas Local Government Code, said expenditure of \$50,000; and

WHEREAS, the Navasota Economic Development Corporation board of directors held the required public hearing and approved said project at a meeting held on October 16, 2019; and

WHEREAS, state law requires a project requiring the expenditure of more than \$10,000.00 to be approved by a resolution of the City Council authorizing the project after giving the resolution at least two (2) separate readings; and

WHEREAS, the City Council of the City of Navasota hereby desires to approve the above-referenced project; Now Therefore,

BE IT RESOLVED BY THE CITY COUNCIL OF THE CITY OF NAVASOTA, TEXAS:

1. That the City Council hereby approves the above-referenced project and the expenditure of funds of the Navasota Economic Development Corporation for the Business Improvement Grant Program, said expenditure of \$50,000.

1

PASSED AND APPROVED THIS THE 28TH DAY OF OCTOBER, 2019.

BERT MILLER, MAYOR

ATTEST:

SUSIE M. HOMEYER, CITY SECRETARY

PASSED AND APPROVED THIS THE 12TH DAY OF NOVEMBER, 2019.

BERT MILLER, MAYOR

ATTEST:

SUSIE M. HOMEYER, CITY SECRETARY

CITY OF NAVASOTA CITY COUNCIL AGENDA

AGENDA ITEM NO.: 8. AGENDA DATE: November 12, 2019

PREPARED BY: Kris Gruver, Community Outreach Specialist

APPROVED BY: BS

ITEM: Consideration and possible action on the bids received from Rent-A-Ruminant Texas

ITEM BACKGROUND:

In an effort to clean up Cedar Creek along Brule Drive, staff was asked to procure bids from Rent-A-Ruminant Texas.

The First bid is from Brosig to LaSalle, an area of 3.456 acres, in the amount of \$10,368.00

The second bid is from LaSalle to the UP RR tracks, an area of 1.095 acres, in the amount of \$2,737.50

Total \$13,105.50 for both bids.

BUDGETARY AND FINANCIAL SUMMARY:

\$13,105.50

STAFF RECOMMENDATION:

Staff recommends approval of proposal 1 and 2 from Rent-A-Ruminant Texas in the amount of \$13,105.00.

ATTACHMENTS:

Proposal 1
 Proposal 2



151 County Road 129 Rising Star, TX 76471 (469) 863-3476 kc@rentaruminant.com

October 13, 2019

Kristopher Gruver Community Outreach Specialist City of Navasota 200 E. McAlpine St. Navasota, TX 77868 Email: kgruver@navasotatx.gov

Dear Mr. Gruver,

Thank you for the opportunity to provide this eco-friendly service to the City of Navasota. Below is the proposal to provide vegetation management with the use of goats to graze down the bank of Cedar Creek.

OBJECTIVE:

City of Navasota desires to hire Rent-A-Ruminant to graze down an area that cannot be reached by traditional mowing or chemical application.

SCOPE OF WORK:

Rent-A-Ruminant will utilize approximately 120 goats to graze down the overgrown vegetation at these locations. (See map below) Services to be performed as needed business. Rent-A-Ruminant is a sole source provider.

SCHEDULE:

This location (see map below) of 3.456 acres will take approximately 15 days to complete.

Rent-A-Ruminant Responsibilities:

- Will provide a goat wrangler to stay onsite with the goats from setup through completion of work
- Will use portable electrified fencing to contain the goats for concentrated grazing and safety of the goats
- Will post "Do Not Feed Animals" and "Caution: Electrified Fencing" Signs along the perimeter of the area being worked
- Will transport all animals to and from the site
- Will provide a certificate of insurance and W-9 form as needed



151 County Road 129 Rising Star, TX 76471 (469) 863-3476 kc@rentaruminant.com

City of Navasota's Responsibilities:

- Will provide a source of clean water to be obtained by Rent-A-Ruminant.
- To inform Rent-A-Ruminant a place to stage equipment such as livestock trailer and goat wrangler's travel trailer.
- Will be responsible for informing the public of Rent-A-Ruminant's upcoming work schedule.

PRICE:

The price for the area will be \$10,368.00.

Payment is due upon completion.

Project will start at the earliest opportunity once the contract has been signed.

151 County Road 129 Rising Star, TX 76471 (469) 863-3476 kc@rentaruminant.com







151 County Road 129 Rising Star, TX 76471 (469) 863-3476 kc@rentaruminant.com

October 13, 2019

Kris Gruver Community Outreach Specialist City of Navasota 200 E. McAlpine Navasota, TX 77868

Dear Mr. Gruver,

Thank you for the opportunity to provide this eco-friendly service to the City of Navasota. Below is the proposal to provide vegetation management with the use of goats to graze down the bank of Cedar Creek.

OBJECTIVE:

City of Navasota desires to hire Rent-A-Ruminant to graze down an area that cannot be reached by traditional mowing or chemical application.

SCOPE OF WORK:

Rent-A-Ruminant will utilize approximately 120 goats to graze down the overgrown vegetation at these locations. (See map below) Services to be performed as needed business. Rent-A-Ruminant is a sole source provider.

SCHEDULE:

This location (see map below) of 1.095 acres will take approximately 4 days to complete.

Rent-A-Ruminant Responsibilities:

- Will provide a goat wrangler to stay onsite with the goats from setup through completion of work
- Will use portable electrified fencing to contain the goats for concentrated grazing and safety of the goats
- Will post "Do Not Feed Animals" and "Caution: Electrified Fencing" Signs along the perimeter of the area being worked
- Will transport all animals to and from the site
- Will provide a certificate of insurance and W-9 form as needed



151 County Road 129 Rising Star, TX 76471 (469) 863-3476 kc@rentaruminant.com

City of Navasota's Responsibilities:

- Will provide a source of clean water to be obtained by Rent-A-Ruminant.
- To inform Rent-A-Ruminant a place to stage equipment such as livestock trailer and goat wrangler's travel trailer.
- Will be responsible for informing the public of Rent-A-Ruminant's upcoming work schedule.

PRICE:

The price for the area will be \$2737.50.

Payment is due upon completion.

Project will start at the earliest opportunity once the contract has been signed.



CITY OF NAVASOTA CITY COUNCIL AGENDA

AGENDA ITEM NO.: 9. AGENDA DATE: November 12, 2019

PREPARED BY: <u>Lupe Diosdado, Community Development</u> <u>Director</u>

APPROVED BY: BS

ITEM: Consideration and possible action on Resolution No. 664-19, regarding the requested annexation submitted by James C. Hassell of a 102.4197 acre tract of land in the James Whitesides Survey, A-62 and the Daniel Tyler Survey, A-55, Grimes County, Texas, setting a date, time and place for a public hearing on a proposed annexation of said property by the City of Navasota.

ITEM BACKGROUND:

The City received a petition for annexation from James C. Hassell on October 23, 2019 requesting voluntary annexation that consists of four (4) tracts of land containing 102.4197 acres. The area proposed for annexation is located on and along the southwestern City limits line adjacent to the Pecan Lakes Estates subdivision and Pecan Lakes golf course.

BUDGETARY AND FINANCIAL SUMMARY:

none

STAFF RECOMMENDATION:

Staff recommends approval of Resolution No. 664-19, regarding the requested annexation by James C. Hassell of a 102.4197 Acre tract of land in the James Whitesides Survey, A-62 and the Daniel Tyler Survey, A-55, Grimes County, Texas, setting a date, time and place for a public hearing on a proposed annexation of certain property by the City of Navasota.

ATTACHMENTS:

- Resolution No. 664-19
 Exhibit "A" Legal Description
 Annexation Petition
 Aerial View

RESOLUTION NO. 664-19

Α RESOLUTION REGARDING THE REQUESTED ANNEXATION OF CERTAIN PROPERTY; SETTING A DATE, TIME AND PLACE FOR A PUBLIC HEARING ON A PROPOSED ANNEXATION OF CERTAIN PROPERTY BY THE CITY OF NAVASOTA, TEXAS AT THE REOUEST OF THE OWNER OF THE PROPERTY; AUTHORIZING THE CITY SECRETARY TO NOTIFY THE PUBLIC OF SAID PUBLIC HEARING AND TO TAKE ADDITIONAL ACTIONS IN FURTHERANCE OF THE THE ANNEXATION; DIRECTING COMMUNITY **DEVELOPMENT DIRECTOR TO PREPARE A SERVICE PLAN;** AND AUTHORIZING THE MAYOR TO MAKE ANY NECESSARY **OR APPROPRIATE CHANGES.**

WHEREAS, Chapter 43 of the Texas Local Government Code, V.T.C.A.,

and the City Charter of the City of Navasota, Texas ("City") authorizes the City to

annex territory in accordance with the procedures provided for therein; and

WHEREAS, the City received a written request of the property owner requesting the annexation of the area described in Exhibit "A" attached hereto and incorporated herein for all purposes; and

WHEREAS, the City desires to annex the area described in Exhibit "A"; Now Therefore,

BE IT RESOLVED BY THE CITY COUNCIL OF THE CITY OF NAVASOTA, TEXAS,

Section 1. That on the 25th day of November, 2019, at 6:00 o'clock p.m. in the City Council Chambers, City Hall, 200 E. McAlpine, Navasota, Texas, the City Council will hold a public hearing giving all interested persons the right to appear and be heard on the proposed annexation by the City of Navasota, Texas

of the property described in Exhibit "A".

Section 2. The City Secretary of the City of Navasota is hereby authorized and directed to cause notice of said hearing to be published once in a newspaper having general circulation in the City and in the above-described territory not more than twenty (20) days nor less than ten (10) days prior to the date of said public hearing, in accordance with Chapter 43 of the Texas Local Government Code. The City Secretary of the City of Navasota is hereby further authorized and directed to cause notice of said hearing to be posted on the City of Navasota's Internet website on or after the 20th day but before the 10th day before the date of the hearing and must remain posted until the date of the hearing, in accordance with Chapter 43 of the Texas Local Government Code. The City Secretary, or other appropriate staff, of the City of Navasota is hereby further authorized and directed to take any and all actions and to cause any additional notices as may be required by state law or the City Charter in furtherance of the annexation of the property described herein.

Section 3. The Community Development Director, or his designee, of the City of Navasota is hereby authorized and directed to prepare a service plan that provides for the extension of municipal services to the area to be annexed, in accordance with Chapter 43 of the Texas Local Government Code.

Section 4. In the event it is necessary or appropriate to revise any hearing date or hearing notices provided for herein, the Mayor is hereby

2

authorized to make said changes and execute any necessary documentation regarding same.

PASSED AND APPROVED THIS THE 12th DAY OF NOVEMBER, 2019.

HON. BERT MILLER, MAYOR

ATTEST:

SUSIE M. HOMEYER, CITY SECRETARY

Exhibit "A"

METES AND BOUNDS DESCRIPTION OF A 102.4197 ACRE TRACT OF LAND IN THE JAMES WHITESIDES SURVEY, A-62 AND THE DANIEL TYLER SURVEY, A-55 GRIMES COUNTY, TEXAS FOR PURPOSE OF ANNEXATION AND ZONING

All that certain tract or parcel of land, containing 102.4197 acres, in the James Whitesides Survey, Abstract 62, (A-62), and the Daniel Tyler Survey, A-55, Grimes County, Texas, being comprised of all of a 57.6204 acre tract of land as described in a deed filed for record in Volume 1711, Page 676, Real Property Records Grimes County, (R.P.R.G.C.), all of a 43.9641 acre tract of land as described in a deed filed for record in Volume 1676, Page 320, (R.P.R.G.C.), and in Volume 1677, Page 31, (R.P.R.G.C.), a 0.3736 acre portion of a call 1.2275 acre tract of land, said call 1.2275 acre tract of land being described in a deed filed for record in Volume 1676, Page 324, (R.P.R.G.C.), and a 0.4616 acre portion of the remainder of a call 27.49 acre tract of land being Tract Two, said Tract Two being described in a deed filed for record in Volume 1684, Page 451, (R.P.R.G.C.), said 102.4197 acre tract of land being more particularly described by metes and bounds as follows:

COMMENCING at an axle found in the south right-of-way line of State Highway 105, said point marking the northwest corner of the remainder of a call 291.136 acre tract of land as described in a deed filed for record in Volume 827, Page 500, (R.P.R.G.C.), and the northeast corner of the remainder of a call 26.469 acre tract of land as described in a deed filed for record in Volume 1247, Page 579, (R.P.R.G.C.);

THENCE S 01°18'45" E along the common line of the remainder of said call 291.136 acre tract of land and the remainder of said call 26.469 acre tract of land as described in Volume 1247, Page 579, (R.P.R.G.C.), a distance of 1,170.49 feet to a ¾" iron rod with "EIC" cap found marking the southwest corner of the remainder of said call 291.136 acre tract of land, the northwest corner of Reserve "A", Block 6, of Pecan Lakes Estates Phase 2, a subdivision recorded in Volume 1703, Page 286, (R.P.R.G.C.), Slide Number 200, the northwest corner of said Pecan Lakes Estates Phase 2, the southeast corner of the remainder of said call 26.469 acre tract of land as described in Volume 1247, Page 579, (R.P.R.G.C.), the northeast corner of said call 26.469 acre tract of land, and the northeast corner and POINT OF BEGINNING of the herein described 102.4197 acre tract of land;

THENCE S 01°18'45" E, along the common line of said Reserve "A", Block 6, said 43.9641 acre tract of land, and the herein described 102.4197 acre tract of land, a distance of 71.46 feet to a 5/8" iron rod found in the apparent south line of said Daniel Tyler Survey and the apparent north line of said James Whitesides Survey, marking an interior corner of said 43.9641 acre tract of land, the southwest corner of said Reserve "A", Block 6, and an interior corner of the herein described 102.4197 acre tract of land;

THENCE N 89°00'45" E, along the common line of said James Whitesides Survey, said Daniel Tyler Survey, said Reserve "A", Block 6, said 43.9641 acre tract of land, and the herein described 102.4197 acre tract of land, a distance of 30.06 feet to a 5/8" iron rod found in the west line of Lot 6, Block 6, of said Pecan Lakes Estates Phase 2, said point marking the southeast corner of said Reserve "A", Block 6, an interior corner of said 43.9641 acre tract of land, and an interior corner of the herein described 102.4197 acre tract of land;

THENCE S 00°07'52" W, along the common line of Block 6 and Block 5 of said Pecan Lakes Estates Phase 2, said 43.9641 acre tract of land, and the herein described 102.4197 acre tract of land, passing at a distance of 393.08 feet the center line of Bunker Drive, a 60 feet right-of-way, of said Pecan Lakes Estates Phase 2, also passing at a distance of 594.15 feet a ¾" iron rod with EIC cap found marking the southwest corner of Lot 9, Block 5, of said Pecan Lakes Estates Phase 2, the southwest corner of said Pecan Lakes Estates Phase 2, the northwest corner of Lot 8, Block 5, of Pecan Lakes Estates a subdivision recorded in Volume 1615, Page 372, (R.P.R.G.C.), Slide Number 162, and the most westerly northwest corner of said Pecan Lakes Estates, also passing at a distance of 1,020.88 feet the center line of Eagle View Drive, a 60 feet right-of-way, of said Pecan Lakes Estates, also passing at a distance of 1,083.24 feet a 5/8" iron rod found marking the southwest corner of Reserve "D", Block 2, of said Pecan Lakes Estates, also the most westerly southwest corner of said Pecan Lakes Estates, and the northwest corner of a call 0.2802 acre tract of land designated as a well site as described in a deed filed for recorded in Volume 1275, Page 241, (R.P.R.G.C.), also passing at a distance of 1,194.15 feet a 5/8" iron rod found marking the southwest corner of said call 0.2802 acre tract of land and the northwest corner of a call 0.5863 acre tract of land as described in a deed filed for record in Volume 1275, Page 247, (R.P.R.G.C.), a total distance of 1,214.24 feet to an angle point in the east line of said 43.9641 acre tract of land and an angle point in the east line of the herein described 102.4197 acre tract of land, a 5/8" iron rod found marking the southwest corner of said call 0.5863 acre tract of land and the most westerly northwest corner of Pecan Lakes Golf Course, LLC being the remainder of a call 188.469 acre tract of land as described in a deed filed for record in Volume 1021, Page 307, (R.P.R.G.C.);

THENCE S 00°06'49" W, along the common line of said 43.9641 acre tract of land, the remainder of said call 188.469 acre tract of land, and the herein described 102.4197 acre tract of land, a distance of 2,948.27 feet to a %" iron rod with cap found marking the southwest corner of the remainder of said call 188.469 acre tract of land, an interior corner of said 43.9641 acre tract of land, and an interior corner of the herein described 102.4197 acre tract of land, and an interior corner of the herein described 102.4197 acre tract of land;

THENCE N 88°28'34" E, along the common line of the remainder of said call 188.469 acre tract of land, said 43.9641 acre tract of land, and the herein described 102.4197 acre tract of land, a distance of 781.14 feet to a 5/8" iron rod found in the south line of the remainder of said call 188.469 acre tract of land, said point marking an interior corner of the remainder of a call 537.287 acre tract of land as described as Parcel "D" in a deed filed for record in Volume 1632, Page 324, (R.P.R.G.C.), an interior corner of said 43.9641 acre tract of land, and an interior corner of the herein described 102.4197 acre tract of land;

THENCE S 00°58'46" E, along the common line of the remainder of said call 537.287 acre tract of land, said 43.9641 acre tract of land, and the herein described 102.4197 acre tract of land, a distance of 50.00 feet to a 5/8" iron rod found marking an interior corner of the remainder of said call 537.287 acre tract of land, the southeast corner of said 43.9641 acre tract of land, and the southeast corner of the herein described 102.4197 acre tract of land; the southeast corner of said 43.9641 acre tract of land, and the southeast corner of the herein described 102.4197 acre tract of land;

THENCE S 88°28'34" W, along the common line of the remainder of said call 537.287 acre tract of land, said 43.9641 acre tract of land, and the herein described 102.4197 acre tract of land, a distance of 1,224.75 feet to a 5/8" iron rod found marking an interior corner of the remainder of said call 537.287 acre tract of land, the southwest corner of said 43.9641 acre tract of land, and an interior corner of the herein described 102.4197 acre tract of the herein described 102.4197 acre tract of land, and an interior corner of the herein described 102.4197 acre tract of land;

THENCE N 00°09'09" E, along the common line of the remainder of said call 537.287 acre tract of land, said 43.9641 acre tract of land, and the herein described 102.4197 acre tract of land, a distance of 52.76 feet to a ½" iron rod found in the west line of said 43.9641 acre tract of land, said point marking an interior corner of the remainder of said call 537.287 acre tract of land, the southeast corner of said 57.6204 acre tract of land, and an interior corner of the herein described 102.4197 acre tract of land;

THENCE S 88°28'50" W, along the common line of the remainder of said call 537.287 acre tract of land, said 57.6204 acre tract of land, and the herein described 102.4197 acre tract of land, a distance of 663.13 feet to a X'' iron rod found marking an angle point in the north line of the remainder of said call 537.287 acre tract of land, an angle point in the south line of said 57.6204 acre tract of land, and an angle point in the south line of said 57.6204 acre tract of land, and an angle point in the south line of the herein described 102.4197 acre tract of land;

THENCE S 89°43'17" W, along the common line of the remainder of said call 537.287 acre tract of land, said 57.6204 acre tract of land, and the herein described 102.4197 acre tract of land, a distance of 221.62 feet to a ½" iron rod found in the north line of the remainder of said call 537.287 acre tract of land, said point marking the southeast corner of a call 31.79 acre tract of land as described in a deed filed for record in Volume 1631, Page 840, (R.P.R.G.C.), the southwest corner of said 57.6204 acre tract of land, and the southwest corner of the herein described 102.4197 acre tract of land;

THENCE N 00°12'29" E, along the common line of said call 31.79 acre tract of land, said 57.6204 acre tract of land, and the herein described 102.4197 acre tract of land, a distance of 2,851.22 feet to a ½" iron rod with "Wisnoski" cap in the east line of said call 31.79 acre tract of land, said point marking the southwest corner of a call 10.01 acre tract of land as described in a deed filed for record in Volume 1702, Page 510, (R.P.R.G.C.), the northwest corner of said 57.6204 acre tract of land, and the most westerly northwest corner of the herein described 102.4197 acre tract of land;

THENCE S 89°48'53" E, along the common line of said call 10.01 acre tract of land, said 57.6204 acre tract of land, and the herein described 102.4197 acre tract of land, passing at a distance of 425.67 feet a ½" iron rod with "Wisnoski" cap marking the southeast corner of said call 10.01 acre tract of land and the southwest corner of the remainder of said call Tract Two, in all a total distance of 881.71 feet to a 5/8" iron rod found in the west line of said 43.9641 acre tract of land, said point marking the southeast corner of the remainder of said call Tract Two, the northeast corner of said 57.6204 acre tract of land, and an interior corner of the herein described 102.4197 acre tract of land;

THENCE N 00°09'09" E, along the common line of the remainder of said call Tract Two, said 43.9641 acre tract of land, and the herein described 102.4197 acre tract of land, passing at a distance of 918.03 feet a ½" iron rod found marking an angle point in the west line of said 43.9641 acre tract of land, the most easterly northeast corner of the remainder of said call Tract Two, the southeast corner of the remainder of said call 1.2275 acre tract of land, and the south corner of said 0.3736 acre tract of land, a total distance of 1,270.43 feet to a 5/8" iron rod set marking the northeast corner of the remainder of said call 1.2275 acre tract of land, an interior corner of said 0.3736 acre tract of land, an interior corner of said 0.3736 acre tract of land, and an interior corner of the herein described 102.4197 acre tract of land;

THENCE N 89°48'38" W, along the common line of the remainder of said call 1.2275 acre tract of land, said 0.3736 acre tract of land, and the herein described 102.4197 acre tract of land, a distance of 104.95 feet to a 5/8" iron rod set marking an angle point in the north line of the remainder of said call 1.2275 acre tract of land, an angle point in the south line of said 0.3736 acre tract of land, and an angle point in a line of the herein described 102.4197 acre tract of land, and an angle point in a line of the herein described 102.4197 acre tract of land;

THENCE S 89°15'21" W, along the common line of the remainder of said call 1.2275 acre tract of land, said 0.3736 acre tract of land, and the herein described 102.4197 acre tract of land, passing at a distance of 0.49 feet a 5/8" iron rod set marking the northwest corner of the remainder of said call 1.2275 acre tract of land, the most northerly northeast corner of the remainder of said call Tract Two, the southwest corner of said 0.3736 acre tract of land, and the southeast corner of said 0.4616 acre tract of land, a total distance of 335.62 feet to a 5/8" iron rod set in the east line of a call 2.948 acre tract of land as described in a deed filed for record in Volume 1494, Page 165, (R.P.R.G.C.), said point marking the most northerly northwest corner of the remainder of said 0.4616 acre tract of land, and an interior corner of the herein described 102.4197 acre tract of land, from which point a point in concrete marking the southeast corner of said call 2.948 acre tract of land, and an interior corner of the remainder of said call 2.948 acre tract of land, and an interior corner of the remainder of said call 2.948 acre tract of land, from which point a point in concrete marking the southeast corner of said call 2.948 acre tract of land an interior corner of the remainder of said call 2.948 acre tract of land, from which point a point in concrete marking the southeast corner of said call 2.948 acre tract of land an interior corner of the remainder of said call 2.948 acre tract of land and an interior corner of the remainder of said call 2.948 acre tract of land and an interior corner of the remainder of said call 2.948 acre tract of land and an interior corner of the remainder of said call 2.948 acre tract of land and an interior corner of the remainder of said call 2.948 acre tract of land and an interior corner of the remainder of said call 2.948 acre tract of land and an interior corner of the remainder of said call 2.948 acre tract of land and an interior corner of the remainder of said call 2.948 acre tra

THENCE N 00°12'39" E, along the common line of said call 2.948 acre tract of land, said 0.4616 acre tract of land, and the herein described 102.4197 acre tract of land, passing at a distance of 28.25 feet the fence line delineating the apparent southerly line and southeast corner of Grimes County Road 424 as listed in Volume 1226, Page 208, (R.P.R.G.C.), a total distance of 60.01 feet to a 5/8" iron rod set in the south line of a call 5.90 acre tract owned by Navasota LP Gas Co. Inc., the apparent south line of said Daniel Tyler Survey, and the apparent north line of said James Whitesides Survey, said point marking the northeast corner of said call 2.948 acre tract of land, the northeast corner of said Grimes County Road 424, the northwest corner of said 0.4616 acre tract of land, and an interior corner of the herein described 102.4197 acre tract of land;

THENCE N 89°15'21" E, along the common line of said James Whitesides Survey, said Daniel Tyler Survey, said call 5.90 acre tract of land, said 0.4616 acre tract of land, and the herein described 102.4197 acre tract of land, passing at a distance of 73.58 feet a point for corner marking the southeast corner of said call 5.90 acre tract of land, the southwest corner of a call 9.9 acre tract of land as described in a deed filed for record in Volume 1061, Page 421, (R.P.R.G.C.), a total distance of 335.11 feet to a ½" iron rod found marking an angle point in the south line of said call 9.9 acre tract of land, the northeast corner of said 0.4616 acre tract of land, the northeast corner of said 0.4616 acre tract of land, the northwest corner of said 0.3736 acre tract of land, and an angle point in a line of the herein described 102.4197 acre tract of land;

THENCE S 89°48'38" E, along the common line of said James Whitesides Survey, said Daniel Tyler Survey, said call 9.9 acre tract of land, said 0.3736 acre tract of land, and the herein described 102.4197 acre tract of land, a distance of 153.64 feet to a ½" iron rod found marking the southeast corner of said call 9.9 acre tract of land, the northeast corner of said call 0.3736 acre tract of land, an angle point in the west line of said 43.9641 acre tract of land, and an interior corner of the herein described 102.4197 acre tract of land;

THENCE N 01°20'33" W, along the common line of said call 9.9 acre tract of land, said 43.9641 acre tract of land, and the herein described 102.4197 acre tract of land, a distance of 83.36 feet to a 5/8" iron rod found in the east line of said call 9.9 acre tract of land, said point marking the southwest corner of the remainder of a call 26.469 acre tract of land as described in a deed filed for record in Volume 1303, Page 413, (R.P.R.G.C.), the northwest corner of said 43.9641 acre tract of land, and the most northerly northwest corner of the herein described 102.4197 acre tract of land, from which a ½" iron rod found in the southerly right-of-way line of State Highway 105 marking the northeast corner of said call 9.9 acre tract of land and the northwest corner of the remainder of said call 26.469 acre tract of land as described in Volume 1303, Page 413, (R.P.R.G.C.), bears N 01°20'33" W, a distance of 1,032.53 feet;

THENCE S 89°52'08" E, along the common line of the remainder of said call 26.469 acre tract of land as described in Volume 1303, Page 413, (R.P.R.G.C.), said 43.9641 acre tract of land, and the herein described 102.4197 acre tract of land, passing at a distance of 170.14 feet, a 5/8" iron rod found marking the southeast corner of the remainder of said call 26.469 acre tract of land as described in Volume 1303, Page 413, (R.P.R.G.C.), and the southwest corner of the remainder of said call 26.469 acre tract of land as described in Volume 1303, Page 413, (R.P.R.G.C.), and the southwest corner of the remainder of said call 26.469 acre tract of land as described in Volume 1247, Page 579, (R.P.R.G.C.), a total distance of 362.02 feet to the northeast corner and POINT OF BEGINNING of the herein described tract of land and containing 102.4197 acres of land.

The basis of bearing is S 00°07'52" W along the westerly line of said Pecan Lakes Estates subdivision per recorded plat.



Page 5 of 5

Petition for Annexation

TO THE MAYOR AND CITY COUNCIL OF THE CITY OF NAVASOTA, TEXAS, A HOME RULE MUNICIPALITY:

The undersigned owner(s) of the hereinafter described tract of land hereby petition(s) the governing body to extend the present city limits so as to include and annex as part of the City of Navasota, Texas (pursuant to Texas Local Government Code, Chapter 43 and the Navasota Home Rule Charter, Article II) the following described territory, to wit:

[describe the area by metes and bounds, and attach as exhibit if necessary]

The undersigned owner(s) certify that the above described land adjoins the existing corporate limits of the City of Navasota, there are no qualified voters residing in the territory to be annexed, and the persons signing this petition own a majority of the land in the territory to be annexed.

Printed Name: Title

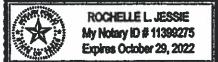
Printed Name: Title:

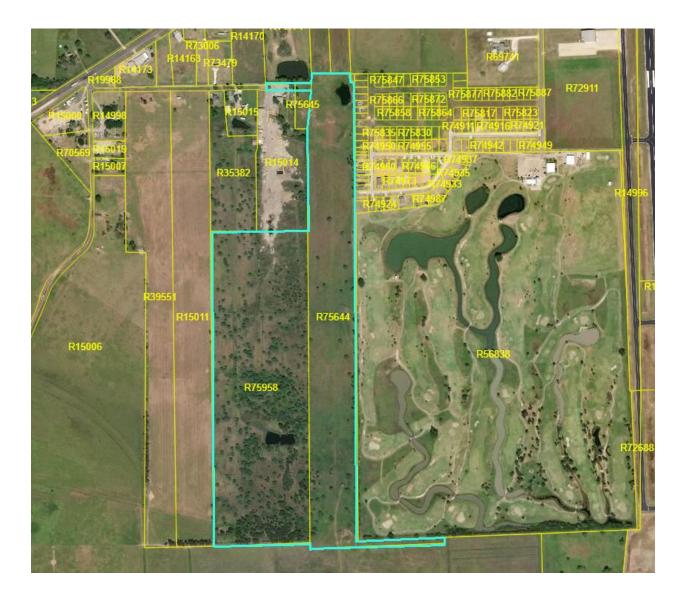
THE STATE OF TEXAS §
COUNTY OF GRIMES §

Before me, the undersigned authority, on this day personally appeared James C. Hassell, known to me to be the person(s) whose name(s) is/are subscribed to the foregoing instrument and acknowledged to me that he/she/they executed the same for the purposes and consideration therein expressed.

Given under my hand and seal of office, this 23rd day of <u>October</u> 2019. Rochale S. Gravie Notary Public in and for the State of Texas

Printed Name: Rochelle L. Jessie Commission Expires: 10/29/2022





CITY OF NAVASOTA CITY COUNCIL AGENDA

AGENDA ITEM NO.: 10. AGENDA DATE: November 12, 2019

PREPARED BY: Kris Gruver, Community Outreach Specialist

APPROVED BY: BS

ITEM: Status Report regarding the order to repair 1519 S LaSalle.

ITEM BACKGROUND:

As per the order given to the property owners of 1519 S LaSalle, the owner must return to City Council and give a status report at the expiration of the original 90 days.

Staff will also provide an update on findings based on follow up inspections.

BUDGETARY AND FINANCIAL SUMMARY:

STAFF RECOMMENDATION:

ATTACHMENTS:

- 1. Pictures 1 2. Pictures 2
- 3. Pictures 3
- 4. Pictures 4

































CITY OF NAVASOTA CITY COUNCIL AGENDA

AGENDA ITEM NO.: 11. AGENDA DATE: November 12, 2019

PREPARED BY: Kris Gruver, Community Outreach Specialist

APPROVED BY: BS

ITEM: Consideration and possible action on an extension requested for the order to repair the structure located at 1519 S LaSalle, Navasota, Texas.

ITEM BACKGROUND:

Karen Neal-Brown has requested an extension on the order to repair the building.

BUDGETARY AND FINANCIAL SUMMARY:

STAFF RECOMMENDATION:

Staff recommends allowing additional time if Ms. Neal-Brown agrees to sign an abatement agreement with the City that states if repairs are not complete by the extension date, the City will demolish the structure.

ATTACHMENTS:

1. Extension request letter

DATE: October 19, 2019

ATTENTION: Mr. Kristopher Gruver

Community Outreach Specialist

Navasota, Texas kgruver@navasotatx.gov 5016 City of via email: Tel. 936.825.6540, Ext.

FROM: Karen Neal-Brown, Property Administratrix *via email: <u>knealbrown@sbcglobal.net</u>, Tel. 469.556.8135

Patrica Chandler, Co-Administratrix via email: patchandler16@gmail.com, Tel. 206-313-5989

RE: 2nd Request for Extension of Time for Repairs at 1519 So. LaSalle Street, Navasota, TX 77868

Ec:

Attorney Jane Burrus, janeburrussatty@gmail.com

*Property Heir, Allison Neal, <u>AllisonENeal@aol.com</u>

Navasota Mayor, Bert Miller, bmiller@navasotatx.gov

Navasota City Manager, Brad Stafford, bstafford@navasotatx.gov

Mayor Pro-Tem & Councilmember, Grant E. Holt, gholt@navasotatx.gov

Navasota City Councilman, Josh Fultz, jfultz@navasotatx.gov

Navasota City Councilman, Bernie Gessner, bgessner@navasotatx.gov

Navasota City Councilman, Geoff Horn, ghorn@navasotatx.gov

Grimes County Commissioner, Precinct 3, Barbara Walker, <u>barbara.walker@grimescountytexas.gov</u>

Steven L. McCoy, Commercial Supt./Project Manager, stevelmccoy@att.net

City Secretary, Navasota, Susie Homeyer, shomeyer@navasotatx.gov

Mr. Gruver, Regarding our telephone conversation on Tuesday, October 15th -- the purpose of which being to request additional time to complete the City requested repairs at 1519 South LaSalle Street, Navastota, TX 77868, and, to confirm our plans to continue complying with City Code requests toward fulfillment of these requests. This work has been ongoing; however, it is not yet complete.

One of the reasons that I called you was due to the deadline presented to us at the hearing being ninety (90) days from the date of that council meeting (July 22nd). Ninety days from that date is October 20, tomorrow, a Sunday. This was an official city government meeting and hearing regarding our property.

We appreciated the time allotted for repairs, but were additionally advised by the Council to remain in touch with <u>you</u> regarding what was termed an "ambitious project" to complete within this timeframe (especially residing out of town and being able to come only on weekends). The Council advised that we should stay in touch with you, and could request more time, if needed. That I did on Tuesday, October 15th in a phone call.

In our conversation, your response was that you were uncertain of your authority to make this decision, and needed to consult with the City Attorney. Since the 15th, I have had no communication -- via telephone nor email (all of my information is on record). Certainly, any response via mail (or even a certified letter) would pass our deadline for compliance in completing these repairs, and not show a public record of our contact to you requesting more time, as advised.

No documented contact before the deadline could create an appearance of non-compliance, rather than our effort and desire to be fully responsive and responsible concerning this matter. I am certain you were making an effort to address this, however the deadline being eminent, the potential loss is fully our family's, alone.

Due to the seriousness of this matter – our family property, which we are on record of stating our wish to repair -- in honor of our family and community's legacy -- we must respond in seeking an appropriate answer <u>before</u> the deadline. We would be remiss in not so doing. Our hope is that the Council members and/or the City Manager can respond to our request and advise us further, if you are not fully authorized to do so, as we were advised.

We continue to want to work cooperatively with you and the City in addressing and resolving all identified issues to be in full compliance. We have made several improvements/requested repairs to the property and are committed to its completion. Although several of the requested repairs have been made, you stated your concerns that the "rusty roof" had not been addressed as yet; however, given the additional time, this request will also be addressed.

At this time, we are respectfully requesting an additional 104 days from tomorrow's deadline of October 20th to the end of January or February 1[,] 2020, as a second deadline, given the consideration of the holiday period and diminished access to workers, etc.

Our interest remains selling the property and we are in current communications with potential buyers. We look forward to an answer to our respectful, 2nd request concerning this matter, submitted before our designated deadline. Thank you for your consideration of this request.

Knb/an

CITY OF NAVASOTA CITY COUNCIL AGENDA

AGENDA ITEM NO.: 12. AGENDA DATE: November 12, 2019

PREPARED BY: <u>Mike Mize, Lieutenant</u>

APPROVED BY: BS

ITEM: Consideration and possible action on the first reading of Ordinance No. 907-19, amending Chapter 2 Animal Control of the code of ordinances, City of Navasota, Texas.

ITEM BACKGROUND:

The Navasota Animal Control Officer and the Navasota Police Department have been reviewing Chapter 2 to update and comply with current and applicable State law. Changes were made as requested by City Council during the previous meeting.

BUDGETARY AND FINANCIAL SUMMARY:

STAFF RECOMMENDATION:

Staff recommends approval of the first reading of Ordinance No. 907-19, amending Chapter 2, Animal Control of the Code of Ordinances, City of Navasota.

ATTACHMENTS:

1. Ordinance No. 907-19

ORDINANCE NO. <u>907-19</u>

AN ORDINANCE OF THE CITY OF NAVASOTA, TEXAS AMENDING CHAPTER 2, ANIMAL CONTROL, CODE OF ORDINANCES, CITY OF NAVASOTA, TEXAS PROVIDING FOR THE REGULATION OF ANIMALS WITHIN THE CITY LIMITS; PROVIDING FOR A SAVINGS AND SEVERABILITY CLAUSE; PROVIDING FOR A REPEALER CLAUSE; PROVIDING FOR AN EFFECTIVE DATE; AND PROVIDING FOR PROPER NOTICE AND MEETINGS

WHEREAS, the City Council of the City of Navasota is authorized to adopt animal control regulations pursuant to Chapter 826 of the Texas Health and Safety Code, and is authorized to define and abate nuisances pursuant to Chapter 217 of the Texas Local Government Code; and

WHEREAS, in order to enhance, promote and protect the health, safety and general welfare of the citizens of Navasota, Texas the City Council must from time to time amend and/or adopt new regulations; and

WHEREAS, the City Council finds the following regulations to be reasonable and beneficial to the general health, safety and welfare of the citizens of Navasota; and

NOW THEREFORE, BE IT ORDAINED BY THE CITY COUNCIL OF THE CITY OF NAVASOTA, TEXAS THAT:

SECTION 1.

Chapter 2, Animal Control, Article 2.01, Section 2.01.011 of the Code of Ordinances, City of Navasota, Texas, is hereby amended to read as follows:

Sec. 2.01.011 Fee for animals from outside city limits surrendered to animal shelter

For any animal surrendered from outside the city limits when ownership has been determined, a fee of one hundred dollars (\$100.00) for each animal is to be paid upon the surrender of said animal that is spayed or neutered. A fee of one hundred and fifty dollars (\$150.00) for each animal that is not spayed and/or neutered is to be paid upon the surrender of said animal. Upon payment of such fees, the animal control authority shall issue an official receipt for the amount paid.

SECTION 2.

Chapter 2, Animal Control, Article 2.01, Section 2.01.011.1 of the Code of Ordinances, City of Navasota, Texas, is hereby amended to read as follows:

Sec 2.01.011.1 Fee for animals from inside the city limits surrendered to animal shelter.

For any animal surrendered from inside the city limits when ownership has been determined, a fee of thirty five dollars (\$35.00) for each animal that is spayed/neutered is to be paid upon the surrender of said animal. A fee of sixty-five dollars (\$65.00) for each animal that is not spayed/neutered is to be paid upon the surrender of said animal. Proof of residency in the city must be provided by sufficient identification with a city address along with a city utility bill (gas and/or water) with name and address matching the identification with a city address.

SECTION 3.

Chapter 2, Animal Control, Article 2.02, Section 2.02.045 of the Code of Ordinances, City of Navasota, Texas, is hereby amended to read as follows:

Sec. 2.02.045 Fees

The animal control officer shall collect a fee equal to the amount charged to the city by the designated holding facility.

SECTION 4.

Chapter 2, Animal Control, Article 2.02, Section 2.02.046 of the Code of Ordinances, City of Navasota, Texas, is hereby amended to read as follows:

Sec. 2.02.046 Taking livestock from animal shelter without permission

It shall be unlawful for any person to take any livestock that has been impounded by the animal control authority out of the animal shelter or the designated holding facility without the permission of the animal control authority and paying the applicable fees and charges.

SECTION 5.

Chapter 2, Animal Control, Article 2.03, Section 2.03.004 of the Code of Ordinances, City of Navasota, Texas, is hereby amended to read as follows:

Sec. 2.03.004 Failure to have animal vaccinated

(a) A person commits an offense if he intentionally or knowingly owns or harbors an animal that has not been immunized by a licensed veterinarian with an antirabies vaccine in the preceding twelve (12) months.

(b) In any prosecution authorized by this section, where proof is presented that the animal was not registered indicating rabies immunization within the antirabies vaccine under the specific vaccination timeframe:

(1) It shall be an affirmative defense to any prosecution under this section if the person accused of the offense presents a certificate of vaccination issued by the veterinarian administering the antirabies vaccine on a date not more than twelve (12) months prior to such date of the offense.

(2) It shall be an affirmative defense to any prosecution under this section if the animal was less than four (4) months old on the date of the offense.

(3) It shall be an affirmative defense to any prosecution under this section if the person accused of the offense presents a certificate of vaccination of the animal with a thirty-six (36) month/3 year antirabies vaccine issued by the veterinarian administering the antirabies vaccine on a date not more than thirty-six (36) month/3 years prior to such date of the offense.

SECTION 6.

Chapter 2, Animal Control, Article 2.03, Section 2.03.006 of the Code of Ordinances, City of Navasota, Texas, is hereby amended to read as follows:

Sec. 2.03.006 Reporting of suspected rabid animals; quarantine procedures

(a) Any person having knowledge of an animal that:

- (1) Bites, scratches or attacks a person;
- (2) Has rabies or symptoms of rabies;

(3) Is exposed to but evidences no apparent symptoms of rabies; shall report the incident to the animal control authority as soon as possible, but not later than twenty-four (24) hours from the time of the incident.

(b) The owner of the biting animal will place that animal in quarantine as prescribed herein under the supervision of the animal control authority.

(c) The animal control authority will investigate each bite incident, utilizing standardized reporting forms provided by the department of state health services.

(d) Humans bitten by rodents, rabbits, birds and reptiles are excluded from only the reporting requirements of this section.

(e) When a dog or cat which has bitten a human has been identified, the owner will be required to produce the animal for ten (10) days' confinement at the owner's expense. Refusal to produce said dog or cat constitutes a violation of this section, and each day of such refusal constitutes a separate and individual violation. The ten-day observation period will begin on the day of the biting incident. The animal must be placed in the animal control facilities specified for this purpose.

(f) No wild animal will be placed in quarantine. All wild animals involved in biting incidents will be humanely destroyed in such a manner that the brain is not mutilated. The brain shall be submitted to a TDH-certified laboratory for rabies diagnosis.

(g) At the expiration of the quarantine period, the quarantined animal may be reclaimed by the owner upon satisfaction of applicable licensing and payment of all fees. If the animal is not reclaimed within seventy-two (72) hours, it will be humanely destroyed. The owner may surrender the animal to animal control facility to be humanely destroyed.

SECTION 7.

Chapter 2, Animal Control, Article 2.04, Section 2.04.001 of the Code of Ordinances, City of Navasota, Texas, is hereby amended to read as follows:

Sec. 2.04.001 Dog and cat registration

(a) All dogs and cats shall be registered with a microchip after payment of a fee of twenty dollars (\$20.00). The owner must present proof of the required animal vaccination(s) within seventy-two (72) hours of registration. A record of all microchips issued by the animal control authority shall be maintained and kept for a period of ten (10) years in the local database maintained by the Navasota Police Department.

(b) It shall be a condition of issuance of registration for an animal establishment that the licensing authority shall be permitted to inspect any and all animals and the premises where such animals are kept at any reasonable time during normal business hours.

SECTION 8.

Chapter 2, Animal Control, Article 2.04, Section 2.04.002 of the Code of Ordinances, City of Navasota, Texas, is hereby amended to read as follows:

Sec. 2.04.002 Animal establishment permit

(a) No person shall operate an animal establishment without first obtaining a permit in compliance with this section.

(b) The permit period shall begin with the first day of the fiscal year and shall run for one (1) year. Renewal applications for permits may be made within sixty (60) days prior to the expiration date. Applications for a permit to establish a new animal establishment under the provisions of this chapter may be made at any time.

(c) Annual animal establishment permits shall be issued upon payment of the applicable firsttime annual fee of two hundred and fifty dollars (\$250.00) and a renewal fee of one hundred dollars (\$100.00) each year thereafter.

(d) A person who maintains a kennel of six (6) or more dogs or cats for breeding purposes shall pay an annual permit fee. Every facility regulated by this article shall be considered a

separate enterprise requiring an individual permit and inspected yearly by the designated animal control authority.

SECTION 9.

Chapter 2, Animal Control, Article 2.04, Section 2.04.003 of the Code of Ordinances, City of Navasota, Texas, is hereby amended to read as follows:

Sec. 2.04.003 Hobby permit for keeping more than four dogs and cats

(a) It shall be unlawful to keep or harbor more than four (4) dogs or cats or any combination thereof, not to exceed a combined total of four (4) such animals four (4) months of age or older, on any premises utilized for a residential purpose, except as provided for herein.

(b) Bona fide raisers and breeders of dogs or cats strictly for a hobby shall make application with the animal control authority for permission to keep or harbor more than four (4) dogs or cats or a combination thereof. The animal control authority shall give permission to the applicant upon the following information or conditions being satisfied:

- (1) That the applicant observes this chapter in full, with no previous violations;
- (2) The purpose for the keeping or harboring of the dogs and cats;

(3) That the dogs and cats are to be housed in cages or pens inside a residence or completely enclosed area on the premises;

(4) That the dogs and cats are to be kept or harbored so as not to be a nuisance or detriment to adjoining or adjacent neighbors;

(5) That the dogs and cats shall not bark or howl excessively or create noises that cause the peace and quiet of the neighborhood or the adjacent premises to be disturbed;

(6) That the cages or pens are to be maintained in a sanitary condition so as not to create any hazards to the general health and welfare of the community or create any offensive odors to the general health and welfare of the community.

(c) The animal control authority or his/her duly designated representative, upon being satisfied that the above information has been furnished and the conditions satisfied, upon payment of a one hundred twenty-five dollar (\$125.00) permit fee, shall issue a permit for one (1) year to the applicant. This permit may be revoked at any time upon any of the conditions and requirements being violated.

SECTION 10.

Chapter 2, Animal Control, Article 2.05, Section 2.05.004 of the Code of Ordinances, City of Navasota, Texas, is hereby amended to read as follows:

Sec. 2.05.004 Impoundment generally; authority to destroy certain animals

(a) It shall be the duty of the animal control authority, police or other designee of the city to:

(1) Impound any stray animal found running at-large within the corporate limits;

(2) Impound any animal which is diseased and endangers thereby the health of a person or another animal;

(3) Impound any animal which has bitten a human or which has acted in a vicious manner as described herein;

(4) Humanely destroy an animal posing an imminent danger to persons or property under circumstances of emergency or an unclaimed animal held in excess of seventy-two (72) hours;

(5) Humanely destroy an animal that is injured to a degree presenting little or no likelihood of recovery as deemed by a licensed veterinarian or other authorized person, after reasonable attempt to contact the owner of the animal.

(b) If an animal running at-large is found upon the premises of any person, the owner or occupant thereof shall have the right to confine the animal temporarily in a humane fashion pending notification and response by the animal control authority or other authorized person. When so notified, it shall be the duty of the animal control authority to take possession and impound the animal at the city animal shelter in accordance with this chapter.

All animals impounded at the animal shelter shall be held for a minimum of seventy-two (c) (72) hours, during which time the owner, upon satisfactory proof to the animal control authority of ownership and of inoculation of the animal for rabies as required by this chapter within the twelve (12) months immediately preceding the date of such redemption, may redeem the owner's dog or cat upon the payment of an impoundment fee of twenty five dollars (\$25.00) if not microchipped, or twenty dollars (\$20.00) if microchipped, for the first impoundment, twenty five dollars (\$25.00) for the second impoundment and fifty dollars (\$50.00) for each impoundment thereafter, as long as the animal is spayed/neutered. If the animal is not spayed or neutered on the third impoundment, the impoundment fee will be one hundred dollars (\$100.00), which includes the fee charged to spay/neuter the animal. A boarding fee of five dollars (\$5.00) per day per animal must be paid upon redemption for care of animals, and all other fees provided by this chapter. Proof of inoculation must be presented to the animal control authority within seventy-two (72) hours after the release of such animal. Failure to do so shall constitute a misdemeanor, and appropriate charges may be filed against the owner for violation of this chapter and any permit issued pursuant to this chapter may be revoked subject to appeal as provided by this chapter.

(d) The animal control authority and any police officer shall have the authority to impound any dog found at-large in the city, and shall have the authority while in pursuit, subject to applicable legal requirements and constitutional requirements, to enter onto private property to apprehend said animal. It shall be unlawful for any person to hamper or interfere with any animal control authority or police officer of the city while enforcing any provision of this chapter, and they are authorized to issue a citation to any person who does hamper or interfere with any animal control authority or police officer in the performance of their duties.

(e) Should the owner of any dog that is being pursued or that has been caught present himself to the animal control authority or police officer of the city who has apprehended or is attempting to apprehend the animal, such officer may return the dog forthwith to the owner unless the dog is acting viciously or has bitten any human or other animal, in which case it shall be impounded as provided elsewhere in this chapter. If the animal is released to its owner, the owner shall be issued citations for each violation that the animal control authority or police officer deems were committed by such owner.

(f) An animal control authority or police officer is authorized to employ all humane means of capturing any dog or cat found to be at-large in violation of any ordinance of the city. This shall include, but not be limited to, the use of cages with snap-shut doors in which food and water shall be provided. Persons owning or in control of property may request that such cages be placed on their property to assist in capturing animals trespassing thereon. Persons who refuse to allow such cages to be placed on their property shall not be considered aggrieved sufficiently to warrant the officer of the city otherwise exerting maximum effort to capture animals of which they may have complained. Such cages may also be placed as necessary upon any city-owned property or other public property where permission of the controlling body has been obtained. The removal of an animal from such cage other than by a duly authorized agent of the city, and the act of tampering with or damaging such a cage, shall be deemed a misdemeanor. Each cage shall bear notice to this effect.

SECTION 11.

Chapter 2, Animal Control, Article 2.05, Section 2.05.005 of the Code of Ordinances, City of Navasota, Texas, is hereby amended to read as follows:

Sec. 2.05.005 Adoption of impounded animals

The animal control authority shall be authorized to place for adoption any animal impounded by the city under the following conditions:

(1) The animal control authority shall be the sole judge as to whether an animal is healthy enough for adoption and its health and age adequate for vaccination. However, such decision by the animal control authority shall not constitute a warranty of the health or age of the animal.

(2) For animals adoption fees, see most recent City resolution establishing said adoption fees, which amount shall include the registration of said animal.

(3) In addition to the adoption fee, if said animal is not vaccinated, the adopting person shall present to the animal control authority a current vaccination certificate from any veterinarian within seventy-two (72) hours, excluding weekends and/or holidays, for each adopted animal. Failure to obtain the vaccination within seventy-two (72) hours of the adoption date shall authorize the re-impoundment of the animal.

SECTION 12.

Appendix A, Fee Schedule, Article A11.000 Animal Shelter, Section A11.001 Pet Adoption, of the Code of Ordinances, City of Navasota, Texas, is hereby amended to read as follows:

Sec. A11.001 Pet adoption

- (a) Dogs 6 months or older: \$70.00.
- (b) Puppies younger than 6 months: \$80.00.
- (c) Cats 6 months or older: \$60.00.
- (d) Kittens younger than 6 months: \$70.00.

Micro chipping – if animal is already micro chipped - \$10.00 shall be deducted from fee.

Fee includes: dewormer, vaccinations (DHLPD), flea dip, spay/neuter, food, and other costs.

SECTION 13.

Appendix A, Fee Schedule, Article A11.000 Animal Shelter, is hereby amended by repealing Section A11.002 Surrender fees and Section A11.003 Fee to bond animal out of pound, in their entirety, Code of Ordinances, City of Navasota, Texas.

<u>SECTION 14.</u> SAVINGS CLAUSE

All provisions of any ordinance, resolution or other action of the City in conflict with this Ordinance are hereby repealed to the extent they are in conflict. Any remaining portions of said ordinances, resolutions or other actions shall remain in full force and effect.

SECTION 15. SEVERABILITY

Should any section, subsection, sentence, clause or phrase of this Ordinance be declared unconstitutional or invalid by a court of competent jurisdiction, it is expressly provided that any and all remaining portions of this Ordinance shall remain in full force and effect. The City Council hereby declares that it would have passed this Ordinance, and each section, subsection, sentences and clauses and phrases remaining should any provision be declared unconstitutional or invalid.

SECTION 16. REPEALER

Any other ordinance or parts of ordinances in conflict with this Ordinance are hereby expressly repealed.

SECTION 17. EFFECTIVE DATE

This Ordinance shall become effective upon adoption and publication as required by law.

SECTION 18.

PROPER NOTICE AND MEETINGS

It is hereby officially found and determined that the meetings at which this Ordinance was passed were open to the public as required and that public notice of the time, place and purpose of said meetings were given as required by the Open Meetings Act, Chapter 551 of the Texas Government Code.

PASSED AND APPROVED ON FIRST READING THIS THE 12TH DAY OF NOVEMBER, 2019.

BERT MILLER, MAYOR

ATTEST:

SUSIE M. HOMEYER, CITY SECRETARY

PASSED AND APPROVED ON SECOND READING THIS 9TH DAY OF DECEMBER, 2019.

BERT MILLER, MAYOR

ATTEST:

SUSIE M. HOMEYER, CITY SECRETARY

CITY OF NAVASOTA CITY COUNCIL AGENDA

AGENDA ITEM NO.: 13. AGENDA DATE: November 12, 2019

PREPARED BY: <u>Susie M. Homeyer, City Secretary</u>

APPROVED BY: BS

ITEM: Consent Agenda: The following items may be acted upon with one motion and vote. No separate discussion or action is necessary unless requested by the Mayor or a City Councilmember, in which event the item will be removed from the Consent Agenda for separate discussion and/or action by the City Council as part of the regular agenda.

Consent Items Are:

A. Consideration and possible action on the minutes for the month of October, 2019;

B. Consideration and possible action on the expenditures for the month of October, 2019;

C. Consideration and possible action on the second reading of Ordinance No. 908-19, Appraisal Roll - Brazos County portion; and

D. Consideration and possible action the second reading of Ordinance No. 909-19, Appraisal Roll - Grimes County portion.

STAFF RECOMMENDATION:

Staff recommends approval of the minutes for the month of October 2019; the expenditures for the month of October 2019; the second reading of Ordinance No. 908-19, appraisal roll - Brazos County portion and the second reading of Ordinance No. 909-19. appraisal roll - Grimes County portion.

ATTACHMENTS:

- 1. Minutes 10/14/2019 2. Minutes 10/28/2019
- 3. Expenditures for October 20194. Ordinance No. 908-19
- 5. Ordinance No. 909-19

MINUTES REGULAR MEETING OCTOBER 14, 2019

The City Council of the City of Navasota, Grimes County, Texas met at the City Council Chambers, Room No. 161, located at 200 E. McAlpine Street at 6:00 p.m., Navasota, Texas on the above date with the following being present:

Bernie Gessner, Councilmember, Place # 1 Geoff Horn, Councilmember, Place # 2 Josh M. Fultz, Councilmember, Place # 3 Bert Miller, Mayor, Place # 4 Grant E. Holt, Mayor Pro-Tem, Place # 5

Thus constituting a quorum.

STAFF PRESENT: Brad Stafford, City Manager; Susie M. Homeyer, City Secretary; Lance Hall, Finance Director; Lupe Diosdado, Community Development Director; Hung Mai, IT Specialist; Jonathan Soresbee, Community Development Specialist; Kathrine Thogersen, Administrative Assistant/Deputy City Secretary; Jose Coronilla, Director of Streets and Sanitation and Gloria May, Librarian.

VISITORS: Connie Clements, Deborah Richardson, Andrea Perrard, Mac Vaughn, John Winkler, Clarence Lewis and Tara Gamble.

THE ITEMS ON THE AGENDA WERE TAKEN UP IN DUE ORDER AS FOLLOWS:

- 1. Mayor Bert Miller called the meeting to order at 6:00 p.m.
- 2. Invocation was given by Mac Vaughn. The City Council, staff members and visitors then recited the Pledge of Allegiance to the American Flag and the Texas Flag.
- 3. Remarks of visitors: None.
- 4. Staff report:
 - (a) Economic Development Specialist Jonathan Sosebee gave an update on the website.

- (b) City Manager Brad Stafford gave an update on the results for National Night Out;
- (c) City Manager Brad Stafford gave an update on the Treats on the Street event;
- (d) Librarian Gloria May gave an update on library activities;
- (e) It was the consensus of the City Council to have the first meeting in November 2019 on November 12, 2019 due to the Veteran's Holiday on November 11, 2019;
- (f) Councilmember Bernie Gessner gave an update on the latest Planning and Zoning meeting. City Manager Brad Stafford gave an update on the latest Navasota Economic Development Corporation meeting. Mayor Bert Miller went over the Boards and Commission liason list for the next quarter.
- (g) Councilmembers and staff informed the audience about upcoming events.
- 5. Councilmember Geoff Horn moved to award the bid for the 2018 SCADA Improvements project to Trac-N-Trol, Inc., along with further negotiations in the amount of \$408,208.00 with the City Manager and Utility Director, seconded by Councilmember Josh Fultz and with each Councilmember voting AYE, the motion carried.
- Councilmember Bernie Gessner moved to approve Change Order No. 1 for the 2019 Street Improvements Project in the amount of \$3,000.00 to CEC Engineering Consultants, seconded by Councilmember Josh Fultz and with each Councilmember voting AYE, the motion carried.
- 7. Councilmember Josh Fultz moved to approve additional inspection fees for the Foster Street Drainage Improvement Project in the amount of \$2,00.00 to CEC Engineering Consultants, seconded by Councilmember Geoff Horn and with each Councilmember voting AYE, the motion carried.
- 8. A public hearing was held regarding changing the zoning from A/O: Agriculture/Open Space District to B-1: General Business District for the properties legally described as A0046 J. Moore, Tract 16-3, Acres 59.16 and

A0046 J. Moore, Tract 30-9, Acres 45.35 changing the current zoning from A/O: Agriculture/Open Space District to M-1: Light Industrial District for the properties legally described as A0046 J. Moore, Tract 1, Acres 75.96, A0046 J. Moore, Tract 55, Acres 3.30 and A0046 J. Moore, Tract 13-6, Acres 77.04, located in Navasota, Grimes County, Texas. Mayor Bert Miller opened the public hearing at 6:46 p.m. With no comments from the public, Mayor Bert Miller closed the public hearing at 6:50 p.m.

- 9. Mayor Pro-Tem Grant Holt moved to approve the first reading of Ordinance No. 906-19, changing the zoning from A/O: Agriculture/Open Space District to B-1: General Business District for the properties legally described as A0046 J. Moore, Tract 16-3, Acres 59.16 and A0046 J. Moore, Tract 30-9, Acres 45.35 changing the current zoning from A/O: Agriculture/Open Space District to M-1: Light Industrial District for the properties legally described as A0046 J. Moore, Tract 1, Acres 75.96, A0046 J. Moore, Tract 55, Acres 3.30 and A0046 J. Moore, Tract 13-6, Acres 77.04, located in Navasota, Grimes County, Texas, seconded by Councilmember Bernie Gessner and with each Councilmember voting AYE, the motion carried.
- 10. Councilmember Bernie Gessner moved to approve the second reading of Ordinance No. 904-19, vacating a public alleyway located at Block 3 of the McNair Addition of the City of Navasota, Texas, and authorizing execution of an instrument conveying said property to abutting property owners, seconded by Mayor Pro-Tem Grant Holt. The following votes were recorded:

AYES: Mayor Bert Miller, Mayor Pro-Tem Grant Holt, Councilmember Bernie Gessner and Councilmember Josh Fultz

NAYS: None

ABSTAIN: Councilmember Geoff Horn

Mayor Bert Miller announced that the motion carried.

11. The City Council reviewed the Quarterly Investment Report for the quarter ending September 30, 2019.

- 12. Councilmember Bernie Gessner moved to approve the second reading of Ordinance No. 905-19, amending Chapter 3, Article 3.06 Signs, Section 3.06.010 of the City of Navasota, Texas regarding Home Occupation Signs, seconded by Councilmember Josh Fultz and with each Councilmember voting AYE, the motion carried.
- 13. Councilmember Bernie Gessner moved to appoint Bert Miller, Kathy Prescott, Kevin Clark, Roger Lawrence and Brittany Bay to the Navasota Economic Development Corporation, seconded by Councilmember Josh Fultz and with each Councilmember voting AYE, the motion carried.

Councilmember Geoff Horn moved to appoint Randy Peters, Patty Tokoly, Baker Goodwin and Todd Wisner to the Planning and Zoning Commission. There was not a second to this motion. Mayor Bert Miller moved to appoint Randy Peters, Baker Goodwin, Todd Wisner and James Harris to the Planning and Zoning Commission. There was not a second to this motion. Councilmember Josh Fultz moved to appoint Randy Peters, Patty Tokoly, Todd Wisner and James Harris to the Planning and Zoning Commission, seconded by Mayor Pro-Tem Grant Holt and with each Councilmember voting AYE, the motion carried. Mayor Bert Miller moved to appoint James Hammie, Taylor Perry and Baker Goodwin as full-time members of the Board of Adjustments and Judy Duncan and Jonathan Jennings as alternates, seconded by Councilmember Geoff Horn and with each Councilmember voting AYE, the motion carried.

Mayor Bert Miller moved to appoint Scott Beddingfield, Erin Wilhite, Roger Lawrence and Mac Vaughn to the Airport Advisory Board, seconded by Mayor Pro-Tem Grant Holt and with each Councilmember voting AYE, the motion carried.

Mayor Pro-Tem Grant Holt moved to appoint Banikin Leggett, Brittany Bay, Clarence Lewis, Brenda Mays, Elizabeth Corpus and Phyllis Robinson to the Keep Navasota Beautiful Commission, seconded by Councilmember Geoff Horn and with and with each Councilmember voting AYE, the motion carried.

Mayor Pro-Tem Grant Holt moved to appoint Louis Morgan to the Navasota Housing Authority, seconded by Councilmember Geoff Horn and with each Councilmember voting AYE, the motion carried. Mayor Pro-Tem Grant Holt moved to appoint Brent Cahill, Shannon Coetz and Martha Green to the Library Advisory Board, seconded by Councilmember Bernie Gessner and with each Councilmember voting AYE, the motion carried.

The City Council did not appoint anyone to the Parks and Recreation Board at this time.

- 14. Councilmember Bernie Gessner moved to approve the Assessment/Collection contract for the 2020 Tax Year with the Grimes County Appraisal District, seconded by Councilmember Josh Fultz and with each Councilmember voting AYE, the motion carried.
- 15. Councilmember Geoff Horn made a motion to approve a lease agreement with Larry and Mildred Wood for grazing and baling purposes at the closed landfill site for \$30.00 per acre annually, seconded by Councilmember Josh Fultz and with each Councilmember voting AYE, the motion carried.
- 16. Councilmember Bernie Gessner moved to approve the minutes and expenditures for the month of September 2019, seconded by Councilmember Josh Fultz and with each Councilmember voting AYE, the motion carried.
- 17.A workshop was not held on the proposed budget for Fiscal Year 2019-2020.
- 18. Mayor Bert Miller adjourned the meeting at 7:32 p.m.

BERT MILLER, MAYOR

ATTEST:

SUSIE M. HOMEYER, CITY SECRETARY

MINUTES REGULAR MEETING OCTOBER 28, 2019

The City Council of the City of Navasota, Grimes County, Texas met at the City Council Chambers, Room No. 161, located at 200 E. McAlpine Street at 6:00 p.m., Navasota, Texas on the above date with the following being present:

Bernie Gessner, Councilmember, Place # 1 Geoff Horn, Councilmember, Place # 2 Josh M. Fultz, Councilmember, Place # 3 Bert Miller, Mayor, Place # 4 Grant E. Holt, Mayor Pro-Tem, Place # 5

Thus constituting a quorum.

STAFF PRESENT: Brad Stafford, City Manager; Susie M. Homeyer, City Secretary; Lance Hall, Finance Director; Lupe Diosdado, Community Development Director; Hung Mai, IT Specialist; Jonathan Soresbee, Community Development Specialist; Kathrine Thogersen, Administrative Assistant/Deputy City Secretary; Jose Coronilla, Director of Streets and Sanitation, Michael Mize, Lieutenant; Earline Hicks, Animal Control Officer; John Hicks, Part-time Firefighter; Rochelle Jessie, Municipal Court Clerk and Pat Gruner, Municipal Judge.

VISITORS: Connie Clements, Johnny McNally, B. J. Gruner, Deborah Richardson, Andrea Perrard, Arlo Roberson; Samuel Tejeda, Mattie Sweeney, Jesus Coronilla, Maria Solis, Jac Lee, Aaron Mendez, Monica Lee, Lucy Coronilla, Sanjuarita Hernandez, Brandi Tejeda, Roselia Mendez and Cassandra Estes.

THE ITEMS ON THE AGENDA WERE TAKEN UP IN DUE ORDER AS FOLLOWS:

- 1. Mayor Bert Miller called the meeting to order at 6:00 p.m.
- 2. Invocation was given by Arlo Roberson. The City Council, staff members and visitors then recited the Pledge of Allegiance to the American Flag and the Texas Flag which was led by the Cub Scouts, Pack 361.
- 3. Remarks of visitors: None.

- 4. Staff report:
 - (a) Economic Development Specialist Jonathan Sosebee gave an update on the TEDC Conference;
 - (b) City Secretary Susie Homeyer gave an update on the cemetery;
 - (c) Lieutenant Michael Mize gave an update on Treats on the Streets;
 - (d) Mayor Bert Miller proclaimed November 4 8, 2019 as "Municipal Court Week" and October 28, 2019 as "Tom Martin Hughes Day";
 - (e) Councilmember Bernie Gessner gave an update on the latest Planning and Zoning meeting.
 - (f) Councilmembers and staff informed the audience about upcoming events.
- 5. A public hearing was held on the proposed Navasota Economic Development Corporation budget for FY 2019-2020 and a proposed Economic Development Corporation, 4B Project; a Business Improvement Grant Program in the amount of \$50,000.00. Mayor Bert Mille opened the public hearing at 6:20 p.m. With no comments from the public, Mayor Bert Miller closed the public hearing at 6:26 p.m.
- Mayor Pro-Tem Grant Holt moved to approve the first reading of Resolution No. 661-19, approving the Navasota Economic Development Corporation budget for FY 2019-2020, seconded by Councilmember Geoff Horn and with each Councilmember voting AYE, the motion carried.
- Mayor Pro-Tem Grant Holt moved to approve the first reading of Resolution No. 662-19, approving a proposed Economic Development Corporation, 4B Project; a Business Improvement Grant Program in the amount of \$ 50,000.00, seconded by Councilmember Geoff Horn and with each Councilmember voting AYE, the motion carried.
- 8. Councilmember Josh Fultz made a motion to sanction the Reds, Wheats and Blues Festival sponsored by the Navasota Grimes County Chamber of Commerce on November 9, 2019, seconded by Councilmember Bernie Gessner and with each Councilmember voting AYE, the motion carried.

- Councilmember Geoff Horn moved to approve the addendum to the Pecan Lakes Estates 380 Development agreement to cover the costs of installation of two street lights, seconded by Councilmember Bernie Gessner and with each Councilmember voting AYE, the motion carried.
- 10. There was not any action taken on the first reading of Ordinance No. 907-19, amending Chapter 2 Animal Control.
- 11. Councilmember Bernie Gessner moved to approve the first reading of Ordinance No. 909-19, approving the 2019 appraisal roll with tax amounts to constitute the 2019 tax roll for the Brazos County portion for the City of Navasota, seconded by Councilmember Josh Fultz and with each Councilmember voting AYE, the motion carried.
- 12. Councilmember Bernie Gessner moved to approve the first reading of Ordinance No. 908-19, approving the 2019 appraisal roll with tax amounts to constitute the 2018 tax roll for the Grimes County portion for the City of Navasota, seconded by Councilmember Josh Fultz and with each Councilmember voting AYE, the motion carried.
- 13. Mayor Pro-Tem Grant Holt moved to approve the second reading of Ordinance No. 906-19, changing the current zoning from A/O: Agriculture/open space district to B-1: General Business District for the properties legally described as A0046 J Moore, Tract 16-3, Acres 59.16 and A0046 J Moore, Tract 30-9, Acres 45.35, changing the current zoning from A/O: Agriculture/open space district to M-1: Light Industrial District for the properties legally described as A0046 J Moore, Tract 1, Acres 75.96, A0046 J Moore, Tract 55, Acres 3.30 and A0046 J Moore, Tract 13-6, Acres 77.04, located in Navasota, Grimes County, Texas, seconded by Councilmember Geoff Horn and with each Councilmember voting AYE, the motion carried.
- 14. Councilmember Geoff Horn moved to approve Resolution No. 663-19, casting the ballot for the Grimes County Appraisal District Board of Directors Election for 2020-2021 with all 210 votes for Kathleen Terrell, seconded by Councilmember Josh Fultz and with each Councilmember voting AYE, the motion carried.

- 15. Councilmember Bernie Gessner moved to appoint Diana Westmoreland to the Navasota Housing Authority, seconded by Councilmember Geoff Horn and with each Councilmember voting AYE, the motion carried.
- 16. Mayor Bert Miller adjourned the meeting at 7:20 p.m.

BERT MILLER, MAYOR

ATTEST:

SUSIE M. HOMEYER, CITY SECRETARY

MONTHLY BUDGET SUMMARY AS OF OCT 2019

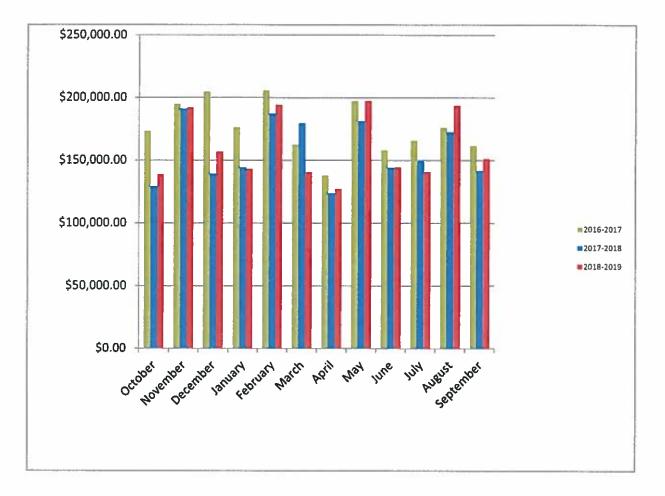
FUND	F	REV BUDGET		YTD REV	% BUD	E	EXP BUDGET			YTD EXP		% BUD	E	BALANCE
General	\$	11,391,193.00	\$	522,992.19	5%	\$	11,391,193.00		\$	476,571.38		4%	\$	46,420.81
Water	\$	1,853,000.00	\$	177,713.79	10%	\$	1,853,000.00	#	\$	98,314.97		5%	\$	79,398.82
Utility Cap IMP	\$	140,000.00	\$	13,659.04	10%	\$	140,000.00		\$	-			\$	13,659.04
Gas	\$	3,297,000.00	\$	270,853.69	8%	\$	3,297,000.00		\$	104,969.67		3%	\$1	65,884.02
Sewer	\$	1,732,500.00	\$	138,064.82	8%	\$	1,732,500,00		\$	250,036.28		14%	(\$ 1	111,971.46)
cemetery perm	\$	3,000.00	\$	3,475.66	0%	\$	3,000.00		\$	-		0%	9	3,475.66
cemetery oper	\$	65,000.00	\$	5,145.07	8%	\$	65,000.00		\$	-		0%		5,145.07
Grant Fund	\$	3,413,500.00	\$	-	0%	\$	3,413,500.00		\$	15,773.58		0%		15,773.58)
Hotel Occupancy	\$	141,000.00	\$	12,278.32	9%	\$	141,000.00		\$	-		0%		12,278.32
Bond Fund	\$	961,792.00	\$	49,164.21	5%	\$	961,792.00		\$		0	0%		49,164.21
GRAND TOTAL														
	<u>\$</u>	<u>19,444,485.00</u>	<u>\$</u>	<u>1,179,687.75</u>	<u>6%</u>	<u>\$</u>	<u>19,444,485.00</u>		<u>\$</u>	929,892.30		<u>5%</u>	<u>\$1</u>	84,877.26
Capital Projects	\$	1,600,000.00	\$	118.09	0%	\$	1,600,000.00		\$	51,756.10		3%	(\$	51,638.01)
EDC	\$	682,000.00	\$	12,008.67	2%	\$	682,000.00		\$	1,000.00		0%	\$	11,008.67
Foundation	\$	-	\$	104.15	#DIV/0!	\$	-		\$	-		#DIV/0!		\$104.15

CITY SALES TAX COLLECTED 2002

		CITY SALES TAX	X COLLECTED		
		2002		2003	% CHANGE
		•			
	October	\$60,231.50		\$82,508.01	36.98%
	November	\$97,195.18		\$83,976.74	-13.60%
	December	\$59,257.49		\$72,545.84	22.42%
2003	January	\$58,119.26	2004	\$60,641.33	4.34%
	February	\$99,868.40		\$140,830.97	41.02%
	March	\$56,920.19		\$59,110.36	3.85%
	April	\$52,715.38		\$59,601.16	13.06%
	May	\$97,134.29		\$93,187.99	-4.06%
	June	\$67,470.38			
				\$72,126.33	6.90%
00101.00	July	\$87,004.41		\$73,770.06	-15.21%
36181.86	August	\$89,898.56		\$100,175.34	11.43%
One Payment	September	\$69,332.88		\$70,583.01	1.80%
	Total	\$895,147.92	Total	\$969,057.14	8.26%
		2004		2005	
	October	\$62,219.34		\$74,388.30	19.56%
	November	\$107,090.07		\$118,096.69	10.28%
	December	\$62,346.50		\$70,455.29	13.01%
2005	January	\$61,823.41	2006	\$73,136.08	18.30%
2000	February	\$110,849.83	2000	\$125,360.31	13.09%
	March	\$63,315.64			
				\$82,316.78	30.01%
	April	\$66,239.58		\$71,268.19	7.59%
	May	\$77,950.86		\$122,426.67	57.06%
	June	\$69,309.09		\$88,372.86	27.51%
	July	\$78,455.80	one payment	\$91,623.29	16.78%
	August	\$142,517.72	from audit	\$134,247.76	-5.80%
	September	\$75,008.38		\$120,642.76	60.84%
	Total	\$977,126.22	Total	\$1,172,334.98	19.98%
	2006	6-2007		7-2008	
	October	\$92,207.92	October	\$105,594.65	14.52%
	November	\$128,463.35	November	\$138,221.46	7.60%
68846.03	December	\$148,107.22	December	\$95,352.67	-35.62%
One Payment	January	\$98,001.54	January	\$103,674.95	5.79%
2007	February	\$129,940.36			
2007	March		February	\$153,108.96	17.83%
		\$67,673.23	March	\$90,958.40	34.41%
	April	\$85,046.47	April	\$88,298.98	3.82%
	May	\$127,322.62	May	\$122,617.04	-3.70%
	June	\$80,430.75	June	\$108,382.73	34.75%
	July	\$95,997.18	July	\$94,376.76	-1.69%
	August	\$129,739.03	August	\$132,500.76	2.13%
	September	\$104,131.58	September	\$112,421.04	7.96%
	Total	\$1,287,061.25	Total	\$1,345,508.40	4.54%
			budget	1,300,000	
	2008	3-2009	200	9-2010	
	October	\$101,055.81	October	\$81,819.63	-19.04%
	November	\$145,460.03	November	\$128,437.38	-11.70%
	December	\$127,177.65	December	\$103,713.32	-18.45%
2009	January	\$116,221.98	January		
2003				\$81,299.87	-30.05%
	February	\$143,942.75	February	\$136,370.69	-5.26%
	March	\$81,334.57	March	\$88,208.48	8.45%
	April	\$85,150.06	April	\$313,498.55	268.17%
	May	\$138,856.23	May	\$157,571.50	13.48%
	June	\$91,690.63	June	\$104,952.13	14.46%
	July	\$94,574.59	July	\$105,197.55	11.23%
	August	\$123,167.44	August	\$145,374.50	18.03%
	September	\$88,483.18	September	\$102,198.27	15.50%
	Total	\$1,337,114.92	Total	\$1,548,641.87	
	budget	1,300,000	budget	1,300,000	
40 700/		0-2011		1-2012	
18.76%	October	\$97,167.16	October	\$105,514.91	8.59%
13.28%	November	\$145,493.01	November	\$146,477.37	0.68%
-6.11%	December	\$97,371.99	December	\$100,235.24	2.94%
12.70%	January	\$91,626.93	January	\$101,415.55	10.68%

3.86%	February	\$141,628.41	February	\$152,313.48	7.54%
15.23%	March	\$101,638.25	March	\$95,131.04	-6.40%
-69.16%	April	\$ 9 6,694.83	April	\$106,108.07	9.73%
-10.24%	May	\$141,433.87	May	\$241,177.31	70.52%
2.39%	June	\$107,461.48	June	\$133,094.13	23.85%
-8.60%	July	\$96,147.48	July	\$111,212.87	15.67%
-4.64%	August	\$138,636.18	August	\$162,712.81	17.37%
10.54%	September	\$112,973.62	September	\$164,459.01	45.57%
	Total	\$1,368,273.21	Total	\$1,619,851.79	
	budget	1,300,000	budget	1,300,000	
		2-2013		2013-201	4
23.92%	October	\$130,751.29	October	\$127,920.59	-2.16%
22.88%	November	\$179,985.94	November	\$167,496.65	-6.94%
39.77%	December	\$140,097.88	December	\$129,835.47	-7.33%
27.66%	January	\$129,465.53	January	\$117,689.31	-9.10%
16.61%	February	\$177,618.45	February	\$171,138.60	-3.65%
33.66%	March	\$127,152.24	March	\$126,258.28	-0.70%
31.37%	April	\$139,389.00	April	\$104,970.63	-24.69%
-32.02%	Мау	\$163,961.37	May	\$178,453.62	8.84%
1.96%	June	\$135,701.15	June	\$152,395.93	12.30%
26.60%	July	\$140,797.57	July	\$159,074.01	12.98%
-0.11%	August	\$162,531.65	August	\$160,598.36	-1.19%
-11.46%	September	\$145,605.80	September	\$155,320.68	6.67%
	Total	\$1,773,057.87	Total	\$1,751,152.13	
	budget	1,350,000	budget	1,500,000	
		4-2015		2015-201	6
3.15%	October	\$131,953.61	October	\$156,106.14	18.30%
12.63%	November	\$188,656.68	November	\$203,455.39	7.84%
10.89%	December	\$143,977.92	December	\$153,783.75	6.81%
2.24%	January	\$120,321.92	January	\$130,009.23	8.05%
7.26%	February	\$183,568.36	February	\$196,285.32	6.93%
8.21%	March	\$136,620.95	March	\$154,934.85	13.40%
18.83%	April	\$124,731.89	April	\$170,423.77	36.63%
3.11%	May	\$184,007.42	May	\$237,620.06	29.14%
-4.74%	June	\$145,179.41	June	\$158,927.20	9.47%
-16.07%	July	\$133,505.66	July	\$149,324.96	11.85%
15.62%	August	\$185,682.43	August	\$218,551.90	17.70%
-2.01%	September	\$152,192.98	September	\$164,250.46	7.92%
	Total	\$1,830,399.23	Total	\$2,093,673.03	
	budget	1,600,000	budget	1,600,000	
		6-2017		2017-201	8
11.09%	October	\$173,421.01	October	\$129,374.18	-25.40%
-4.26%	November	\$194,791.82	November	\$191,101.63	-1.89%
33.19%	December	\$204,822.55	December	\$139,341.25	-31.97%
35.56%	January	\$176,245.32	January	\$144,286.24	-18.13%
4.84%	February	\$205,787.56	February	\$187,205.31	-9.03%
4.90%	March	\$162,528.61	March	\$179,621.37	10.52%
-19.05%	April	\$137,955.37	April	\$123,904.17	-10.19%
-16.99%	Мау	\$197,240.92	May	\$181,202.21	-8.13%
-0.49%	June	\$158,154.36	June	\$144,274.81	-8.78%
11.08%	July	\$165,869.57	July	\$149,328.40	-9.97%
-19.39%	August	\$176,183.78	August	\$172,531.85	-2.07%
-1.53%	September	\$161,733.55	September	\$141,758.88	-12.35%
	Total	\$2,114,734.42	Total	\$1,883,930.30	
	budget	1,900,000	budget	2,000,000	
			2		

	201	8-2019		2019-202	20
7.23%	October	\$138,722.41	October	\$142,932.21	3.03%
0.50%	November	\$192,052.55	November		-100.00%
12.57%	December	\$156,856.11	December		-100.00%
-0.81%	January	\$143,121.61	January		-100.00%
3.80%	February	\$194,322.95	February		-100.00%
-21.81%	March	\$140,452.34	March		-100.00%
2.76%	April	\$127,322.36	April		-100.00%
8.92%	Мау	\$197,359.24	May		-100.00%
0.21%	June	\$144,577.89	June		-100.00%
-5.58%	July	\$140,994.11	July		-100.00%
12.28%	August	\$193,717.25	August		-100.00%
6.67%	September	\$151,217.75	September		-100.00%
	Total	\$1,920,716.57	Total	\$142,932.21	
	budget	1,900,000	budget	2,000,000	





ATMOS PIPELINE - TEXAS INVOICE

BILL TO:	CHECK REMITTANCE TO:	ELECTRONIC REMITTANCE TO:	Page:	Page 1 of 1
CITY OF NAVASOTA	ATMOS PIPELINE- TEXAS	ATMOS PIPELINE- TEXAS	Invoice No:	APT- 0012169
NAVASOTA CITY HALL	P. O. BOX 841425 DALLAS, TX 75284-1425	Bank of America ABA# for ACH: 111000012	Invoice Date: Customer No:	16-Oct-19 70670
ATTN: MR LANCE HALL, FINANCE DIRECTOR P O BOX 910 NAVASOTA. TX 77868		ABA# for Wire: 026009593	Contract No: Payment Terms:	06624-00
NAVASOTA, 12 77808		Account #: 3756617812	Due Date:	Net 10 26-Oct-19
	,	Ref: APT- 0012169	Total Amount Due:	\$31,097.70

For Billing questions, please call: Rick Herbelin @ (254) 662-7470

#	PROD DATE	RECEIPT POINT	RECEIFT POINDMAME	DELIVERY POINT	DEDIVERY POINT NAME	DESCRIPTION	MCF /	MMBTU / COUNT	RATE	NET AMOUNT
1	Sep-19					Monthly Customer Char	ge	2,450	12.10349	\$29,653.55
2	Sep-19					Texas Utility Tax				\$148.26
3	Sep - 19					MAOP Review Surcharge	2,450	2,450	0.03958	\$96.97
4	Sep - 19					Texas Utility Tax				\$0.48
				SUBTO	ΓAL					\$29,899.26
5	Sep-19	00451200	CENTERPOINT ENERGY SVS POOL	8000003044	NAVASOTA CITY GATE LINE	E 1 Usage Charge	42,252	42.818	0 02785	\$1,192.48
6	Sep-19	00451200	CENTERPOINT ENERGY SVS POOL	8000003044	NAVASOTA CITY GATE LINE	E 1 Texas Utility Tax				\$5.96
				SUBTO	TAL FOR STATION	8000003044	42,252	42,818		\$1,198.44
				SUBTO.	FAL FOR PROD DATE	Sep- 19				\$31,097.70

Total Due	\$31,097.70

1111 Lou 10th Floo Houston, Contact: Email: CESCusto Phone: Account Contact: Email:	oint Energy Services, Inc. uisiana Street or TX 77002 er Service: CES Customer Service omerService@centerpointenergy.com (800) 886-8236	Email: ihail@r Contact: Jeff Gr	l list: e Director avasotabc.gov		Remit To: CenterPoint Energy Services, Inc. Payment by Wire Transfer to: JP Morgan Chase Bank Houston, Texas ABA #: 021000021 Acct #: 00103275666 Payment by ACH to: JP Morgan Chase Bank Houston, Texas ABA #: 111000614 Acct #: 00103275666 Mail all other remittances to: P. O. Box 733609 Dallas, TX 75373-3609			Sales Invoice Invoice #: Invoice Date: Due Date: Account #: Svc. Addr: Cust. Ref.: PO #: Buyer:	CenterPoint . Energy ⁵⁸⁵⁵⁵⁰ ^{10/16/19} ^{10/28/19} \$23,759.80 NAVASOTA TX
Deal		Buy	•		Delivery	Start/E			
Num	Description	Sell	Pipeline	Location	Period	Date	s (\$/MMBt	u) (MMBtu)	Amount (\$)
Gas Sales 4170129 4170129	Natural Gas Sales Undertake	Sell Sell	арт Арт	Navasota Navasota	Sep-19 Sep-19 Total fo		2.251(1.402) tal for Gas Sales Delivery Period	7 (7,751)	\$26,879.19 \$(10,872.32) \$16,006.87 \$16,006.87
Delivery I	ERIOD ADJUSTMENTS Period: AUG-19 nvoice #580562								
4170129	Natural Gas Sales	Sell	APT	Navasota	Aug-19	1 31	2.1410	0 17,854	\$38,225.41 Rebill
4170129	Natural Gas Sales	Sell	APT	Navasota	Aug-19	1 31	2.1410	0 (12,012)	\$(25,717.69) Reverse
4170129	Overtake	Self	APT	Navasota	Aug-19	1 31	0,8081	1 8,002	\$6,466.53 Rebill
4170129	Undertake	Sell	APT	Navasota	Aug-19	1 31	1,1057	7 (756)	\$(835.94) Rebill
4170129	Overtake	Sell	АРТ	Navasota	Aug-19	1 31	0.8024	4 (13,310)	\$(10,679.53) Reverse
4170129	Undertake	Sell	APT	Navasota	Aug-19	1 31	1.3250	0222	\$294.15 Reverse
						Тс	tal for Gas Sales	0	\$7,752.93
						Total for I	nvoice #580562	: 0	\$7,752.93
					Tota	I for Aug-1	Delivery Period	:	\$7,752.93
					Total for I	Prior Perio	d Adjustments	:	\$7,752.93
						TOTAL A	MOUNT DUE	:	\$23,759.80

Municipal Gas Acquisition and Supply Corporation Three Riverway | Sulte 1900 | Houston,TX 77056 | 713-888-0133



October 14, 2019 City of Navasota, TX Ms. Rita Pullin, Utility Billing Manager 200 East McAfpine Navasota, TX 77868 ACTUAL Invoice ACT0010528 Reference : Joint Gas Purchase Contract

RE: Gas Deliveries for September 2019

<u>Current</u> Month	Vol / MMBTU	<u>\$/MMBTU</u>	Gross Amount	<u>Discount</u>	<u>Net Amount Due</u>
Requirement Sales	39,059	\$2.251	\$87,921.81	\$11,717.70	\$76,204,11

Informational Note: Your total discounts to-date are: \$1,887,637.42

<u>Wiring</u> Instructions		For Payments t	by ACH
Bank;	THE BANK OF NEW YORK MELLON	THE BANK OF I	NEW YORK MELLON
ABA Number:	021 000 018	ACH Account	
Account Name	MuniGas Rev Account	ABA# 021 000 0	18
Account Number:	2243858400	890 0487 445	
Due Date	10/20/2019	Reference:	MuniGas - City of Navasota, TX
Amount:	\$76,204.11		Attn: Jully Jiang (713) 483-7062
Reference:	MuniGas - City of Navasota, TX		
	Attn: Jully Jiang (713) 483-7062		

Municipal Gas Acquisition and Supply Corporation Gas Allocation for September 2019 City of Navasota

Actual 10/14/2019		* • • • • • • • • •	
September 2019 Allocations	<u>MMBty</u>	<u>Ş/MMBtu</u>	Value
September Nominations August Adjustment (See below)	39,059 <u>Q</u>	\$2.25100 #DIV/01	\$87,921.81 \$0.00
September Nominations Adjusted	39,059	\$2,25100	<u>\$87.921.81</u>
September Volume Allocation	39.059	<u>\$2.25100</u>	<u>\$87.921.81</u>
% of Nominations	100.0%		
August 2019 Adjustments	MMBtu	\$/MMBtu	Value
August Estimate Per Invoice 201909018 August Actual Volume/Value per CenterPoint *	26.621 <u>26.621</u>	\$2.14100 \$2.14100	\$56,995.56 \$56,995.56
Excess Allocation for August	0		\$0,00

* Total actual volumes delivered by supplier (CenterPoint) =26,621 MMBtus with value of \$56,995.56, Actuals per CenterPoint Energy Services, Inc. statement

Note: MuniGas and CenterPoint Energy Services, Inc., will review cumulative imbalance with September 2019 allocations. Note: Effective September 2019, CenterPoint Energy Services, Inc. Marketing LLC became the supplier.

FUND	PREVIOUS TOTAL	PRINCIPAL	INTEREST	CHG MV	10/31/2019 TOTAL
		UNRESTRICTED F	UNDS		
GENERAL FUND	\$2,215,841,69		\$10.325.50	10.121.16	\$2,236,288.34
100-0-200.06	<i>4<i>L</i>,<i>L</i> 10,041,00</i>		410,520,00	10.121.10	42,200,200.04
WATER O&M	\$442,886.20		\$1,794.28	1,758,77	\$446,439,25
200-0-200.06	+ 112,000120		+	1,,,,,,,,,,,,,,,,,,,,,,,,,,,,,,,,,,,,,,	
GAS-O&M	\$454,483.26		\$1,850,08	1,813,47	\$458,146.81
300-0-200.06	+				4 100,1 10.01
SEWEROAM	\$187.028.72		\$563,13	551.98	\$188,143.83
400-0-200.06	+		+		<u> </u>
0	\$0.00				\$0.00
0				1 1	+0.00
o	\$0.00			1 1	\$0.00
				1 1	40.00
0	\$0.00			<u> </u>	\$0.00
0	+0.00				+0.00
1	TOTAL UNRESTRICTED			\$3,300,239.8	38
		RESTRICTED FU	NDS		
ECKER/BEST MUSEUN	\$15,291,08		\$73.58	72.12	\$15,436.78
100-0-200.07	+ + + + + + + + + + + + + + + + + + + +		+	/ 4.112	4.0,000.0
OLUNTARY FIRE FUND	\$41,462.61		\$169,54	166.18	\$41,798.33
100-0-200.09	++++++02.101		\$100 0	10010	
LIBRARY MADELEY	\$15,126.24		\$72.79	71.34	\$15,270.37
100-0-200.10	\$10 , 120.24		472,75	71.04	410,270.07
OLUNTARY PARK FUNI	\$58,331.01		\$236.75	232.06	\$58,799.83
100-0-200.12	400,001.01		\$250.75	252.00	400,799.00
NIMAL SHELTER DON	\$18,221.65		\$54,29	53.21	\$18,329,14
100-0-200.18	\$10,221.00		#J#.23	55.21	\$10,325.14
WATER-DEPOSIT	\$36,279.24		\$174.57	171.12	foc co4 00
200-0-200.00	\$30,279,24		\$174.57	1/1.12	\$36,624.92
GAS-DEPOSITS	\$52,259.29		\$251.46	246.49	\$52,757.24
300-0-200.00			\$201,40	240,49	\$02,707.24
FHA	<u> </u>		¢0.00	0.00	
300-0-200.04	\$0.00		\$0.00	0.00	\$0.00
SEWERIMP	£252.744.00		#1.220.0D		#0EC 161.00
400-0-200.02	\$253,744.09		\$1,220,98	1,196.82	\$256,161.90
TREET&DRAINAGE FEE			<u> </u>		+ + + + + + = = = = = = = = = = = = = =
100-0-200.11	\$430,372.18		\$1.79	1:76	\$430,375.73
				4 700 40	* ~~~~~~~~~~~~~~~~~~~~~~~~~~~~~~~~~~~~
5200-201.00	\$364,764.43		\$1,755,20	1.720.46	\$368,240.09
CEMETERY ST FUND			¢507.0.4	E70.00	A
525-0-20105	\$122,184.62	<u></u>	\$587.94	576,30	\$123,348.86
EM JESSIE MAE BOND	#10.077.11		#04.00		A
5250-201.06	\$18,977.11		\$91.32	89.51	\$19,157.93
GRACE PARK	#05 100 0C		<i>.</i>		
100-0-200.19	\$25,190.08		\$121,21	118,81	\$25,430.10
UTILITY CIP					****
210-0-200.06	\$278,009.36		\$635,21	622.64	\$277,996.79
	40.00			<u> </u>	44.45
0 0	\$0.00			₽	\$0.00
-	45.55			ļ	* - **
0	\$0.00		\$0.00	<u> </u>	\$0.00
0					
	TOTAL RESTRICTED			\$1,730,212.9	99
TOTAL	\$5,030,452.86	\$0.00	\$19,979.60	\$19,584.20	\$5,068,746.24
MM-INTEREST	\$291.30	POOLS IN	EREST	\$1,163.09	
INTEREST	\$18,525.21				
	· · · · ·				

TOTAL MONEY TOTAL PO		MARKET VALUE <i>\$1,741,280.15 \$682,568.41</i>		BOOK VALUE
TOTAL C TOTAL MBS		\$2,305,000.00 \$258,917.15 \$2,563,917.15		\$2,305,000.00 \$256,723.77
"OTAL INVESTMENT PORTA TOTAL INVESTMENT PO			\$4,089,705.5 \$0.00 \$4,089,705.5	
TOTAL INVESTMENT PORT	TFOLIO BOOK VALUE		\$4,087,316.2	6
YTD INTEI CHANGE IN MAR			\$18,816.51 \$19,584.20	
WEIGHTED AVERAC	SE MATURITY		2749548	
WEIGHTED AVER	AGE YIELD		<i>0.00%</i> O	
TOTAL MONEY TOTAL PO		RKET VALUE <i>\$1,701,093.65 \$681,405.32</i>		CHANGE IN MARKET VALUE 40,186.50 1,163.09
TOTAL CDS TOTAL MBS-FIXED		\$2,305,000.00 \$280,682.54		0.00 (21,765.39)
		MONEY MARKET		
		CITY MONEY MARKET ACCOUI	VT	
BBVA PUBLIC FUNDS IN 2535818		BEGII TRADES	V/ NNING BAL /DEDUCTIONS TEREST	\$1,701,093,65 \$18,816,51
WAM WAY	1,701.094	PRINCIP	AL/ADDITIONS DING BAL	\$13,810,51 \$21,369,99 \$1,741,280,15
		INVESTMENT POOLS		
		TEXPOOL ACCOUNT		
CITY OF NAVASOT 449/79076		T. T	NNING BAL RADES TEREST	\$130,794.61
WAM	130,795	PR	INCIPAL DING BAL	\$212.37 \$131,006.98
TEXSTAR AC CITY OF NAVASO 930102	TA AP FUND	T	NNING BAL RADES TEREST	\$130,616,68 \$205,35
WAM	130,617		INCIPAL DING BAL	\$130,822.03
TEVACOLACO				
TEXAS CLASS /			NNING BAL RADES	\$419,994.03
		60 IN	TEREST	\$745.37
		ENI	DING BAL	\$420,739.40

			CDS		
	CUSIP254673EV4 AP5342799 DFS 1.95% DISCOVER	PURCHASE DATE MATURITY DAYS TO MATURITY WAM PRINCIPAL	10/16/17 10/19/20 253	PURCHASE PRICE BOOK VALUE MARKET VALUE DIFFERENCE INTEREST	\$245,000.00 \$245,000.00 \$245,000.00 \$0.00 2395.29
(/AY	CUSIPO2OO6L6DO GMATBK 1.95%	PURCHASE DATE MATURITY DAYS TO MATURITY WAM PRINCIPAL	10/16/17 10/19/20 253	PURCHASE PRICE BOOK VALUE MARKET VALUE DIFFERENCE INTEREST	\$245,000.00 \$245,000.00 \$245,000.00 \$0.00 2395.29
(/AY	CUSIP05580AKR4 BMW 1.95%	PURCHASE DATE MATURITY DAYS TO MATURITY WAM PRINCIPAL	10/16/17 10/20/20 254	PURCHASE PRICE BOOK VALUE MARKET VALUE DIFFERENCE INTEREST	\$245,000.00 \$245,000.00 \$245,000.00 \$0.00 \$0.00 2395,29
C /AY	CUSIP74267GVW4 HTM 1.65%	PURCHASE DATE MATURITY DAYS TO MATURITY WAM PRINCIPAL	06/01/17 05/05/20 134	PURCHASE PRICE BOOK VALUE MARKET VALUE DIFFERENCE INTEREST	\$100,000.00 \$100,000.00 \$100,000.00 \$0,00 \$0.00
	CUSIP61747MU58 AORGAN STANLEY 2.65%	PURCHASE DATE MATURITY DAYS TO MATURITY WAM PRINCIPAL	04/11/18 04/20/20 123	PURCHASE PRICE BOOK VALUE MARKET VALUE DIFFERENCE INTEREST	\$245,000.00 \$245,000.00 \$245,000.00 \$0.00 3255.14
	CUSIP38148PE78 GOLDMAN SACHS 2.60%	PURCHASE DATE MATURITY DAYS TO MATURITY WAM PRINCIPAL	04/11/18 04/20/20 123	PURCHASE PRICE BOOK VALUE MARKET VALUE DIFFERENCE INTEREST	\$245,000.00 \$245,000.00 \$245,000.00 \$0.00 3193.73
/AY	CUSIP91435LAJ6 UNIV OF IOWA 2.90%	PURCHASE DATE MATURITY DAYS TO MATURITY WAM PRINCIPAL	05/30/18 04/20/20 123	PURCHASE PRICE BOOK VALUE MARKET VALUE DIFFERENCE INTEREST	\$245,000.00 \$245,000.00 \$245,000.00 \$0.00 583.97
/AY	CUSIPO6051VB70 BANK OF AMERICA 2.75%	PURCHASE DATE MATURITY DAYS TO MATURITY WAM PRINCIPAL	08/10/18 04/20/20 123	PURCHASE PRICE BOOK VALUE MARKET VALUE DIFFERENCE INTEREST	\$245,000.00 \$245,000.00 \$245,000.00 \$0.00
	CUSIP90352RAN5 S ALLIANCE FED CR 1.95%	PURCHASE DATE MATURITY DAYS TO MATURITY WAM PRINCIPAL	09/12/19 04/20/20 123	PURCHASE PRICE BOOK VALUE MARKET VALUE DIFFERENCE INTEREST	\$245,000.00 \$245,000.00 \$215,000.00 \$0.00 _392.67
	CUSIP61760AYP8 DRGAN STANLEY PVT 2.60%	PURCHASE DATE MATURITY DAYS TO MATURITY WAM PRINCIPAL	04/05/19 04/20/20 123	PURCHASE PRICE BOOK VALUE MARKET VALUE DIFFERENCE INTEREST	\$245,000,00 \$245,000,00 \$245,000,00 \$0,00 \$0,00 3193,73

MBS-FIXED RATE								
/AY	CUSIP31417YR41 FNMA0506 4.50%	PURCHASE DATE MATURITY DAYS TO MATURITY WAM PRINCIPAL	01/25/18 04/20/20 123 8611.02	PURCHASE PRICE BOOK VALUE MARKET VALUE DIFFERENCE INTEREST	\$389,273,47 \$61,714,51 \$63,271,95 \$1,557,44 262,65			
C	USIP31282CMD6 FHM30356 4.50%	PURCHASE DATE MATURITY DAYS TO MATURITY WAM	07/14/16 04/20/20 123	PURCHASE PRICE BOOK VALUE MARKET VALUE DIFFERENCE	\$30,967.31 \$5,921.58 \$5,921.58 (\$0.60)			
		PRINCIPAL	352.13	INTEREST	19.01			
Ċ	USIP31282CMD6 FHM30356 4.50%	PURCHASE DATE MATURITY DAYS TO MATURITY WAM PRINCIPAL	08/31/16 04/20/20 123 438.2	PURCHASE PRICE BOOK VALUE MARKET VALUE DIFFERENCE INTEREST	\$36,180.93 \$4,762.98 <mark>\$4,767.93</mark> (\$5.05) 23,66			
	CUSIP3148ANE4				·····			
ΆY	FNMA1288 2.81%	PURCHASE DATE MATURITY DAYS TO MATURITY WAM PRINCIPAL	12/06/17 04/20/20 123 6674.02	PURCHASE PRICE BOOK VALUE MARKET VALUE DIFFERENCE INTEREST	\$310,569,80 \$134,739,67 <mark>\$1,745,132,24</mark> (\$307,33) 236,41			
_				···				
AY	CUSIP3128MBJK4 FHG12766 4.50%	PURCHASE DATE MATURITY DAYS TO MATURITY WAM PRINCIPAL	01/23/17 04/20/20 123 1122.53	PURCHASE PRICE BOOK VALUE MARKET VALUE DIFFERENCE INTEREST	\$79,912.23 \$7,018.47 <mark>\$7,173,34</mark> \$154.87 33.64			
	CUSIP314120D09	PURCHASE DATE	02/16/17	PURCHASE PRICE	\$14,791,96			
AY	FN931711 4.00%	MATURITY DAYS TO MATURITY WAM PRINCIPAL	04/20/20 123	BOOK VALUE MARKET VALUE DIFFERENCE INTEREST	\$0.00			
	CUSIP31418RTK7	PURCHASE DATE	01/23/17	PURCHASE PRICE	\$58,018.53			
٩Y	FNAD4153 4.00%	MATURITY DAYS TO MATURITY WAM PRINCIPAL	04/20/20 123 685.19	BOOK VALUE MARKET VALUE DIFFERENCE INTEREST	\$2,773.80 52,880,24 \$106.44 11.52			
	CUSIP31417YZF7	PURCHASE DATE	12/19/16	PURCHASE PRICE	\$168,985.60			
ΑY	FNMA0741 4.00%	MATURITY DAYS TO MATURITY WAM	04/20/20 123	BOOK VALUE MARKET VALUE DIFFERENCE	\$108,383,00 \$27,254,36 \$27,941,29 \$686,93			
	-	PRINCIPAL	2350.45	INTEREST	97.42			
(4.Y	CUSIP31402RQH5 FNMA735856 5.00%	PURCHASE DATE MATURITY DAYS TO MATURITY WAM PRINCIPAL	04/18/16 04/20/20 123 436.39	PURCHASE PRICE BOOK VALUE MARKET VALUE DIFFERENCE INTEREST	\$45,854.34 \$3,538,85 \$3616,26 \$77,41 16,43			
C	USIP31364SQC0 FN115751	PURCHASE DATE MATURITY	10/31/32 04/20/20	PURCHASE PRICE BOOK VALUE	\$49,247.15 \$8,999.55			
AY	1.94%	DAYS TO MATURITY WAM PRINCIPAL	123 700.06	MARKET VALUE DIFFERENCE INTEREST	(\$76.73) 19 <u>.36</u>			

	0	BUDGLIASE DATE	01 (00 (00		¢
	0	PURCHASE DATE MATURITY	01/00/00	PURCHASE PRICE BOOK VALUE	\$0.00
	0.00%	DAYS TO MATURITY	123	MARKET VALUE	
AY	0.0070	WAM	120	DIFFERENCE	\$0.00
0.10		PRINCIPAL		INTEREST	40.00
	0	PURCHASE DATE	01/00/00	PURCHASE PRICE	\$0.00
	0	MATURITY	04/20/20	BOOKVALUE	
	0.00%	DAYS TO MATURITY	123	MARKET VALUE	
١Y		WAM		DIFFERENCE	\$0.00
		PRINCIPAL		INTEREST	
	Ó	PURCHASE DATE	01/00/00	PURCHASE PRICE	\$0.00
	0	MATURITY	04/20/20	BOOK VALUE	
	0.00%	DAYS TO MATURITY	123	MARKET VALUE	
Y		WAM		DIFFERENCE	\$0.00
00		PRINCIPAL		INTEREST	40.00
					· · · · · ·
	0	PURCHASE DATE	01/00/00	PURCHASE PRICE	\$0.00
	0	MATURITY	04/20/20	BOOKVALUE	
	0.00%	DAYS TO MATURITY	123	MARKET VALUE	
Y		WAM		DIFFERENCE	\$0.00
		PRINCIPAL		INTEREST	
	0	PURCHASE DATE	01/00/00	PURCHASE PRICE	\$0.00
	0	MATURITY	04/20/20	BOOK VALUE	•
	0.00%	DAYS TO MATURITY	123	MARKET VALUE	
Y		WAM		DIFFERENCE	\$0.00
		PRINCIPAL		INTEREST	40.00
	0 0	PURCHASE DATE	01/00/00	PURCHASE PRICE	\$0.00
	-	MATURITY	04/20/20	BOOKVALUE	
	0.000/		100		
	0.00%	DAYS TO MATURITY	123	MARKET VALUE	** **
٩Y	0.00%	WAM	123	DIFFERENCE	\$0.00
Y	0.00%		123		\$0.00
Y	0.00%	WAM	01/00/00	DIFFERENCE	\$0.00
.Y		WAM PRINCIPAL		DIFFERENCE	· · · · · · · · · · · · · · · · · · ·
Y	0	WAM PRINCIPAL PURCHASE DATE	01/00/00	DIFFERENCE INTEREST PURCHASE PRICE	· · · · · · · · · · · · · · · · · · ·
	0	WAM PRINCIPAL PURCHASE DATE MATURITY	01/00/00 04/20/20	DIFFERENCE INTEREST PURCHASE PRICE BOOK VALUE	· · · · · · · · · · · · · · · · · · ·
	0	WAM PRINCIPAL PURCHASE DATE MATURITY DAYS TO MATURITY	01/00/00 04/20/20	DIFFERENCE INTEREST PURCHASE PRICE BOOK VALUE MARKET VALUE	\$0.00
	0 0 0.00%	WAM PRINCIPAL PURCHASE DATE MATURITY DAYS TO MATURITY WAM PRINCIPAL	01/00/00 04/20/20 123	DIFFERENCE INTEREST PURCHASE PRICE BOOK VALUE MARKET VALUE DIFFERENCE INTEREST	\$0.00 \$0.00
	0 0 0.00%	WAM PRINCIPAL PURCHASE DATE MATURITY DAYS TO MATURITY WAM PRINCIPAL PURCHASE DATE	01/00/00 04/20/20 123 01/00/00	DIFFERENCE INTEREST PURCHASE PRICE BOOK VALUE MARKET VALUE DIFFERENCE INTEREST PURCHASE PRICE	\$0.00
	0 0 0.00% 0 0	WAM PRINCIPAL PURCHASE DATE MATURITY DAYS TO MATURITY WAM PRINCIPAL PURCHASE DATE MATURITY	01/00/00 04/20/20 123 01/00/00 04/20/20	DIFFERENCE INTEREST PURCHASE PRICE BOOK VALUE MARKET VALUE DIFFERENCE INTEREST PURCHASE PRICE BOOK VALUE	\$0.00 \$0.00
Y	0 0 0.00%	WAM PRINCIPAL PURCHASE DATE MATURITY DAYS TO MATURITY WAM PRINCIPAL PURCHASE DATE MATURITY DAYS TO MATURITY	01/00/00 04/20/20 123 01/00/00	DIFFERENCE INTEREST PURCHASE PRICE BOOK VALUE MARKET VALUE DIFFERENCE INTEREST PURCHASE PRICE BOOK VALUE MARKET VALUE	\$0.00 \$0.00 \$0.00
λΥ	0 0 0.00% 0 0	WAM PRINCIPAL PURCHASE DATE MATURITY DAYS TO MATURITY WAM PRINCIPAL PURCHASE DATE MATURITY	01/00/00 04/20/20 123 01/00/00 04/20/20	DIFFERENCE INTEREST PURCHASE PRICE BOOK VALUE MARKET VALUE DIFFERENCE INTEREST PURCHASE PRICE BOOK VALUE	\$0.00 \$0.00
Y	0 0 0.00% 0 0.00%	WAM PRINCIPAL PURCHASE DATE MATURITY DAYS TO MATURITY WAM PRINCIPAL PURCHASE DATE MATURITY DAYS TO MATURITY WAM PRINCIPAL	01/00/00 04/20/20 123 01/00/00 04/20/20 123	DIFFERENCE INTEREST PURCHASE PRICE BOOK VALUE MARKET VALUE DIFFERENCE INTEREST PURCHASE PRICE BOOK VALUE MARKET VALUE DIFFERENCE INTEREST	\$0.00 \$0.00 \$0.00 \$0.00
Y	0 0 0.00% 0 0.00%	WAM PRINCIPAL PURCHASE DATE MATURITY DAYS TO MATURITY WAM PRINCIPAL PURCHASE DATE MATURITY DAYS TO MATURITY WAM PRINCIPAL PURCHASE DATE	01/00/00 04/20/20 123 01/00/00 04/20/20 123 01/00/00	DIFFERENCE INTEREST PURCHASE PRICE BOOK VALUE MARKET VALUE DIFFERENCE INTEREST PURCHASE PRICE BOOK VALUE MARKET VALUE DIFFERENCE INTEREST PURCHASE PRICE	\$0.00 \$0.00 \$0.00
\Y 	0 0.00% 0 0 0.00%	WAM PRINCIPAL PURCHASE DATE MATURITY DAYS TO MATURITY WAM PRINCIPAL PURCHASE DATE MATURITY DAYS TO MATURITY WAM PRINCIPAL PURCHASE DATE MATURITY	01/00/00 04/20/20 123 01/00/00 04/20/20 123 01/00/00 04/20/20	DIFFERENCE INTEREST PURCHASE PRICE BOOK VALUE MARKET VALUE DIFFERENCE INTEREST PURCHASE PRICE BOOK VALUE DIFFERENCE INTEREST PURCHASE PRICE BOOK VALUE	\$0.00 \$0.00 \$0.00 \$0.00
λΥ 	0 0 0.00% 0 0.00%	WAM PRINCIPAL PURCHASE DATE MATURITY DAYS TO MATURITY WAM PRINCIPAL PURCHASE DATE MATURITY DAYS TO MATURITY WAM PRINCIPAL PURCHASE DATE MATURITY DAYS TO MATURITY	01/00/00 04/20/20 123 01/00/00 04/20/20 123 01/00/00	DIFFERENCE INTEREST PURCHASE PRICE BOOK VALUE MARKET VALUE DIFFERENCE INTEREST PURCHASE PRICE BOOK VALUE MARKET VALUE PURCHASE PRICE BOOK VALUE MARKET VALUE	\$0.00 \$0.00 \$0.00 \$0.00 \$0.00
λΥ 	0 0.00% 0 0 0.00%	WAM PRINCIPAL PURCHASE DATE MATURITY DAYS TO MATURITY WAM PRINCIPAL PURCHASE DATE MATURITY DAYS TO MATURITY WAM PRINCIPAL PURCHASE DATE MATURITY DAYS TO MATURITY WAM	01/00/00 04/20/20 123 01/00/00 04/20/20 123 01/00/00 04/20/20	DIFFERENCE INTEREST PURCHASE PRICE BOOK VALUE MARKET VALUE DIFFERENCE INTEREST PURCHASE PRICE BOOK VALUE MARKET VALUE DIFFERENCE INTEREST PURCHASE PRICE BOOK VALUE MARKET VALUE DIFFERENCE	\$0.00 \$0.00 \$0.00 \$0.00
ΑΥ 4Υ	0 0.00% 0 0 0.00%	WAM PRINCIPAL PURCHASE DATE MATURITY DAYS TO MATURITY WAM PRINCIPAL PURCHASE DATE MATURITY DAYS TO MATURITY WAM PRINCIPAL PURCHASE DATE MATURITY DAYS TO MATURITY	01/00/00 04/20/20 123 01/00/00 04/20/20 123 01/00/00 04/20/20	DIFFERENCE INTEREST PURCHASE PRICE BOOK VALUE MARKET VALUE DIFFERENCE INTEREST PURCHASE PRICE BOOK VALUE MARKET VALUE PURCHASE PRICE BOOK VALUE MARKET VALUE	\$0.00 \$0.00 \$0.00 \$0.00 \$0.00
АY АУ АУ	0 0.00% 0 0 0.00%	WAM PRINCIPAL PURCHASE DATE MATURITY DAYS TO MATURITY WAM PRINCIPAL PURCHASE DATE MATURITY DAYS TO MATURITY WAM PRINCIPAL PURCHASE DATE MATURITY DAYS TO MATURITY WAM	01/00/00 04/20/20 123 01/00/00 04/20/20 123 01/00/00 04/20/20 123	DIFFERENCE INTEREST PURCHASE PRICE BOOK VALUE MARKET VALUE DIFFERENCE INTEREST PURCHASE PRICE BOOK VALUE MARKET VALUE DIFFERENCE INTEREST PURCHASE PRICE BOOK VALUE MARKET VALUE DIFFERENCE INTEREST	\$0.00 \$0.00 \$0.00 \$0.00 \$0.00 \$0.00
ΑΥ 4Υ	0 0.00% 0 0.00%	WAM PRINCIPAL PURCHASE DATE MATURITY DAYS TO MATURITY WAM PRINCIPAL PURCHASE DATE MATURITY DAYS TO MATURITY WAM PRINCIPAL PURCHASE DATE MATURITY DAYS TO MATURITY WAM PRINCIPAL	01/00/00 04/20/20 123 01/00/00 04/20/20 123 01/00/00 04/20/20 123	DIFFERENCE INTEREST PURCHASE PRICE BOOK VALUE MARKET VALUE DIFFERENCE INTEREST PURCHASE PRICE BOOK VALUE MARKET VALUE DIFFERENCE INTEREST PURCHASE PRICE BOOK VALUE MARKET VALUE DIFFERENCE INTEREST	\$0.00 \$0.00 \$0.00 \$0.00 \$0.00
λΥ 	0 0.00% 0 0.00% 0 0.00%	WAM PRINCIPAL PURCHASE DATE MATURITY DAYS TO MATURITY WAM PRINCIPAL PURCHASE DATE MATURITY DAYS TO MATURITY WAM PRINCIPAL PURCHASE DATE MATURITY WAM PRINCIPAL	01/00/00 04/20/20 123 01/00/00 04/20/20 123 01/00/00 04/20/20 123	DIFFERENCE INTEREST PURCHASE PRICE BOOK VALUE MARKET VALUE DIFFERENCE INTEREST PURCHASE PRICE BOOK VALUE MARKET VALUE DIFFERENCE INTEREST PURCHASE PRICE BOOK VALUE MARKET VALUE DIFFERENCE INTEREST	\$0.00 \$0.00 \$0.00 \$0.00 \$0.00 \$0.00
ΑΥ 4Υ	0 0.00% 0 0.00% 0 0.00%	WAM PRINCIPAL PURCHASE DATE MATURITY DAYS TO MATURITY WAM PRINCIPAL PURCHASE DATE MATURITY WAM PRINCIPAL PURCHASE DATE MATURITY DAYS TO MATURITY WAM PRINCIPAL	01/00/00 04/20/20 123 01/00/00 04/20/20 123 01/00/00 04/20/20 123	DIFFERENCE INTEREST PURCHASE PRICE BOOK VALUE MARKET VALUE DIFFERENCE INTEREST PURCHASE PRICE BOOK VALUE MARKET VALUE DIFFERENCE INTEREST PURCHASE PRICE BOOK VALUE MARKET VALUE DIFFERENCE INTEREST	\$0.00 \$0.00 \$0.00 \$0.00 \$0.00 \$0.00

CITY OF NAVASOTA REVENUE REPORT

AS OF: OCTOBER 31ST, 2019

100-GENERAL FINANCIAL SUMMARY

		CURRENT BUDGET	CURRENT PERIOD	YEAR TO DATE ACTUAL	TOTAL ENCUMBERED	BUDGET BALANCE	% YTD BUDGET
REVENUE SUMM	ARY						
TAXES AND	OTHER GOVERNMT	6,941,596	329,292.98	329,292.98	0.00	6,612,302.52	4.74
COURT FINE	AND FEE	93,000	9,087.50	9,087.50	0.00	83,912.50	9.77
COMMUNITY	DEVELOPMENT	126,750	8,392.91	8,392.91	0.00	118,357.09	6.62
CITY UTILI	TIES	1,952,103	158,457.78	158,457.78	0.00	1,793,645.08	8.12
LIBRARY		23,500	1,240.14	1,240.14	0.00	22,259.86	5.28
PUBLIC SAF	ETY	218,188	12,163.82	12,163.82	0.00	206,024.00	5.57
TOURISM		351,400	0.00	0.00	0.00	351,400.00	0.00
PARKS AND	REC	77,050	3,685.25	3,685.25	0.00	73,364.75	4.78
MISCELLANE	ous	1,607,607	671.81	671.81	0.00	1,606,935.19	0.04
TOTAL REVENU	ES	11,391,193	522,992.19	522,992.19	0.00	10,868,200.99	4.59
TAXES AND OT	HER GOVERNMT						
4-100.00	CURRENT TAXES	2,042,670	0.00	0.00	0.00	2,042,670.00	0.00
4-101.00	DELINQUENT TAXES	25,000	0.00	0.00	0.00	25,000.00	0.00
4-102.00	PENALTY & INTEREST	29,000	0.00	0.00	0.00	29,000.00	0.00
4-103.00	I/S PORTION OF TAX	356,040	0.00	0.00	0.00	356,040.00	0.00
4-105.00	CITY SALES TAX	1,800,000	142,932.21	142,932.21	0.00	1,657,067.79	7.94
4-107.00	BEVERAGE TAX	16,000	4,927.95	4,927.95	0.00	11,072.05	30.80
4-120.00	INTEREST	35,000	11,452.58	11,452.58	0.00	23,547.42	32.72
4-120.01	INVESTMENT ADJUST TO MARK	30,000	10,836.64	10,836.64	0.00	19,163.36	36.12
4-150.00	FRANCHISE FEES	300,000	0.00	0.00	0.00	300,000.00	0.00
4-150.01	RIGHT OF WAY	4,000	28,77	28.77	0.00	3,971.23	0.72
4-150.02	CABLE PEG FEES	4,000	1,538.65	1,538.65	0.00	2,461.35	38.47
4-151.00	INDUSTRIAL DIST. PAYMENTS	412,881	3,244.92	3,244.92	0.00	409,636.08	0.79
4-152.00	UTILITY PMT IN LIEU OF TA	796,511	66,375.74	66.375.74	0.00	730,135.26	8.33
4-153.00	UTILITY EXP REIMBURSEMENT	1,090,494	80,041.13	80,041.13	0.00	1,010,452.37	7.34
4-154.00	EDC REIMBURSEMENT	0	0.00	0.00	0.00	0.00	0.00
4-155.00	INSURANCE RECOVERAGE	0	7,864.39	7,864.39	0.00	7,864.39)	0.00
4-156.00	DISASTER RELIEF REIMBURSE	0	0.00	0.00	0.00	0.00	0.00
4-157.00	GRANT REVENUE	0	50.00	50.00	0.00		0,00
4-158.00	HOUSING AUTH PAYMENT IN L	0	0.00	0.00	0.00	0.00	0.00
TOTAL TAXE	S AND OTHER GOVERNMT	6,941,596	329,292.98	329,292.98	0.00	6,612,302.52	4.74
COURT FINE A	ND FEE						
4-200.00	MUNICIPAL COURT	93,000	9,087.50	9,087,50	0.00	83,912.50	9.77
4-208.08	MUNICIPAL COURT BLDG SEC	0	0.00	0.00	0.00	0.00	0.00
4-208.09	MC TECHNOLOGY	0	0,00	0.00	0.00	0.00	0.00
4-208.10	CHILD SAFETY SEAT	0	0.00	0.00	0.00	0.00	0.00
	T FINE AND FEE	93,000	9,087.50	9,087.50	0.00	83,912.50	9.77

CITY OF NAVASOTA REVENUE REPORT

AS OF: OCTOBER 31ST, 2019

100-GENERAL

FINANCIAL SUMMARY

		CURRENT BUDGET	CURRENT PERIOD	YEAR TO DATE ACTUAL	TOTAL ENCUMBERED	BUDGET BALANCE	% YTD BUDGET
COMMUNITY DE	EVELOPMENT						
4-300.00	BUILDING PERMITS	115,000	7,657.91	7,657.91	0.00	107,342.09	6.66
4-300.01	PLAN REVIEW	0	0.00	0.00	0.00	0.00	0.00
4-300.02	ZONING CHANGE	2,000	0.00	0.00	0.00	2,000.00	0.00
4-300.03	ZONING BOARD OF ADJ VARIA	1,000	0.00	0.00	0.00	1,000.00	0.00
4-300.04	PRELIMINARY PLAT FILING F	2,000	0.00	0.00	0.00	2,000.00	0.00
4-300.05	VARIANCES TO SUBDIVISION	1,000	0.00	0.00	0.00	1,000.00	0.00
4-300.06	FINAL PLAT FILING FEE	1,000	0.00	0.00	0.00	1,000.00	0.00
4-300.07	PLAT VACATION FILING FEE	0	0.00	0.00	0.00	0.00	0.00
4-300.13	SITE PLAN	250	0.00	0.00	0.00	250.00	0.00
4-300.14	PUBLIC NUISANCE FEE	1,000	0.00	0.00	0.00	1,000.00	0.00
4-300.15	CODE ADMIN FEE	0	0.00	0.00	0.00	0.00	0.00
4-300.16	FIRE INSPECTIONS	1,000	500.00	500.00	0.00	500.00	50.00
4-300.17	SIDEWALK FEE IN LIEU OF	0	0.00	0.00	0.00	0.00	0.00
4-304.00	DEVELOPMENT USE PERMITS	1,000	0.00	0.00	0.00	1,000.00	0.00
4-307.00	GARAGE SALE PERMITS	1,000	235.00	235.00	0.00	765.00	23.50
4-307.01	FOOD TRUCK PERMIT	500	0.00	0.00	0.00	500.00	0.00
TOTAL COMM	MUNITY DEVELOPMENT	126,750	8,392.91	8,392.91	0.00	118,357.09	6.62
CITY UTILITI	IES						
4-400.00	GARBAGE REVENUE	1,400,000	105,356.46	105,356.46	0.00	1,294,643.54	7.53
4-400.01	SOLID WASTE BILLING FEE	12,146	0.00	0.00	0.00	12,145.70	0.00
4-400.02	SOLID WASTE COLLECTION FE	0	0.00	0.00	0.00	0.00	0.00
4-401.00	PENALTIES	23,957	3,383.54	3,383.54	0.00	20,573.62	14.12
4-402.00	YARD WASTE TIPPING FEES	500	0.00	0.00	0.00	500.00	0.00
4-403.00	SALE COMPOST	500	0.00	0.00	0.00	500.00	0.00
4-404.00	STREET AND DRAINAGE FEE	510,000	48,587.11	48,587.11	0.00	461,412.89	9.53
4-404.01	STREET CUTS	1,000	0.00	0.00	0.00	1,000.00	0.00
4-404.02	STREET PENALTIES	4,000	1,130.67	1,130.67	0.00	2,869.33	28.27
TOTAL CITY	(UTILITIES	1,952,103	158,457.78	158,457.78	0.00	1,793,645.08	8.12
LIBRARY							
4-500.00	LIBRARY INCOME	22,000	636.3B	636.38	0.00	21,363.62	2.89
4-500.01	LIBRARY DONATIONS	500	0.00	0.00	0.00	500.00	0.00
4-500.02	SUMMER READING PROGRAM	500	603.76	603.76	0.00 (103.76)	120.75
4-500.03	LIBRARY MEMORIALS	500	0.00	0.00	0.00	500.00	0.00
TOTAL LIBR	VARY	23,500	1,240.14	1,240.14	0.00	22,259.86	5.28
PUBLIC SAFET							
4~600.00	PD EVENT REVENUE	5,000	0.00	0.00	0.00	5,000.00	0.00
4-601.00	PD SPECIAL FUND-FED	0	0.00	0.00	0.00	0.00	0.00
4-602.00	PD SPECIAL SEIZURE	0	0.00	0.00	0.00	0.00	0.00
4-603.00	PD DONATION	0	0.00	0.00	0.00	0.00	0.00
4-604.00	PD SRO PROGRAM	102,000	11,204.57	11,204.57	0.00	90,795.43	10.98
4-605.00	PD LEOSE ALLOCATION	1,000	0.00	0.00	0.00	1,000.00	0.00
4-606.00	ANIMAL SHELTER FEES	6,000	430.00	430.00	0.00	5,570.00	7.17
4-606.01	ANIMAL SHELTER DONATIONS	1,500	0.00	0.00	0.00	1,500.00	0.00
4-607.00	BULLET PROOF VEST REIMB	0	0.00	0.00	0.00	0.00	0.00
4-608.00	SEXUAL ASSAULT EXAM REIMB	0	0.00	0.00	0.00	0.00	0.00

100-GENERAL

FINANCIAL SUMMARY

		CURRENT BUDGET	CURRENT	YEAR TO DATE ACTUAL	TOTAL ENCUMBERED	BUDGET BALANCE	% YTD BUDGET
4 600 00						DALAICE	
4-609.00 4-650.00	PD RECORDS FIRE BURN PERMITS	1,000	180.25	180.25	0.00	819.75	18.03
4-651.00	FIRE INTERLOCAL W/COUNTY	1,000	0.00	0.00	0.00	1,000.00	0.00
4-652.00	FIRE REVENUE RESCUE	93,000	0.00	0.00	0.00	93,000.00	0.00
4-653.00	FIRE VOLUNTARY DONATION	0 7,688	0.00	0.00	0.00	0.00	0.00
TOTAL PUBLIC		218,188	<u> </u>	<u> </u>	0.00	7,338.82	4.54
TOURISM							
4-700.00	TOURISM SPECIAL EVENTS RE	500	0.00	0.00	0.00	500.00	
4-700.01	TEXAS BIRTHDAY BASH DONAT	0	0.00	0.00	0.00	500.00	0.00
4-700.02	TEXAS BIRTHDAY BASH SPONO	30,000	0.00	0.00	0.00	0.00 30,000.00	0.00
4-700.03	TEXAS BIRTHDAY BASH VENDO	5,000	0.00	0.00	0.00	5,000.00	0.00
4-700.04	TEXAS BIRTHDAY BASH REVEN	15,000	0.00	0.00	0.00	15,000.00	0.00
4-701.00	SUMMER CONCERT SERIES REV	0	0.00	0.00	0.00	0.00	0.00
4-701.01	SUMMER CONCERT SERIES DON	0	0.00	0.00	0.00	0.00	0.00
4-701.02	SUMMER CONCERT SERIES SPO	300	0.00	0.00	0.00	300.00	0.00
4-702.00	HOME FOR HOLIDAYS REVENUE	0	0.00	0.00	0.00	0.00	0.00
4-702.01	HOME FOR HOLIDAYS DONATIO	0	0.00	0.00	0.00	0.00	0.00
4-702.02	HOME FOR HOLIDAYS SPONSOR	300	0.00	0.00	0.00	300.00	0.00
4-703.00	JULY 4TH DAZE REVENUE	0	0.00	0.00	0.00	0.00	0.00
4-703.01	JULY 4TH DAZE DONATIONS	0	0.00	0.00	0.00	0.00	0.00
4-703.02	JULY 4TH DAZE SPONSORS	300	0.00	0.00	0.00	300.00	0.00
4-704.00	HORLOCK HOUSE DONATIONS	0	0.00	0.00	0.00	0.00	0.00
4-704.01	HORLOCK HOUSE REVENUE	0	0.00	0.00	0.00	0.00	0.00
4-705.00	TOURISM REIMB FROM HOTEL	300,000	0.00	0.00	0.00	300,000.00	0.00
TOTAL TOURIS	M	351,400	0.00	0.00	0.00	351,400.00	0.00
PARKS AND REC							
4-800.00	PARK FACILITY	0	0.00	0.00	0.00	0.00	0.00
4-800.01	YOUTH FISHING RODEO	1,000	0.00	0.00	0.00	1,000.00	0.00
4-800.02	MUNICIPAL POOL	6,000	0.00	0.00	0.00	6,000.00	0.00
4-800.03	PARK RV RENTALS	0	0.00	0.00	0.00	0.00	0.00
4-800.04	SOFTBALL RENTAL FEES	500	0.00	0.00	0.00	500.00	0.00
4-800.05	KNB DONATIONS	2,000	1,025.00	1,025.00	0.00	975.00	51.25
4-800.06	LITTLE LEAGUE FEES	1,500	0.00	0.00	0.00	1,500.00	0.00
4-800.07	YOUTH FOOTBALL FEES	1,000	0.00	0.00	0.00	1,000.00	0.00
4-800.08	YOUTH SOCCER LEAGUE FEES	500	0.00	0.00	0.00	500.00	0.00
4-800.09	SWIM TEAM LEAGUE FEES	1,500	0.00	0.00	0.00	1,500.00	0.00
4-800,10	PAVILLION RENTAL FEES	2,500	0.00	0.00	0.00	2,500.00	0.00
4-800.11	POOL RENTAL FEES	1,500	0.00	0.00	0.00	1,500.00	0.00
4-800.12	SWIM LESSONS	4,000	0.00	0.00	0.00	4,000.00	0.00
4-800.13	VENDING MACHINE REVENUE	3,000	281.25	281.25	0.00	2,718.75	9.38
4-800.14	REC CENTER RENTALS	30,000	2,030.00	2,030.00	0.00	27,970.00	6.77
4-800.15	PARK RENTAL FEE	2,000	0.00	0.00	0.00	2,000.00	0.00
4-800.16	VOLUNTARY PARK DONATIONS	7,000	349.00	349.00	0.00	6,651.00	4.99
4-800.17	GRACE PARK FUND	2,000	0.00	0.00	0.00	2,000.00	0.00
4-800.18	BLINN WORKFORCE CLASS	250	0.00	0.00	0.00	250.00	0.00
4~800.19	PARK FACILITY AIRPORT	0	0.00	0.00	0.00	0.00	0.00
4-800.20	SWIM PASSES	300	0.00	0.00	0.00	300.00	0.00
4-850.00	AIRPORT LEASE AGREEMENTS	9,000	0.00	0.00	0.00	9,000.00	0.00

CITY OF NAVASOTA REVENUE REPORT

AS OF: OCTOBER 31ST, 2019

100-GENERAL FINANCIAL SUMMARY

		CURRENT BUDGET	CURRENT PERIOD	YEAR TO DATE ACTUAL	TOTAL ENCUMBERED	BUDGET BALANCE	<pre>% YTD BUDGET</pre>
4-850.01	TIE DOWN FEES	0	0.00	0.00	0.00	0.00	0.00
4-850.02	AIRPORT FUEL	1,500	0.00	0.00	0.00	1,500.00	0.00
4-850.03	AIRPORT RV RENTALS	0	0.00	0.00	0.00	0.00	0.00
TOTAL PARKS	AND REC	77,050	3,685.25	3,685.25	0.00	73,364.75	4.78
MISCELLANEOUS							
4-903.00	SALE OF SALVAGE	0	0.00	0.00	0.00	0.00	0.00
4-903.01	SALE OF PROPERTY	0	0.00	0.00	0.00	0.00	0.00
4-910.00	VITAL STATISTICS	0	0.00	0.00	0.00	0.00	0.00
4-913.00	MISC. INCOME	15,000	302.69	302.69	0.00	14,697.31	2.02
4-913.05	ADCOM CC CUST FEES	3,000	369.12	369.12	0.00	2,630.88	12.30
4-913.06	RED CROSS DONATIONS	0	0.00	0.00	0.00	0.00	0.00
4-913.07	SAFRON FINGER PRINT RENT	0	0.00	0.00	0.00	0.00	0.00
4-913.08	MARKETING VIDEO COST SHAR	0	0.00	0.00	0.00	0.00	0.00
4-914.00	OVERAGE/SHORTAGE	0	0.00	0.00	0.00	0.00	0.00
4-916.00	ADJUSTMENTS DUE TO REFUND	0	0.00	0.00	0.00	0.00	0.00
4-917.00	ADJ. TO INCOME OR INVENTO	0	0.00	0.00	0.00	0.00	0.00
4-999.00	TFR. FROM OTHER FUNDS	174,201	0.00	0.00	0.00	174,201.00	0.00
4-999.01	TRANSFER FROM RESERVES	1,300,250	0.00	0.00	0.00	1,300,250.00	0.00
4-999.02	TRANSFER FROM AIRPORT ACC	115,156	0.00	0.00	0.00	115,156.00	0.00
TOTAL MISCE	LLANEOUS	1,607,607	671.81	671.81	0.00	1,606,935.19	0.04
TOTAL REVENUE		11,391,193	522,992.19	522,992.19	0.00	10,868,200.99	4.59

200-WATER FUND FINANCIAL SUMMARY

		CURRENT BUDGET	CURRENT	YEAR TO DATE ACTUAL	TOTAL ENCUMBERED	BUDGET BALANCE	% YTD BUDGET
REVENUE SUMM	ARY						
TAXES AND (OTHER GOVERNMT	11,000	4,176.77	4,176.77	0.00	6,823.23	37.97
CITY UTILI	TIES	1,840,000	170,889.48	170,889.48	0.00	1,669,110.52	9.29
MISCELLANE	ous _	2,000	2,647.54	2,647.54	0.00 (647.54)	132.38
TOTAL REVENUE	ES	1,853,000	177,713.79	177,713.79	0.00	1,675,286.21	9.59
TAXES AND OTH	HER GOVERNMT						
4-120.00	INTEREST	9,000	2,246.88	2,246.88	0.00	6,753.12	24.97
4-120.01	INVESTMENT ADJUST TO MARK	2,000	1,929.89	1,929.89	0.00	70.11	96.49
4-155.00	INSURANCE RECOVERAGE	0	0.00	0.00	0.00	0.00	0.00
TOTAL TAXES	S AND OTHER GOVERNMT	11,000	4,176.77	4,176.77	0.00	6,823.23	37.97
CITY UTILITI	ES						
4-400.00	METERED SALES	1,730,000	158,008.44	158,008.44	0.00	1,571,991.56	9.13
4-401.00	PENALTIES	28,000	4,983.54	4,983.54	0.00	23,016.46	17,80
4-402.00	SERVICE CHARGES	55,000	6,497.50	6,497.50	0.00	48,502.50	11.81
4-403.00	NEW SERVICES TAP FEES	7,000	0.00	0.00	0.00	7,000.00	0.00
4-409.00	WATER METERS	20,000	1,400.00	1,400.00	0.00	18,600.00	7.00
TOTAL CITY	UTILITIES	1,840,000	170,889.48	170,889.48	0.00	1,669,110.52	9.29
MISCELLANEOUS	5						
4-913.00	MISCELLANEOUS INCOME	2,000	2,647.54	2,647.54	0.00 (647.54)	132.38
4-914.00	OVERAGE/SHORTAGE	0	0.00	0.00	0.00	0.00	0.00
4-918.00	CAPITAL CONTRIBUTION	0	0.00	0.00	0.00	0.00	0.00
TOTAL MISCH	ELLANEOUS	2,000	2,647.54	2,647.54	0.00 (647.54)	132.38
TOTAL REVENUE	3	1,853,000	177,713.79	177,713.79	0.00	1,675,286.21	9.59
	· · · · · · · · · · · · · · · · · · ·						

PAGE: 1

210-UTILITY CAPITAL IMP FINANCIAL SUMMARY

	CURRENT BUDGET	CURRENT PERIOD	YEAR TO DATE ACTUAL	TOTAL ENCUMBERED	BUDGET BALANCE	% YTD BUDGET
REVENUE SUMMARY						
TAXES AND OTHER GOVERNMT COMMUNITY DEVELOPMENT MISCELLANEOUS	0 140,000 0	1,257.85 12,401.19 0.00	1,257.85 12,401.19 0.00	0.00 (0.00 0.00	1,257.85) 127,598.81 0.00	0.00 8.86 0.00
TOTAL REVENUES	140,000	13,659.04	13,659.04	0.00	126,340.96	9.76
TAXES AND OTHER GOVERNMT 4-120.00 INTEREST INCOME 4-120.01 INVESTMENT ADJUST TO MARK TOTAL TAXES AND OTHER GOVERNMT	0 0 0	635.21 622.64 1,257.85	635.21 622.64 1,257.85	0.00 (0.00 (0.00 (635.21) 622.64) 1,257.85)	0.00
COMMUNITY DEVELOPMENT 4-305.00 UTILITY CAPITAL IMPR FEE TOTAL COMMUNITY DEVELOPMENT	140,000 140,000	12,401.19 12,401.19	12,401.19	0.00	127,598.81 127,598.81	8.86
MISCELLANEOUS 4-999.00 TRANSFER FROM OTHER FUNDS 4-999.01 TRANSFER FROM RESERVES TOTAL MISCELLANEOUS	0 0 0	0.00 0.00 0.00	0.00	0.00	0.00	0.00
TOTAL REVENUE	140,000	13,659.04	13,659.04	0.00	126,340.96	9.76

CITY OF NAVASOTA REVENUE REPORT

AS OF: OCTOBER 31ST, 2019

300-GAS FUND

FINANCIAL SUMMARY

		CURRENT BUDGET	CURRENT PERIOD	YEAR TO DATE ACTUAL	TOTAL ENCUMBERED	BUDGET BALANCE	% YTD BUDGET
REVENUE SUMMA	RY						
TAXES AND O	THER GOVERNMT	14,000	4,193.04	4,193.04	0.00	9,806.96	29.95
CITY UTILIT	IES	3,283,000	265,479.16	265,479.16	0.00	3,017,520.84	8.09
LIBRARY		0	0.00	0.00	0.00	0.00	0.00
MISCELLANEO		0	1,181.49	1,181.49	0.00 (1,181.49)	0.00
TOTAL REVENUE	S	3,297,000	270,853.69	270,853.69	0.00	3,026,146.31	8.22
TAXES AND OTH	IER GOVERNMT						
4-120.00	INTEREST	12,000	2,379.57	2,379.57	0.00	9,620,43	19.83
4-120.01	INVESTMENT ADJUST TO MARK	2,000	1,813.47	1,813.47	0.00	186.53	90.67
4-155.00	INSURANCE RECOVERAGE	0	0.00	0.00	0.00	0.00	0.00
TOTAL TAXES	AND OTHER GOVERNMT	14,000	4,193.04	4,193.04	0.00	9,806.96	29.95
CITY UTILITIE	s	10					
4-400.00	METERED SALES	3,225,000	260,232.15	260,232.15	0.00	2,964,767.85	8.07
4-401.00	PENALTIES	20,000	4,989.51	4,989.51	0.00	15,010,49	24.95
4-402.00	SERVICE CHARGES	3,000	257.50	257.50	0.00	2,742.50	8.58
4-403.00	NEW SERVICES - TAPS	20,000	0.00	0.00	0.00	20,000.00	0.00
4-410.00	GAS METERS & REGULATORS	15,000	0.00	0.00	0.00	15,000.00	0.00
4-412.00	EXTENSION OF LINES	0	0.00	0.00	0.00	0.00	0.00
TOTAL CITY	UTILITIES	3,283,000	265,479.16	265,479.16	0.00	3,017,520.84	8.09
LIBRARY							
4-510.00	GRANT REVENUE	0 -	0.00	0.00	0.00	0.00	0.00
TOTAL LIBRA	RY	0	0.00	0.00	0.00	0.00	0.00
MISCELLANEOUS							
4-901.01	INT. INC. JR. LIEN REVENU	0	246.49	246.49	0.00 (246.49)	0.00
4-913.00	MISCELLANEOUS INCOME	0	935.00	935.00	0.00 (935.00)	0.00
4-999.03	CONTRIBUTION FROM GAS	0	0.00	0.00	0.00	0.00	0.00
TOTAL MISCE	LLANEOUS	0	1,181.49	1,181.49	0.00 (1,181.49)	0.00
TOTAL REVENUE		3,297,000	270,853.69	270,853.69	0.00	3,026,146.31	8.22

400-SEWER FUND FINANCIAL SUMMARY

	CURRENT BUDGET	CURRENT	YEAR TO DATE ACTUAL	TOTAL ENCUMBERED	BUDGET BALANCE	% YTD BUDGET
REVENUE SUMMARY						
TAXES AND OTHER GOVERNMT	10,500	3,810.92	3,810.92	0.00	6,689.08	36.29
CITY UTILITIES	1,522,000	134,253.90	134,253.90	0.00	1,387,746.10	8.82
MISCELLANEOUS	200,000	0.00	0.00	0.00	200,000.00	0.00
TOTAL REVENUES	1,732,500	138,064.82	138,064.82	0.00	1,594,435.18	7.97
TAXES AND OTHER GOVERNMT						
4-120.00 INTEREST	8,500	2,062.12	2,062.12	0.00	6,437.88	24.26
4-120.01 INVESTMENT ADJUST TO MARK	2,000	1,748.80	1,748.80	0.00	251.20	87.44
4-155.00 INSURANCE RECOVERAGE	0	0.00	0.00	0.00	0.00	0.00
TOTAL TAXES AND OTHER GOVERNMT	10,500	3,810.92	3,810.92	0.00	6,689.08	36.29
CITY UTILITIES						
4-401.00 PENALTIES	20,000	2,640.47	2,640.47	0.00	17,359.53	13.20
4-402.00 SERVICE CHARGES	0	0.00	0.00	0.00	0.00	0.00
4-403.00 NEW SERVICES TAP FEES	2,000	10,000.00	10,000.00	0.00 (B,000.00)	500.00
4-404.00 SEWER REVENUE	1,500,000	121,613.43	121,613.43	0.00	1,378,386.57	8.11
TOTAL CITY UTILITIES	1,522,000	134,253.90	134,253.90	0.00	1,387,746.10	8.82
MISCELLANEOUS						
4-918.00 CAPITAL CONTRIBUTION	0	0.00	0.00	0.00	0.00	0.00
4-999.01 TRANSFER FROM RESERVES	200,000	0.00	0.00	0.00	200,000.00	0.00
TOTAL MISCELLANEOUS	200,000	0.00	0.00	0.00	200,000.00	0.00
TOTAL REVENUE	1,732,500	138,064.82	138,064.82	0.00	1,594,435.18	7.97

PAGE: 1

510-STREET FUND FINANCIAL SUMMARY

	CURRENT BUDGET	CURRENT PERIOD	YEAR TO DATE ACTUAL	TOTAL ENCUMBERED	BUDGET BALANCE	<pre>% YTD BUDGET</pre>
REVENUE SUMMARY						
TAXES AND OTHER GOVERNMT	0	1.79	1.79	0.00 {	1.79)	0.00
CITY UTILITIES	0	0.00	0.00	0.00	0.00	0.00
MISCELLANEOUS	0	0.00	0.00	0.00	0.00	0.00
TOTAL REVENUES	0	1.79	1.79	0.00 (1.79)	0.00
TAXES AND OTHER GOVERNMT						
4-120.00 INTEREST	0	1.79	1.79	0.00 (1.79)	0.00
4-120.01 INVESTMENT ADJUST TO MAR	к о	0.00	0.00	0.00	0.00	0.00
4-155.00 INSURANCE RECOVERAGE	0	0.00	0.00	0.00	0.00	0.00
TOTAL TAXES AND OTHER GOVERNMT	0	1.79	1.79	0.00 (1.79)	0.00
CITY UTILITIES						
4-400.00 STREET AND DRAINAGE FEE	0	0.00	0.00	0.00	0.00	0.00
4-401.00 PENALTIES	0	0.00	0.00	0.00	0.00	0.00
4-405.00 STREET CUTS	0	0.00	0.00	0.00	0.00	0.00
TOTAL CITY UTILITIES	0	0.00	0.00	0.00	0.00	0.00
MISCELLANEOUS						
4-913.00 MISC. INCOME	0	0.00	0.00	0.00	0.00	0.00
4-999.00 TFR. FROM OTHER FUNDS	0	0.00	0.00	0.00	0.00	0.00
4-999.01 TRANSFER FROM RESERVES	0	0.00	0.00	0.00	0.00	0.00
TOTAL MISCELLANEOUS	0	0.00	0.00	0.00	0.00	0.00
TOTAL REVENUE	0	1.79	1.79	0.00 (1.79)	0.00

PAGE: 1

520-CEMETERY PERMANENT FUND FINANCIAL SUMMARY

	CURRENT BUDGET	CURRENT PERIOD	YEAR TO DATE ACTUAL	TOTAL ENCUMBERED	BUDGET BALANCE	% YTD BUDGET
REVENUE SUMMARY						
TAXES AND OTHER GOVERNMT MISCELLANEOUS	3,000	3,475.66	3,475.66	0.00 (475.66) 0.00	115.86 0.00
TOTAL REVENUES	3,000	3,475.66	3,475.66	0.00 (475.66)	115.86
TAXES AND OTHER GOVERNMT 4-120.00 INTEREST 4-120.01 INVESTMENT ADJUST TO MARK TOTAL TAXES AND OTHER GOVERNMT	3,000 0 3,000	1,755.20 1,720.46 3,475.66	1,755.20 1,720.46 3,475.66	0.00 0.00 (1,244.80 1,720.46) 475.66)	58.51 0.00 115.86
MISCELLANEOUS 4-999.00 TFR. FROM OTHER FUNDS 4-999.01 TRANSFER FROM RESERVES TOTAL MISCELLANEOUS	0 0 0	0.00	0.00	0.00	0.00	0.00
TOTAL REVENUE	3,000	3,475.66	3,475.66	0.00 (475.66)	115.86

PAGE: 1

525-CEMETERY OPERATING FUND FINANCIAL SUMMARY

	CURRENT BUDGET	CURRENT PERIOD	YEAR TO DATE ACTUAL	TOTAL ENCUMBERED	BUDGET BALANCE	% YTD BUDGET
REVENUE SUMMARY				<u> </u>		
TAXES AND OTHER GOVERNMT	2,000	1,345.07	1,345.07	0.00	654.93	67.25
CITY UTILITIES	31,000	3,700.00	3,700.00	0.00	27,300.00	11.94
MISCELLANEOUS	32,000	0.00	100.00	0.00	31,900.00	0.31
TOTAL REVENUES	65,000	5,045.07	5,145.07	0.00	59,854.93	7.92
TAXES AND OTHER GOVERNMT						
4-120.00 INTEREST	2,000	679.26	679.26	0.00	1,320.74	33.96
4-120.01 INVESTMENT ADJUS		665.81	665.81	0.00 (665.B1)	0.00
TOTAL TAXES AND OTHER GOVERNM	r 2,000	1,345.07	1,345.07	0.00	654.93	67.25
CITY UTILITIES						
4-400.00 SALE OF LOT	3,000	150.00	150.00	0.00	2,850.00	5.00
4-400.01 STREET & MONUMENT	r RESTORE 18,000	2,025.00	2,025.00	0.00	15,975.00	11.25
4-400.02 PERPETUAL CARE	10,000	975.00	975.00	0.00	9,025.00	9.75
4-400.03 GRAVE MARKING	0	500.00	500.00	0.00 (500.00}	0.00
4-400.04 MONUMENT MARKING	0	50.00	50.00	0.00 (50.00)	0.00
4-400.05 DEED TRANSFER FEI		0.00	0.00	0.00	0.00	0.00
TOTAL CITY UTILITIES	31,000	3,700.00	3,700.00	0.00	27,300.00	11.94
MISCELLANEOUS						
4-907.03 CEMETERY DEED TRI	ANSFER FE 0	0.00	0.00	0.00	0.00	0.00
4-907.04 test	0	0.00	100.00	0.00 (100.00)	0.00
4-907.06 GRAVE DIGGING	0	0.00	0.00	0.00	0.00	0.00
4-999.00 TFR. FROM OTHER I	FUNDS 0	0.00	0.00	0.00	0.00	0.00
4-999.01 TRANSFER FROM RES	SERVES 32,000	0.00	0.00	0.00	32,000.00	0.00
TOTAL MISCELLANEOUS	32,000	0.00	100.00	0.00	31,900.00	0.31
TOTAL REVENUE	65,000	5,045.07	5,145.07	0.00	59,854.93	7.92

PAGE: 1

530-BOARD OF FIREMAN SERVICE FINANCIAL SUMMARY

CURRENT BUDGET	CURRENT	YEAR TO DATE ACTUAL	TOTAL ENCUMBERED	BUDGET BALANCE	% YTD BUDGET
0	4.67	4.67	0.00 (4,67)	0.00
700	0.00	0.00	0.00	700.00	0.00
700	4.67	4.67	0.00	695.33	0.67
0	4.67	4.67	0.00 (4.67)	0.00
0	0.00	0.00	0.00	0.00	0.00
	0.00	0.00	0.00	700.00	0.00
700	0.00	0.00	0.00	700.00	0.00
700	4.67	4.67	0.00	695.33	0.67
	BUDGET 0 700 700 0 0 0 0 0 700 700 700 700 70	BUDGET PERIOD 0 4.67 700 0.00 700 4.67 0 4.67 0 4.67 0 4.67 0 0.00 700 4.67 0 0.00 700 0.00 700 0.00	BUDGET PERIOD ACTUAL 0 4.67 4.67 700 0.00 0.00 700 4.67 4.67 0 4.67 4.67 0 4.67 4.67 0 4.67 4.67 0 0.00 0.00 700 0.00 0.00 700 0.00 0.00	BUDGET PERIOD ACTUAL ENCUMBERED 0 4.67 4.67 0.00 0.00 700 0.00 0.00 0.00 0.00 700 4.67 4.67 0.00 0.00 0 4.67 4.67 0.00 0.00 0 4.67 4.67 0.00 $($ 0 0.00 0.00 0.00 $($ 0 0.00 0.00 0.00 $($ 0 0.00 0.00 0.00 0.00 700 0.00 0.00 0.00 0.00	BUDGET PERIOD ACTUAL ENCUMBERED BALANCE 0 4.67 4.67 0.00 0.00 700.00 700 0.00 0.00 0.00 700.00 700.00 700 4.67 4.67 0.00 700.00 700.00 700 4.67 4.67 0.00 695.33 0 4.67 4.67 0.00 (4.67) 0 0.00 0.00 0.00 (4.67) 0 0.00 0.00 0.00 700.00 700 0.00 0.00 0.00 700.00 700 0.00 0.00 0.00 700.00

540-GRANT FUND FINANCIAL SUMMARY

		CURRENT BUDGET	CURRENT PERIOD	YEAR TO DATE ACTUAL	TOTAL ENCUMBERED	BUDGET BALANCE	% YTD BUDGET
REVENUE SUM	MARY		_				
LIBRARY	_	3,413,500	0.00	0.00	0.00	3,413,500.00	0.00
TOTAL REVEN	UES	3,413,500	0.00	0.00	0.00	3,413,500.00	0.00
LIBRARY							
4-510.00	WATER PRODUCTION GRANTS	0	0,00	0.00	0.00	0.00	0.00
4-511.00	WATER DISTRIBUTION GRANTS	55,000	0.00	0.00	0.00	55,000.00	0.00
4-513.00	GAS DISTRIBUTION GRANTS	0	0.00	0.00	0.00	0.00	0.00
4-515.00	WASTEWATER TREATMENT GRAN	0	0.00	0.00	0.00	0.00	0.00
4-516.00	SEWER COLLECTIONS GRANT	0	0.00	0.00	0.00	0.00	0.00
4-560.00	STREET GRANTS	3,280,000	0.00	0.00	0.00	3,280,000.00	0.00
4-563.00	PARKS GRANTS	50,000	0.00	0.00	0.00	50,000.00	0.00
4-566.00	AIRPORT GRANTS	0	0.00	0.00	0.00	0.00	0.00
4-567.00	PD GRANT REIMBURSEMENT	5,000	0.00	0.00	0.00	5,000.00	0.00
4-567.01	COPS GRANT-TXR-2008062500	0	0.00	0.00	0.00	0.00	0.00
4-567.02	DOJ BULLETPROOF VEST PART	1,500	0.00	0.00	0.00	1,500.00	0.00
4-567.03	RECOVERY GRANT 2009SBB908	0	0.00	0.00	0.00	0.00	0.00
4-568.00	FIRE GRANT REIMBURSEMENT	5,000	0.00	0.00	0.00	5,000.00	0.00
4-568.01	SHSP GRANT	5,000	0.00	0.00	0.00	5,000.00	0.00
4-581.00	LIBRARY GRANTS	2,000	0.00	0.00	0.00	2,000.00	0.00
4-586.00	PW GRANTS	0	0.00	0.00	0.00	0.00	0.00
4-587.00	KNB GRANTS	5,000	0.00	0.00	0.00	5,000.00	0.00
4-591.00	REC CENTER GRANTS	5,000	0.00	0.00	0.00	5,000.00	0.00
4-592.00	TOURISM GRANTS	0	0.00	0.00	0.00	0.00	0.00
TOTAL LIBR	RARY	3,413,500	0.00	0.00	0.00	3,413,500.00	0.00
TOTAL REVEN	JE	3,413,500	0.00	0.00	0.00	3,413,500.00	0.00

*** END OF REPORT ***

550-ECONOMIC DEVELOPMENT

FINANCIAL SUMMARY

		CURRENT BUDGET	CURRENT PERIOD	YEAR TO DATE ACTUAL	TOTAL ENCUMBERED	BUDGET BALANCE	<pre>% YTD BUDGET</pre>
REVENUE SUMMA	ARY						
TAXES AND C	OTHER GOVERNMT	150,000	12,008.67	12,008.67	0.00	137,991.33	8.01
MISCELLANEOUS		532,000	0.00	0.00	0.00	532,000.00	0.00
TOTAL REVENUES		682,000	12,008.67	12,008.67	0.00	669,991.33	1.76
TAXES AND OTH	IER GOVERNMT						
4-105.01	EDC PORTION OF SALES TAX	150,000	11,911.02	11,911.02	0.00	138,088.98	7.94
4-105.02	EDC LOAN REPAYMENT	0	0.00	0.00	0.00	0.00	0.00
4-120.00	INTEREST	0	97.65	97.65	0.00 (97.65)	0.00
TOTAL TAXES	AND OTHER GOVERNMT	150,000	12,008.67	12,008.67	0.00	137,991.33	8.01
MISCELLANEOUS	5						
4-913.00	MISC. INCOME	10,000	0.00	0.00	0.00	10,000.00	0.00
4-999.01	TRANSFER FRO RESERVES	122,000	0.00	0.00	0.00	122,000.00	0.00
4-999.02	TRANSFER FROM BOND	400,000	0.00	0.00	0.00	400,000.00	0.00
TOTAL MISCE	LLANEOUS	532,000	0.00	0.00	0.00	532,000.00	0.00
TOTAL REVENUE	3	682,000	12,008.67	12,008.67	0.00	669,991.33	1.76

*** END OF REPORT ***

PAGE: 1

777-PAYROLL IMPREST FUND FINANCIAL SUMMARY

	CURRENT BUDGET	CURRENT PERIOD	YEAR TO DATE ACTUAL	TOTAL ENCUMBERED	BUDGET BALANCE	% YTD BUDGET
REVENUE SUMMARY						
TAXES AND OTHER GOVERNMT MISCELLANEOUS	0	0.00	0.00	0.00	0.00	0.00
TOTAL REVENUES	0	0.00	0.00	0.00	0.00	0.00
TAXES AND OTHER GOVERNMT 4-150.00 INTEREST TOTAL TAXES AND OTHER GOVERNMT	0	0.00	0.00	0.00	0.00	0.00
MISCELLANEOUS 4-913.00 MISC INCOME TOTAL MISCELLANEOUS	<u>0</u>	0.00	0.00	0.00	0.00	0.00
TOTAL REVENUE	0	0.00	0.00	0.00	0.00	0.00

905-CAPITAL PROJECTS FINANCIAL SUMMARY

	CURRENT BUDGET	CURRENT PERIOD	YEAR TO DATE ACTUAL	TOTAL ENCUMBERED	BUDGET BALANCE	% YTD BUDGET
REVENUE SUMMARY						
TAXES AND OTHER GOVERNMT MISCELLANEOUS	0	118.09 0.00	118.09 0.00	0.00 (0.00	118.09) 1,600,000.00	0.00
TOTAL REVENUES	1,600,000	118.09	118.09	0.00	1,599,881.91	0.01
TAXES AND OTHER GOVERNMT 4-120.00 INTEREST TOTAL TAXES AND OTHER GOVERNMT	<u>0</u>	118.09 - 118.09	<u> 118.09</u>	0.00 (<u> </u>	0.00
MISCELLANEOUS 4-900.00 BOND PROCEEDS 4-900.01 BOND PREMIUM 4-999.01 TRANSFER FROM RESERVES TOTAL MISCELLANEOUS	0 0 1,600,000 1,600,000	0.00 0.00 0.00 0.00	0.00 0.00 0.00 0.00	0.00 0.00 0.00 0.00	0.00 0.00 1,600,000.00 1,600,000.00	0.00 0.00 0.00 0.00
TOTAL REVENUE	1,600,000	118.09	118.09	0.00	1,599,881.91	0.01

PAGE: 1

930-HOTEL FINANCIAL SUMMARY

	CURRENT BUDGET	CURRENT PERIOD	YEAR TO DATE ACTUAL	TOTAL ENCUMBERED	BUDGET BALANCE	ት YTD BUDGET
REVENUE SUMMARY						
TAXES AND OTHER GOVERNMT	141,000	12,278.32	12,278.32	0.00	128,721.68	8.71
TOTAL REVENUES	141,000	12,278.32	12,278.32	0.00	128,721.68	8,71
TAXES AND OTHER GOVERNMT						
4-106.00 HOTEL-MOTEL TAX	140,000	12,174.81	12,174.81	0.00	127,825.19	8.70
4-120.00 INTEREST	1,000	103.51	103.51	0.00	896.49	10.35
TOTAL TAXES AND OTHER GOVERNMT	141,000	12,278.32	12,278.32	0.00	128,721.68	8.71
TOTAL REVENUE	141,000	12,278.32	12,278.32	0.00	128,721.68	8.71

PAGE: 1

945-BOND FUND GEN OBLIGATION FINANCIAL SUMMARY

		CURRENT BUDGET	CURRENT PERIOD	YEAR TO DATE ACTUAL	TOTAL ENCUMBERED	BUDGET BALANCE	¥ YTD BUDGET
REVENUE SUMM	ARY					<u> </u>	
TAXES AND	OTHER GOVERNMT	0	180.21	180.21	0.00 (180.21)	0.00
CITY UTILI	TIES	0	0.00	0.00	0.00	0.00	0.00
LIBRARY		374,000	0.00	0.00	0.00	374,000.00	0.00
MISCELLANE	ous -	587,792	48,984.00	48,984.00	0.00	538,808.00	8.33
TOTAL REVENU	ES	961,792	49,164.21	49,164.21	0.00	912,627.79	5.11
TAXES AND OT	HER GOVERNMT		2 -				
4-120.00	INTEREST	0	180.21	180.21	0.00 (180.21)	0.00
TOTAL TAXE	S AND OTHER GOVERNMT	0	180.21	180.21	0.00 (180.21)	0.00
CITY UTILITI	ES						
4-410.00	CURRENT TAXES	0	0.00	0.00	0.00	0.00	0.00
TOTAL CITY	UTILITIES	0	0.00	0.00	0.00	0.00	0.00
LIBRARY							
4-500.00	TFR. FROM GENERAL FUND	374,000	0.00	0.00	0.00	374,000.00	0.00
TOTAL LIBR	ARY	374,000	0.00	0.00	0.00	374,000.00	0.00
MISCELLANEOU	5						
4-900.00	BOND PROCEEDS	0	0.00	0.00	0.00	0.00	0.00
4-900.01	BOND PREMIUM	0	0.00	0.00	0.00	0.00	0.00
4-913.00	MISCELLANEOUS INCOME	0	0.00	0.00	0.00	0.00	0.00
4-999.02	CONTRIBUTION FROM WATER	293,896	24,492.00	24,492.00	0.00	269,404.00	8.33
4-999.04	CONTRIBUTION FROM SEWER	293,896	24,492.00	24,492.00	0.00	269,404.00	8.33
TOTAL MISC	ELLANEOUS	587,792	48,984.00	48,984.00	0.00	538,808.00	8.33
TOTAL REVENUE	E	961,792	49,164.21	49,164.21	0.00	912,627.79	5.11

PAGE: 1

970-FOUNDATION FOR COMM PROJ FINANCIAL SUMMARY

	CURRENT BUDGET	CURRENT PERIOD	YEAR TO DATE ACTUAL	TOTAL ENCUMBERED	BUDGET BALANCE	% YTD BUDGET
REVENUE SUMMARY						
TAXES AND OTHER GOVERNMT LIBRARY	0	104.15	104.15	0.00 (104.15)	0.00
TOTAL REVENUES	0	104.15	104.15	0.00 (104.15)	0.00
TAXES AND OTHER GOVERNMT4-120.00INTEREST4-190.00GRACE PARK4-191.00LIBRARYTOTAL TAXES AND OTHER GOVERNMT	0 0 0 0	3.15 101.00 0.00 104.15	3.15 101.00 0.00 104.15	0.00 (0.00 (0.00 0.00 (3.15) 101.00) 0.00 104.15)	0.00 0.00 0.00 0.00
LIBRARY 4-581.00 LIBRARY TOTAL LIBRARY	<u>0</u>	0.00	0.00	0.00	0.00	0.00
TOTAL REVENUE	0	104.15	104.15	0.00 {	104.15)	0.00

*** END OF REPORT ***

	NUMBER#	TOTAL ARREARS	TOTAL CURRENT	TOTAL BALANCE	ACTIVE ACCOUNT RECONCIL:	IATION
ACTIVE ACCOUNTS:	2,993	56,751.60	712,855.87	769,607.47	NEW ACCOUNTS :	49
DISCONNECTED ACCTS:	52	5,371.02	2,014.00	7,385.02	DISCONNECT NO TRF:	52
FINALED ACCOUNTS:	203	20,954.96		20,954.96	DISCONNECT-TRANSFER:	6
INACTIVE ACCOUNTS:	7,412	0.00		0.00		
GRAND TOTALS	10,660	83,077.58	714,869.87	797,947.45		
**CALCULATION SUMMARY	** TOI	TAL CHARGES:	718,659.87			
	DEPOS	SIT RETURNS:	3,790.00CR			
	TOT	TAL CURRENT:	714,869.87			

===== SERVICE CATEGORY TOTALS

						BILLED	UNBILLED	TOTAL
CATEGORY	NUMBER	TOTAL NET	FUEL-ADJ	TOTAL TAX	TAXABLE	CONSUMPTION	CONSUMPTION	CONSUMPTION
GR GARBAGE	3159	105,381.51	0.00	7,518.95	91,215.22			
GS GAS	1822	143,333.86	116,884.36	1,474.46	37,861.59	76,750,0000		76,750.0000
MS MISCELLANEO	U 91	1,680.47	0.00	0.00	0.00			•
PF VOLUNTARY PA	A 38	100.00	0.00	0.00	0.00			
SDF ST & DRAINA	G 2897	48,627.99	0.00	0.00	0.00			
SW SEWER	5453	127,746.88	0.00	0.00	0.00	165,638.0000		165,638.0000
WA WATER	5810	165,270.39	0.00	0.00	0.00	277,003.0000	122	277,125.0000
AMP AVG MTH PMT	29	641.00		AMI	P RESERVE:	4,434.60		
***TOTALS**	*	592,782.10	116,884.36	8,993.41	129,076.81			

======= REVENUE CODE TOTALS ========

R/C DESCRIPTION	G/L ACCOUNT#	AMOUNT
SERVICES:		
100-GARBAGE	100-0-310.00	105,381.51
200-WATER SERVICE	200-0-310.00	158,997.48
210-UTILITY CAPITAL IMPROV.FE	210-0-310.00	6,272.91
300-GAS SERVICE	300-0-310.00	99,150.98
350-FUEL FACTOR	300-0-310.00	161,067.24
400-SEWER	400-0-310.00	121,615.88
401-UTILITY CAPITAL IMPROV.FE	210-0-310.00	6,131.00
550-ST & DRAINAGE FEE	100-0-310.00	48,627.99
562-VOLUNTARY PARK FUND	100-0-310.00	49.00
563-VOLUNTARY FIRE FUND	100-0-310.00	51.00
601-OTC - WATER	200-0-310.00	360.00
602-OTC - GAS	300-0-310.00	180.00
606-OTC-GARBAGE	100-0-310.00	218.00
TAX:		
500-GAS 1.5% SALES TAX	300-0-310.00	365.99
501-GAS TAX 8.25%	300-0-310.00	1,104.71
503-6.75% GAS TAX IND OUSTIDE	300-0-310.00	3.76
504-8.25% GARBAGE SALES TAX	100-0-310.00	7,518.95
CONTRACTS :		

AMP:

** (CONTINUED) **

R/C DESCRIPTION	G/L ACCOUNT#	AMOUNT
701-GARBAGE CONTRACTS	100-0-310.00	5.00
703-WATER CONTRACTS	200-0-310.00	840.98
705-GAS SERVICE CONTRACT	300-0-310.00	8.93
706-FUEL FACTOR CONTRACT	300-0-310.00	5.00
707-SEWER CONTRACTS	400-0-310.00	62.56
995-AMP	200-1-108.03	641.00
R/C TOTALS		718,659.87

-----RATE TABLE TOTALS -----

CAT	CODE	TBL	DESCRIPTION	SCHED	NO#	TOTAL NET	FUEL-ADJ	TOTAL TAX	TAXABLE	CONSUMPTION	MLT.
GR	100	A	COMMERCIAL HAND PU	A	118	3,707.38	0.00	279.12	3,387.92		
GR	100	B2	COMM 2 YD CONTAINER	B2	21	1,550.45	0.00	100.00	1,212.70		
GR	100	B 3	COMM 3 YD CONTAINER	B3	28	4,065.95	0.00	199.73	2,421.44		4
GR	100	B4	COMM 4 YD CONTAINER	B4	10	1,808.39	0.00	149.19	1,808.39		
GR	100	B6	COMM 6 YD CONTAINER	B6	47	13,354.30	0.00	875.67	10,613.21		3
GR	100	B8	COMM 8 YD CONTAINER	B8	45	24,403.61	0.00	1,371.45	16,624.52		6
GR	100	C	RESIDENTIAL	С	2422	51,645.11	0.00	4,168.16	50,595.11		50
GR	100	E	GARBAGE -EXPLICIT	E	17	661.11	0.00	39.18	474.96		
GR	100	LOC	LOCKING DEVICE	LOCK	29	228.48	0.00	12.98	157.08		3
GR	100	PC2	EXTRA POLY CART	PC2	422	3,956.73	0.00	323.47	3,919.89		8
GS	300	2	GAS-IND.OUT 400-1000	2	1	1,949.14	1,741.92	0.00	0.00	456.0000	
GS	300	A	GAS -A RES INSIDE	А	1544	20,376.85	4,385.36	365.37	24,370.30	1,148.0000	2
GS	300	ATR	GAS -ATMOS TRANSPORT	ATR	3	7,613.76	0.00	0.00	0.00	11,536.0000	
GS	300	В	GAS -B RES OUTSIDE	в	2	37.31	3.82	0.62	41.13	1.0000	
GS	300	С	GAS -C COM INSIDE	C	124	6,200.68	5,393.84	844.56	10,241.07	1,412.0000	
GS	300		GAS -CENTURY ASPHALT		1	3,376.61	8,503.32	0.00	0.00	2,226.0000	
GS	300		GAS -COMODITY CHARGE		3	1,153.60	0.00	0.00	0.00	11,536.0000	
GS	300		GAS -CITY USEAGE	CITY	9	0.00	0.00	0.00	0.00	8.0000	
GS	300		GAS -CITY TRANSPORT		3	2,076.48	0.00	0.00	0.00	11,536.0000	
GS	300		GAS -IND.IN 400-1000	D	1	1,469.40	1,612.04	254.22	3,081.44	422.0000	
GS	300		GAS -E SCHOOLS	E	6	549.96	542.44	0.00	0.00	142.0000	
GS	300		GAS - IND OUTSIDE	F	3	61,825.89	94,671.06	0.00	0.00	24,783.0000	
GS	300		GAS -FUEL COST-GRANT	FCO	3	36,569.12	0.00	0.00	0.00	11,536.0000	
GS			GAS -COM OUTSIDE	G	2	37.31	3.82	2.77	41.13	1.0000	
GS			GAS-S.IND.OUT 0-399	н	3	48.85	3.82	0.99	14.70	1.0000	
GS			GAS-S.IND.IN 0-399	IND	3	48.90	22.92	5.93	71.82	6.0000	
GS	300	Ż	GAS ZERO CHARGE	Z	111	0.00	0.00	0.00	0.00		
			OTC - GAS	G	47	180.00	0.00	0.00	0.00		
	600		ONE TIME CHARGES -	GAR	4	218.00	0.00	0.00	0.00		
	600		OTC - GAS METER	G	1	0.00	0.00	0.00	0.00		
	600		OTC - WATER	W	11	360.00	0.00	0.00	0.00		
MS	700		FUEL FACTOR CONTRACT		1	5.00	0.00	0.00	0.00		
MS	700	GAS	GAS SERVICE CONTRACT	GAS	2	8.93	0.00	0.00	0.00		

** (CONTINUED) **

			DESCRIPTION	SCHED	NO#	TOTAL NET	FUEL-ADJ	TOTAL TAX	TAXABLE	CONSUMPTION	MLT.
MS	700		GARBAGE CONTRACT	GRB	1	5.00	0.00	0.00	0.00		
MS	700		SEWER CONTRACTS	SEW	2	62.56	0.00	0.00	0.00		
MS	700	WTR	WATER CONTRACTS	WTR	22	840.98	0.00	0.00	0.00		
PF	562		VOLUNTARY PARK FUND	\$10	1	10.00	0.00	0.00	0.00		
PF	562	\$25	\$23.00 VOL PARK FUND	\$25	1	23.00	0.00	0.00	0.00		
PF	562	1.0	\$1.00 VOL PARK FUND	1.0	16	16.00	0.00	0.00	0.00		
PF	563	\$10	VOLUNTARY FIRE FUND	\$10	1	10.00	0.00	0.00	0.00		
PF	563	\$23	VOLUNTARY FIRE FUND	\$23	1	23.00	0.00	0.00	0.00		
PF	563	1.0	\$1.00 VOL FIRE FUND	1.0	18	18.00	0.00	0.00	0.00		
SDF	500	CI	ST & DR FEE-C I	CI	282	5,252.21	0.00	0.00	0.00		2
SDF	500	CO	ST & DR FEE-C O	CO	6	111.00	0.00	0.00	0.00		
SDF	500	IN	ST & DR FEE-I N	IN	9	211.50	0.00	0.00	0.00		
SDF	500	INO	ST & DR FEE- I N O	INO	19	446.50	0.00	0.00	0.00		
SDF	500	RES	ST & DR FEE - INSIDE	RES	2580	42,591.78	0.00	0.00	0.00		277
SDF	500	RO	ST & DR-FEE-OUTSIDE	RO	1	15.00	0.00	0.00	0.00		
SW	400	А	RESIDENTIAL INSIDE	A	2405	64,230.50	0.00	0.00	0.00	84,403.0000	
SW	400	AH	SEWER -AIRPORT HANGA	AH	1	23.59	0.00	0.00	0.00	1.0000	
SW	400	AHC	SEWER - AIRPORT	AHC	1	39.30	0.00	0.00	0.00	4.0000	
SW	400	B	RESIDENTIAL OUTSIDE	в	1	44.16	0.00	0.00	0.00	52.0000	
SW	400	С	COMMERCIAL INSIDE	C	253	19,016.74	0.00	0.00	0.00	28,077.0000	
SW	400	D	COMMERCIAL OUTSIDE	D	5	395.05	0.00	0.00	0.00	264.0000	
SW	400	E	INDUSTRIAL INSIDE	E	19	7,900.29	0.00	0.00	0.00	12,583.0000	
SW	400	I	IND OUT SEWER ONLY	I	2	13,152.94	0.00	0.00	0.00	17,113.0000	
SW		J	RES OUT-SEWER ONLY	J	1	439.41	0.00	0.00	0.00	1,084.0000	
SW	400	Ь	SEWER -MULTI UNIT	L	24	12,505.97	0.00	0.00	0.00	22,061.0000	385
SW	400		SEWER SURCHARGE	SCH	1	1,574.66	0.00	0.00	0.00	22,001.0000	202
SW	400		SEWER SURCHARGE	SSC	4	2,293.27	0.00	0.00	0.00		
SW	401		UCIF-SEWER-COM IN	CIN	257	899.16	0.00	0.00	0.00		
SW	401		UCIF-SEWER-COM OUT	COUT	5	26.25	0.00	0.00	0.00		
SW	401		UCIF-SEWER-IND IN	IIN	17	170.00	0.00	0.00	0.00		
SW	401		UCIF-SEWER-IND OUT	IOUT	2	30.00	0.00	0.00	0.00		
SW	401		UCIF-SEWER-MULTI UNI		21	168.00	0.00	0.00	0.00		
SW	401		UCIF-SEWER -RES IN	RIN	2432	4,830.59	0.00	0.00	0.00		
SW	401		UCIF-SEWER -RES OUT	ROUT	2	7.00	0.00	0.00	0.00		
WA	200	А	WATER -RES INSIDE	A	2514	115,094.42	0.00	0.00	0.00	162,405.0000	
WA	200			AH	1	14.20	0.00	0.00	0.00	102,405.0000	
				AHC	1	32.00	0.00	0.00	0.00	10.0000	
		В		В	2	51.96	0.00	0.00	0.00	12.0000	
WA			WATER -COM INSIDE	c	275	22,405.94	0.00	0.00	0.00	30,310.0000	1
			WATER -CITY USEAGE	CITY	51	0.00	0.00	0.00			1
			WATER -COM OUTSIDE	D	6	548.40	0.00	0.00	0.00	33,571.0000 408.0000	
			WATER -IND INSIDE	E	8	1,837.35	0.00	0.00	0.00		
			WATER -IND OUTSIDE	F	19	9,867.28	0.00	0.00	0.00	3,111.0000 11,827.0000	
			WATER - INTER SCHOOL		1	86.73	0.00	0.00			
				K	3	2,350.46	0.00	0.00	0.00	177.0000	
			mental concerns north		3	2,000.40	0.00	0.00	0.00	4,709.0000	

** (CONTINUED) **

CAT	CODE	TBL	DESCRIPTION	SCHED	NO#	TOTAL NET	FUEL-ADJ	TOTAL TAX	TAXABLE	CONSUMPTION	MLT.
WA	200	NIS	MAIN METER-INT SCHOO	C	1	119.50	0.00	0.00	0.00	188.0000	
WA	200	S	WATER -SEWER METERS	S	47	6,589.24	0.00	0.00	0.00	12,071.0000	
WA	200	Х	WATER -ZERO CHG	х	14	0.00	0.00	0.00	0.00	18,204.0000	
WA	202	4	EXPLICIT WATER	4	1	0.00	0.00	0.00	0.00	-	
AW	203	1"	UCIF-WATER -1"	1"	75	234.00	0.00	0.00	0.00		3
AW	203	2"	UCIF-WATER -2"	2"	95	624.00	0.00	0.00	0.00		9
WA	203	3"	UCIF-WATER -3"	3"	1	8.00	0.00	0.00	0.00		-
WA	203	3/4	UCIF-WATER -3/4"	3/4	2689	5,344.91	0.00	0.00	0.00		6
WA	203	4 **	UCIF-WATER -4"	4 "	5	50.00	0.00	0.00	0.00		
WA	203	6"	UCIF-WATER -6"	6"	1	12.00	0.00	0.00	0.00		

TOTALS 592,141.10 116,884.36 8,993.41 129,076.81

=== FUEL ADJUSTMENT CODE TOTALS ===

CODE	DESCRIPTION	CONSUMPTION	FUEL FACTOR	AMOUNT
GASFF	GAS FUEL FACTOR	30,598.0000	3.82000000	116,884.36
	FUEL FACTOR TOTALS	30,598.0000		116,884.36

======= METER GROUP TOTALS =======

		BILLED	UNBILLED	TOTAL	DEMAND
CODE	DESCRIPTION	CONSUMPTION	CONSUMPTION	CONSUMPTION	CONSUMPTION
W	WATER METERS	277,003.0000	122.000	277,125.0000	
G	GAS METERS	76,750.0000	0.000	76,750,0000	

===== REFUNDED DEPOSIT TOTALS ====

CODE	DESCRIPTION	NUMBER	AMOUNT
200	WATER DEPOSIT	26	2,660.00CR
300	GAS DEPOSIT	13	1,130.00CR
	DEPOSIT TOTALS	39	3,790.00CR

DATES: 10/01/2019 THRU 10/31/2019 BOOK:

----- CUSTOMER CLASS TOTALS ------

CT.7	\SS	CEDU	RATE							
CLA			TABLE	DESCRIPTION	NUMBER	TOTAL NET	FUEL-ADJ	TAVADI D	000031 (03V	
А	GR	100		COMMERCIAL HAND PU	4	137.14	0.00	TAXABLE 22.59	TOTAL TAX 1.86	CONSUMPTION
A	GR	100		COMM 2 YD CONTAINER	3	202.65	0.00	0.00	0.00	
A	GR	100		COMM 3 YD CONTAINER	5	1,472.94	0.00	360.08	29.71	
A	GR			COMM 4 YD CONTAINER	1	130.91	0.00	130.91	10.80	
A	GR			COMM 6 YD CONTAINER	4	1,649.18	0.00	1,649.18	136.06	
A	GR			COMM 8 YD CONTAINER	3	1,312.36	0.00			
A	GR			RESIDENTIAL	2418	51,561.11	0.00	1,084.48	89.47	
A	GR	100		GARBAGE -EXPLICIT	2410	22.59		50,511.11	4,161.24	
A	GR			LOCKING DEVICE	3	22.59	0.00	22.59	1.86	
A	GR			EXTRA POLY CART	421	3,947.52	0.00	0.00	0.00	
л	Gr	100		** CATEGORY TOTAL **		60,457.82	0.00	3,910.68	322.71	
				CATEGORY TOTAL	GIC	00,407.02	0.00	57,691.62	4,753.71	
A	GS	300	A	GAS -A RES INSIDE	1540	19,913.07	3,919.32	23,440.48	351.42	1,026.0000
Α	GS	300	Z	GAS ZERO CHARGE	86	0.00	0.00	0.00	0.00	_,
				** CATEGORY TOTAL **	GS	19,913.07	3,919.32	23,440.48	351.42	1,026.0000
										-,
A	MS	600	-	OTC - GAS	44	180.00	0.00	0.00	0.00	
A	MS	600	GAR	ONE TIME CHARGES -	1	0.00	0.00	0.00	0.00	
A	MS	600		OTC - WATER	10	315.00	0.00	0.00	0.00	
A	MS	700		FUEL FACTOR CONTRACT	1	5.00	0.00	0.00	0.00	
A	MS	700		GAS SERVICE CONTRACT	2	8.93	0.00	0.00	0.00	
A	MS	700		GARBAGE CONTRACT	1	5.00	0.00	0.00	0.00	
A	MS	700	SEW	SEWER CONTRACTS	1	5.00	0.00	0.00	0.00	
A	MS	700	WTR	WATER CONTRACTS	21	753.84	0.00	0.00	0.00	
				** CATEGORY TOTAL **	MŞ	1,272.77	0.00	0.00	0.00	
A	PF	562	¢10	VOLUNTARY PARK FUND	-	10 00	0.00	0.00		
A	PF	562	•		1	10.00	0.00	0.00	0.00	
A	PF	562	• • • • • • •	\$23.00 VOL PARK FUND	1	23.00	0.00	0.00	0.00	
A	PF	563		\$1.00 VOL PARK FUND	14	14.00	0.00	0.00	0.00	
A		563		VOLUNTARY FIRE FUND	1 16	10.00	0.00	0.00	0.00	
A	FF	203	1.0	\$1.00 VOL FIRE FUND		16.00	0.00	0.00	0.00	
				** CATEGORY TOTAL **	FF	73.00	0.00	0.00	0.00	
А	SDF	500	CI	ST & DR FEE-C I	3	92.50	0.00	0.00	0.00	
А	SDF	500	RES	ST & DR FEE - INSIDE	2577	42,546.78	0.00	0.00	0.00	
				** CATEGORY TOTAL **	SDF	42,639.28	0.00	0.00	0.00	
									0.00	
A	SW	400	A	RESIDENTIAL INSIDE	2405	64,230.50	0.00	0.00	0.00	84,403.0000
А	SW	400	L	SEWER -MULTI UNIT	21	11,275.11	0.00	0.00	0.00	17,352.0000
Α	SW	400	SCH	SEWER SURCHARGE	1	1,574.66	0.00	0.00	0.00	
А	SW	401	CIN	UCIF-SEWER-COM IN	1	3.50	0.00	0.00	0.00	
A	SW	401	MU	UCIF-SEWER-MULTI UNI	18	144.00	0.00	0.00	0.00	
A	SW	401	RIN	UCIF-SEWER -RES IN	2430	4,826.59	0.00	0.00	0.00	
				** CATEGORY TOTAL **	SW	82,054.36	0.00	0.00	0.00	101,755.0000
					_		- • - •			200110210000
A		200		WATER -RES INSIDE	2514	115,094.42	0.00	0.00	0.00	162,405.0000
A	WA		-	WATER SEWER METERS	20	1,235.15	0.00	0.00	0.00	1,935.0000
A	WA	200		WATER -ZERO CHG	6	0.00	0.00	0.00	0.00	2.0000
A	WA	202		EXPLICIT WATER	1	0.00	0.00	0.00	0.00	
A	WA	203	1"	UCIF-WATER -1"	18	57.00	0.00	0.00	0.00	

======= CUSTOMER CLASS TOTALS ========

				DESCRIPTION UCIF-WATER -2" UCIF-WATER -3/4" ** CATEGORY TOTAL **	NUMBER 27 2491 WA	TOTAL NET 168.00 4,943.10 121,497.67	FUEL-ADJ 0.00 0.00 0.00	TAXABLE 0.00 0.00 0.00	TOTAL TAX 0.00 0.00 0.00	CONSUMPTION
				** CLASS TOTAL **	A	327,907.97	3,919.32	81,132.10	5,105.13	
АН	GR	100	Α	COMMERCIAL HAND PU	1	22.59	0.00	22.59	1.86	
AH	SDF	7 500	CI	ST & DR FEE-C I	2	37.00	0.00	0.00	0.00	
AH	SW	400	AH	SEWER -AIRPORT HANGA	1	23,59	0.00	0.00	0.00	1.0000
AH	SW	400	AHC	SEWER - AIRPORT	1	39.30	0.00	0.00	0.00	
AH	SW	401	CIN	UCIF-SEWER-COM IN	1	3.50	0.00	0.00	0.00	
AH	SW	401	RIN	UCIF-SEWER -RES IN	1	2.00	0.00	0.00	0.00	
				** CATEGORY TOTAL **	SW	68.39	0.00	0.00	0.00	1.0000
AH	WA	200		WTR -AIRPORT HANGAR	1	14.20	0.00	0.00	0.00	
AH	WA		AHC	WTR -AIRPORT HANGAR	1	32.00	0.00	0.00	0.00	10.0000
AH	WA	203	3/4	UCIF-WATER -3/4"	2	4.00	0.00	0.00	0.00	
				** CATEGORY TOTAL **	WA	50.20	0.00	0.00	0.00	10.0000
				** CLASS TOTAL **	АН	178.18	0.00	22.59	1.86	
в	GR	100	с	RESIDENTIAL	4	84.00	0.00	84.00	6.92	
в	GR	100	PC2	EXTRA POLY CART	1	9.21	0.00	9.21	0.76	
				** CATEGORY TOTAL **	GR	93.21	0.00	93.21	7.68	
В	GS	300	в	GAS -B RES OUTSIDE	2	37.31	3.82	41.13	0.62	1.0000
в	MS	600	W	OTC - WATER	1	45.00	0.00	0.00	0.00	
в	SDF	500	RO	ST & DR-FEE-OUTSIDE	1	15.00	0.00	0.00	0.00	
в	SW	400	в	RESIDENTIAL OUTSIDE	1	44.16	0.00	0.00	0.00	52.0000
в	SW	400	J	RES OUT-SEWER ONLY	1	439.41	0.00	0.00	0.00	1,084.0000
в	SW	401	ROU	UCIF-SEWER -RES OUT	2	7.00	0.00	0.00	0.00	_,
				** CATEGORY TOTAL **	SW	490.57	0.00	0.00	0.00	1,136.0000
в	WA	200	в	WATER - RES OUTSIDE	2	51.96	0.00	0.00	0.00	12.0000
в	WA	200		WATER -ZERO CHG	ĩ	0.00	0.00	0.00	0.00	1,084.0000
В	WA	203		UCIF-WATER -2"	1	6.00	0.00	0.00	0.00	2,001.0000
в	WA	203		UCIF-WATER -3/4"	1	2.00	0.00	0.00	0.00	
-	****		-6-	** CATEGORY TOTAL **	WA	59.96	0.00	0.00	0.00	1,096.0000
				** CLASS TOTAL **	В	741.05	3.82	134.34	8.30	
с	GR	100	A	COMMERCIAL HAND PU	111	3,502.47	0.00	3,297.56	271.68	

BOOK:

======== CUSTOMER CLASS TOTALS =========

CLA			RATE TABLE	DESCRIPTION	NUMBER	TOTAL NET	FUEL-ADJ	TAXABLE	TOTAL TAX	CONSUMPTION
с		100		COMM 2 YD CONTAINER	15		0.00	1,077.60	88.86	CONSUMPTION
č	GR			COMM 3 YD CONTAINER	23	-,	0.00	2,061.36	170.02	
č	GR	100		COMM 4 YD CONTAINER	9		0.00	1,677.48	138.39	
č	GR	100		COMM 6 YD CONTAINER	36		0.00	8,301.07	684.91	
c	GR	100		COMM B YD CONTAINER	31	·	0.00	13,232.08	1,091.58	
Ċ		100		GARBAGE -EXPLICIT	16		0.00	452.37	37.32	
ċ		100		LOCKING DEVICE	22		0.00	149.94	12.39	
_				** CATEGORY TOTAL **		32,216.26	0.00	30,249.46	2,495.15	
						,			2,100120	
С	GS	300	А	GAS -A RES INSIDE	1	48.67	42.02	90.69	1.36	11.0000
C	GS	300	С	GAS -C COM INSIDE	121	5,685.52	4,859.04	10,241.07	844.56	1,272.0000
C	GS	300	Z	GAS ZERO CHARGE	21	0.00	0.00	0.00	0.00	
				** CATEGORY TOTAL **	GS	5,734.19	4,901.06	10,331.76	845.92	1,283.0000
С	MS	600	G	OTC - GAS	2	0.00	0.00	0.00	0.00	
С	MS	600	GAR	ONE TIME CHARGES -	2	109.00	0.00	0.00	0.00	
С	MS	600	GM	OTC - GAS METER	1	0.00	0.00	0.00	0.00	
С	MS	700	SEW	SEWER CONTRACTS	1	57.56	0.00	0.00	0.00	
C	MS	700	WTR	WATER CONTRACTS	1	87.14	0.00	0.00	0.00	
				** CATEGORY TOTAL **	MS	253.70	0.00	0.00	0.00	
С	PF		1.0	\$1.00 VOL PARK FUND	2		0.00	0.00	0.00	
С	PF	563	\$23	VOLUNTARY FIRE FUND	1	23.00	0.00	0.00	0.00	
С	PF	563	1.0	\$1.00 VOL FIRE FUND	2	2.00	0.00	0.00	0.00	
				** CATEGORY TOTAL **	PF	27.00	0.00	0.00	0.00	
-										
C		500		ST & DR FEE-C I	266		0.00	0.00	0.00	
С	SDF	500	IN	ST & DR FEE-I N	1		0.00	0.00	0.00	
				** CATEGORY TOTAL **	SDF	4,942.71	0.00	0.00	0.00	
с	SW	400	С	COMMERCIAL INSIDE	242	16,808.27	0.00	0.00	0.00	23,143.0000
C	SW		SSC	SEWER SURCHARGE	1	•	0.00	0.00	0.00	23,243.0000
c	SW		CIN	UCIF-SEWER-COM IN	242	•	0.00	0.00	0.00	
č	SW	401		UCIF-SEWER -RES IN	1		0.00	0.00	0.00	
-				** CATEGORY TOTAL **	_	19,144.03	0.00	0.00	0.00	23,143.0000
						19,111109	0.00	0.00	0.00	23,213.0000
С	WA	200	С	WATER - COM INSIDE	263	19,745.47	0.00	0.00	0.00	25,551.0000
С	WA	200	S	WATER -SEWER METERS	20	2,787.47	0.00	0.00	0.00	5,103,0000
C	WA	200	х	WATER -ZERO CHG	3	0.00	0.00	0.00	0.00	5.0000
C	WA	203	1"	UCIF-WATER -1"	47	147.00	0.00	0.00	0.00	
С	WA	203	2"	UCIF-WATER -2"	42	264.00	0.00	0.00	0.00	
С	WA	203	3/4	UCIF-WATER -3/4"	186	377.81	0.00	0.00	0.00	
С	WA	203	4 "	UCIF-WATER -4"	1	10.00	0.00	0.00	0.00	
				** CATEGORY TOTAL **	WA	23,331.75	0.00	0.00	0.00	30,659.0000
				** CLASS TOTAL **	C	85,649.64	4,901.06	40,581.22	3,341.07	
D	GS	300	G	GAS -COM OUTSIDE	2	37.31	3,82	41.13	2.77	1.0000
D	GS	300		GAS ZERO CHARGE	1		0.00	0.00	0.00	2.0000
-			-	** CATEGORY TOTAL **	GS	37.31	3.82	41.13	2.77	1,0000
1				anaout tune -	00	26.22	J.U4	37.73	4.11	1.0000

DATES: 10/01/2019 THRU 10/31/2019

BOOK:

======== CUSTOMER CLASS TOTALS =========

CLA	22	SEBA	RATE								
			TABLE	DESCRIPTION	NUME	ER	TOTAL NET	FUEL-ADJ	TAXABLE	TOTAL TAX	CONSUMPTION
D		500		ST & DR FEE-C O		6	8 111.00	0.00	0.00	0.00	CONSERVITION
Ð	SW	400	D	COMMERCIAL OUTSIDE		5	395.05	0.00	0.00	0.00	264.0000
D	SW	401	COU	UCIF-SEWER-COM OUT		5	26.25	0.00	0.00	0.00	
				** CATEGORY TOTAL **	SW		421.30	0.00	0.00	0.00	264.0000
-			-	· · · · · · · · · · · · · · · · · · ·							
D	WA	200		WATER -COM OUTSIDE		6	548.40	0.00	0.00	0.00	408.0000
D	WA	200		WATER -SEWER METERS		1	14.35	0.00	0.00	0.00	
Ð	WA	203	-	UCIF-WATER -1"		1	3.00	0.00	0.00	0.00	
D D	WA	203		UCIF-WATER -2"		4	30.00	0.00	0.00	0.00	
D	WA	203	3/4	UCIF-WATER -3/4" ** CATEGORY TOTAL **	LTB.	1	2.00	0.00	0.00	0.00	
				** CATEGORY TOTAL **	WA		597.75	0.00	0.00	0.00	408.0000
				** CLASS TOTAL **	D		1,167.36	3.82	41.13	2.77	
Е	GR	100	A	COMMERCIAL HAND PU		1	22.59	0.00	22.59	1.86	
Е	GR	100	B2	COMM 2 YD CONTAINER		2	135.10	0.00	67.55	5.57	
Е	GR	100	B6	COMM 6 YD CONTAINER		4	830.07	0.00	662.96	54.70	
				** CATEGORY TOTAL **	GR		987.76	0.00	753.10	62.13	
_											
E	GS	300		GAS -CENTURY ASPHALT		1	3,376.61	8,503.32	0.00	0.00	2,226.0000
E	GS	300		GAS -IND.IN 400-1000		1	1,469.40	1,612.04	3,081.44	254.22	422.0000
E	GS	300		GAS-S.IND.IN 0-399		3	48.90	22.92	71.82	5.93	6.0000
E	GS	300	2	GAS ZERO CHARGE ** CATEGORY TOTAL **	00	1	0.00 4,894.91	0.00 10,138.28	0.00	0.00	0 654 0000
				CALEGORI IOIAL	95		4,054.51	10,130.20	3,153.26	260.15	2,654.0000
Е	SDF	500	IN	ST & DR FEE-I N		7	164.50	0.00	0.00	0.00	
E	SDF	500	INO	ST & DR FEE- I N O		1	23.50	0.00	0.00	0.00	
				** CATEGORY TOTAL **	SDF		188.00	0.00	0.00	0.00	
Е	SW	400	F	INDUSTRIAL INSIDE		5	1,338.82	0.00	0.00	0.00	1,854,0000
E	SW	400		SEWER SURCHARGE		1	750.00	0.00	0.00	0.00	1,004.0000
E	SW	401		UCIF-SEWER-IND IN		5	50.00	0.00	0.00	0.00	
				** CATEGORY TOTAL **	SW	-	2,138.82	0.00	0.00	0.00	1,854.0000
											· · · · · ·
Е	WA	200	E	WATER -IND INSIDE		8	1,837.35	0.00	0.00	0.00	3,111.0000
Е	WA	200	S	WATER -SEWER METERS		2	2,120.02	0.00	0.00	0.00	4,268.0000
E	WA	200		WATER -ZERO CHG		2	0.00	0.00	0.00	0.00	
Е	WA	203		UCIF-WATER -1"		2	6.00	0.00	0.00	0.00	
E	WA	203	2.1	UCIF-WATER -2"		4	36.00	0.00	0.00	0.00	
E	WA	203		UCIF-WATER -3/4"		1	2.00	0.00	0.00	0.00	
Е	WA	203	4"	UCIF-WATER -4"		1	10.00	0.00	0.00	0.00	
				** CATEGORY TOTAL **	WA		4,011.37	0.00	0.00	0.00	7,379.0000
				** CLASS TOTAL **	Е		12,220.86	10,138.28	3,906.36	322.28	
	-						54 				
F	GR	100		COMMERCIAL HAND PU		1	22.59	0.00	22.59	1.86	
F	GR	100	82	COMM 2 YD CONTAINER	G D	1	67.55	0.00	67.55	5.57	
				** CATEGORY TOTAL **	GR		90.14	0.00	90.14	7.43	

======== CUSTOMER CLASS TOTALS ========

CL2	ASS	CEDU	RATE							
			TABLE	DESCRIPTION	NUMBER	TOTAL NET	FUEL-ADJ	TAXABLE	TOTAL TAX	CONSUMPTION
F	GS	300		GAS-IND.OUT 400-1000	1	1,949.14	1,741.92	0.00	0.00	456.0000
F	GS		ATR	GAS -ATMOS TRANSPORT	3	7,613.76	0.00	0.00	0.00	11,536.0000
F	GS		ССН	GAS -COMODITY CHARGE	3	1,153.60	0.00	0.00	0.00	11,536.0000
F	GS		CTR	GAS -CITY TRANSPORT	3	2,076.48	0.00	0.00	0.00	11,536.0000
F	GS	300		GAS -IND OUTSIDE	3	61,825.89	94,671.06	0.00	0.00	
F	GS		FCO	GAS -FUEL COST-GRANT	3	36,569.12	0.00			24,783.0000
F	GS	300		GAS-S.IND.OUT 0-399	3	48.85	3.82	0.00	0.00	11,536.0000
F	GS	300		GAS ZERO CHARGE	2			14.70	0.99	1.0000
t.	65	300	2	** CATEGORY TOTAL **		0.00	0.00	0.00	0.00	
				CATEGORI IOTAL	GS	111,236.84	96,416.80	14.70	0.99	71,384.0000
F	SDF	500	IN	ST & DR FEE-I N	1	23.50	0.00	0.00	0.00	
F	SDF	500	INO	ST & DR FEE- I N O	18	423.00	0.00	0.00	0.00	
				** CATEGORY TOTAL **	SDF	446.50	0.00	0.00	0.00	
F	SW	400		INDUSTRIAL INSIDE	14	6,561.47	0.00	0.00	0.00	10,729.0000
F	SW	400		IND OUT SEWER ONLY	2	13,152.94	0.00	0.00	0.00	17,113.0000
F	SW		SSC	SEWER SURCHARGE	2	56.17	0.00	0.00	0.00	
F	SW		CIN	UCIF-SEWER-COM IN	2	7.00	0.00	0.00	0.00	
F	SW		IIN	UCIF-SEWER-IND IN	12	120.00	0.00	0.00	0.00	
F	SW	401	IOU	UCIF-SEWER-IND OUT	2	30.00	0.00	0.00	0.00	
				** CATEGORY TOTAL **	SW	19,927.58	0.00	0.00	0.00	27,842.0000
F	WA	200	F	WATER -IND OUTSIDE	19	9,867.28	0.00	0.00	0.00	11,827.0000
F	WA	200		WATER -ZERO CHG	2	0.00	0.00	0.00	0.00	*
F	WA	203		UCIF-WATER -1"	4	12.00	0.00	0.00		17,113.0000
F	WA	203	-	UCIF-WATER -2"		48.00	0.00	0.00	0.00	
F	WA	203		UCIF-WATER -3/4"	6	12.00	0.00			
F	WA	203		UCIF-WATER -4"	1	10.00		0.00	0.00	
£	11/5	203	4	** CATEGORY TOTAL **	_		0.00	0.00	0.00	
				CATEGORI TOTAL	WA	9,949.28	0.00	0.00	0.00	28,940.0000
				** CLASS TOTAL **	F	141,650.34	96,416.80	104.84	8.42	
-										
G	GR			COMM 6 YD CONTAINER	1	328.74	0.00	0.00	0.00	
G	GR	100		COMM 8 YD CONTAINER	8	7,551.21	0.00	0.00	0.00	
G	GR	100	LOC	LOCKING DEVICE	2	35.70	0.00	0.00	0.00	
				** CATEGORY TOTAL **	GR	7,915.65	0.00	0.00	0.00	
G	GS	300	с	GAS -C COM INSIDE	1	21.07	11.46	0.00	0.00	3,0000
G	GS	300	E	GAS -E SCHOOLS	6	549.96	542.44	0.00	0.00	142.0000
		500	2	** CATEGORY TOTAL **	GS	571.03	553.90	0.00	0.00	142.0000
					20	3/2.05	555.70	0.00	0.00	142.0000
G	MS	600	G	OTC - GAS	1	0.00	0.00	0.00	0.00	
G	MS	600	GAR	ONE TIME CHARGES -	1	109.00	0.00	0.00	0.00	
				** CATEGORY TOTAL **	MS	109.00	0.00	0.00	0.00	
G	รกศ	500	CT	ST & DR FEE-C I	7	129.50	0.00	0.00	0.00	
3		200		SI E DI FEB-C I	(149.00	0.00	0.00	0.00	
G	SW	400	С	COMMERCIAL INSIDE	7	1,614.19	0.00	0.00	0,00	3,677.0000
G	SW	401	CIN	UCIF-SEWER-COM IN	7	24.50	0.00	0.00	0.00	
				** CATEGORY TOTAL **	SW	1,638.69	0.00	0.00	0.00	3,677.0000
						_,		0100	0.00	5,577.0000

======= CUSTOMER CLASS TOTALS =========

CL			RATE TABLE	DESCRIPTION	NUMB	ER	TOTAL NET	FUEL-ADJ	TAXABLE	TOTAL TAX	CONSUMPTION
G	WA	200	-	WATER -COM INSIDE		8	1,935.02	0.00	0.00	0.00	3,502.0000
G	WA	200		WATER -CITY USEAGE		1	0.00	0.00	0.00	0.00	
G	WA	200	INT	WATER - INTER SCHOOL		1	86.73	0.00	0.00	0.00	177.0000
G	WA	200	NIS	MAIN METER-INT SCHOO		1	119.50	0.00	0.00	0.00	188.0000
G	WA	200	S	WATER -SEWER METERS		2	205.59	0.00	0.00	0.00	361,0000
G	WA	203	1"	UCIF-WATER -1"		1	3.00	0.00	0.00	0.00	
G	WA	203	2"	UCIF-WATER -2"		4	36.00	0.00	0.00	0,00	
G	WA	203	3"	UCIF-WATER -3"		1	8.00	0.00	0.00	0.00	
G	WA	203	4 ^µ	UCIF-WATER -4"		2	20.00	0.00	0.00	0.00	
G	WA	203	6"	UCIF-WATER -6"		1	12.00	0.00	0.00	0.00	
				** CATEGORY TOTAL **	WA		2,425.84	0.00	0.00	0.00	4,228.0000
				** CLASS TOTAL **	G		12,789.71	553.90	0.00	0.00	
н	GR	100	B6	COMM 6 YD CONTAINER		2	1,275.84	0.00	0.00	0.00	
н	GR	100	LOC	LOCKING DEVICE		1	7.14	0.00	0.00	0.00	
				** CATEGORY TOTAL **	GR		1,282.98	0.00	0.00	0.00	
Н	GS	300	с	GAS -C COM INSIDE		2	494.09	523.34	0.00	0.00	137.0000
Н	SDF	500	CI	ST & DR FEE-C I		4	74.00	0.00	0.00	0.00	
н	SW	400	С	COMMERCIAL INSIDE		4	594.28	0.00	0,00	0.00	1,257.0000
н	SW	401	CIN	UCIF-SEWER-COM IN		4	14.00	0.00	0.00	0.00	1,257.0000
				** CATEGORY TOTAL **	SW		608.28	0.00	0.00	0.00	1,257.0000
н	WA	200	с	WATER -COM INSIDE		4	725,45	0.00	0.00	0.00	1,257.0000
н	WA	200		WATER -SEWER METERS		1	212.31	0.00	0.00	0.00	404.0000
Н	WA	203		UCIF-WATER -1"		2	6,00	0.00	0.00	0.00	404.0000
H	WA	203		UCIF-WATER -2"		2	12.00	0.00	0.00	0.00	
н	WA	203	3/4	UCIF-WATER -3/4"		1	2.00	0.00	0.00	0.00	
			-, -	** CATEGORY TOTAL **	WA	-	957.76	0.00	0.00	0.00	1,661.0000
				** CLASS TOTAL **	н		3,417.11	523.34	0.00	0.00	
J	GS	300	CIT	GAS -CITY USEAGE		9	0.00	0.00	0.00	0.00	8.0000
J	WA	200	CIT	WATER -CITY USEAGE	5	50	0.00	0.00	0.00	0.00	33,571.0000
				** CLASS TOTAL **	J		0.00	0.00	0.00	0.00	
к	GR	100	BS	COMM 8 YD CONTAINER		3	2,307.96	0.00	2,307.96	190.40	
К		100		LOCKING DEVICE		1	7.14	0.00	7.14	0.59	
			-	** CATEGORY TOTAL **	GR	_	2,315.10	0.00	2,315.10	190.99	
К	GS	300	A	GAS -A RES INSIDE		3	415.11	424.02	839.13	12.59	111.0000

11/01/2019 10:08 AM DATES: 10/01/2019 THRU 10/31/2019 BOOK:

----- CUSTOMER CLASS TOTALS ------

CLASS	SERV	RATE							
CAT	CODE	TABLE	DESCRIPTION	NUMBER	TOTAL NET	FUEL-ADJ	TAXABLE	TOTAL TAX	CONSUMPTION
K SI	F 500	RES	ST & DR FEE - INSIDE	3	े 45.00	0.00	0.00	0.00	
K Sk	400	L	SEWER -MULTI UNIT	3	1,230.86	0.00	0.00	0.00	4,709.0000
K Sk	401	MU	UCIF-SEWER-MULTI UNI	3	24.00	0.00	0.00	0.00	
			** CATEGORY TOTAL **	SW	1,254.86	0.00	0.00	0.00	4,709.0000
K WA	200	к	WATER -NURSING HOME	3	2,350.46	0.00	0.00	0.00	4,709.0000
K WA	200	S	WATER -SEWER METERS	1	14.35	0.00	0.00	0.00	
K WZ	203	2"	UCIF-WATER -2"	3	24.00	0.00	0.00	0.00	
			** CATEGORY TOTAL **	AW	2,388.81	0.00	0.00	0.00	4,709.0000
			** CLASS TOTAL **	к	6,418.88	424.02	3,154.23	203.58	
			** GRAND TOTALS **		592,141.10	116,884.36	129,076.81	8,993.41	

COMPANY :	9 10:09 AM 999 - POOL 0-100.01 All All All		IN BANK-CS	В	CHECK RECONCILIATION REGISTER	CHECK DA CLEAR DA STATEMEN VOIDED D AMOUNT: CHECK NU	TE: T: ATE:	0/00/0 0/00/0 0/00/0 0.00	PAGE: 1 019 THRU 10/31/2019 000 THRU 99/99/9999 000 THRU 99/99/9999 000 THRU 99/99/9999 THRU 999,999,999.99 000 THRU 999999
ACCO	UNT	DATE	TYPE	NUMBER	DESCRIPTION	AMOUNT	STATUS	FOLIO	CLEAR DATE
					1 C				
CHECK :									
	0.01	10/04/2019			ALEXIS BELL	820.00CR	POSTED		
	0.01	10/04/2019			BAYLOR LUMBER & BLDG.CO., INC		POSTED		10/17/2019
	0.01	10/04/2019		013315	CHRISTODHER CREEKS	1 900 00CP	POSTED		10/08/2019
	0.01	10/04/2019		013316	CHRISTOPHER CREEKS BURKE ASSET PARTNERSHIP, LTD.	1,500.00CK	POSTED	A	10/11/2019
	0.01	10/04/2019		013317	ENDTH NETWODYC INC	2,300.93CK	POSTED		
	0.01	10/04/2019		013317	EARTH NETWORKS, INC. ENVIRONMENTAL SYSTEMS RESEARCH GALLS, LLC GT DISTRIBUTORS, INC	1,500.00CK	POSTED	A	10/16/2019
	0.01	10/04/2019		013310	CALLS ILC	3,793.25CK	POSTED	A	10/16/2019
	0.01	10/04/2019		013319	CT DISTRIBUTORS INC	1/3.35CK		A	10/16/2019
	0.01	10/04/2019		013320	TINICE LIPENEY CUILD	105.30CR	POSTED	A	10/18/2019
	0.01	10/04/2019		013321	JUNIOR LIBRARY GUILD KIONNA VAUGHN LAURA DIAZ MARIA MUNOZ	109.83CR	OUTSTN		0/00/0000
	0.01	10/04/2019		013322	LAURA DIAZ	150.00CR	POSTED	A	10/24/2019
	0.01	10/04/2019		013323	LAUKA DIAZ	300.00CR	POSTED	A	10/21/2019
		· · · · · ·		013324	MARIA MUNUZ	100.00CR	POSTED	A	10/18/2019
	0.01	10/04/2019		013325	MUCKEARI, VESELKA, BRAGG&ALLEN, P	184.04CR	POSTED	A	10/11/2019
	0.01	10/04/2019		013326	MARIA MONOZ MCCREARY, VESELKA, BRAGG&ALLEN, P MIKE MIZE MIMI STRODE LOUIS J. ORLANDO OVERDRIVE, INC. TIARA HENDERSON	61.00CR	POSTED	A	10/09/2019
	0.01	10/04/2019		013327	MIMI STRODE	100.00CR	OUTSTN		0/00/0000
	0.01	10/04/2019		013328	LOUIS J. ORLANDO	390.DUCR	POSTED	A	10/16/2019
	0.01	10/04/2019		013329	OVERDRIVE, INC.	1,500.00CR	POSTED	A	10/17/2019
	0.01	10/04/2019		013330	TIARA HENDERSON	100.00CR	POSTED	A	10/17/2019
	0.01	10/04/2019		013331	TURNA HENDERSON TURNER, PIERCE & FULTZ, INC. TX MUNICIPAL CTS. EDUCATION CE WEX BANK JONATHAN SOSEBEE ADCOMP SYSTEMS, INC BRAZOS CO.HEALTH DISTRICT BRENDA RODRIGUEZ CENTURY ASPHALT	1,419.63CR	POSTED	A	10/18/2019
	0.01	10/04/2019		013332	TX MUNICIPAL CTS. EDUCATION CE	400.00CR	POSTED	A	10/30/2019
	0.01	10/04/2019		013333	WEX BANK	7,343.83CR	POSTED	A	10/17/2019
	0.01	10/08/2019		013334	JONATHAN SOSEBEE	67.10CR	POSTED	A	10/10/2019
	0.01	10/09/2019		013335	ADCOMP SYSTEMS, INC	361.25CR	POSTED	A	10/18/2019
	0.01	10/09/2019		013336	BRAZOS CO.HEALTH DISTRICT	180.00CR	POSTED	A	10/22/2019
	0.01	10/09/2019		013337	BRENDA RODRIGUEZ	150.00CR	POSTED	A	10/31/2019
	0.01	10/09/2019		013338	CENTURY ASPHALT	1,932.70CR	POSTED	A	10/18/2019
	0.01	10/09/2019		013339	CINTAS CORPORATION #619 DEALERS ELECTRICAL SUPPLY CO. DEAN LEWIS	1,200.49CR	POSTED	A	10/28/2019
	0.01	10/09/2019		013340	DEALERS ELECTRICAL SUPPLY CO.	869.70CR	POSTED	A	10/18/2019
	0.01	10/09/2019		013341	DEAN LEWIS	150.00CR	POSTED	A	10/14/2019
0-10	0.01	10/09/2019		013342	DEAN LEWIS DXI INDUSTRIES, INC. ENTERGY TEXAS, INC VOID CHECK VOID CHECK	2,089.75CR	POSTED	A	10/18/2019
	0.01	10/09/2019		013343	ENTERGY TEXAS, INC	14,075.10CR	POSTED	A	10/21/2019
0-10	0.01	10/09/2019		013344	VOID CHECK	0.00	POSTED	A	10/09/2019
	0.01	10/09/2019		013345	VOID CHECK	0.00	POSTED	A	10/09/2019
0-10	0.01	10/09/2019	CHECK	013346	GRIMES COUNTY HEALTH GERALD D. SECHELSKI HYDRAULIC WORKS, INC.	5,500.00CR	POSTED	A	10/17/2019
0-10	0.01	10/09/2019	CHECK	013347	GERALD D. SECHELSKI	219.00CR	POSTED	Α	10/21/2019
0-10	0.01	10/09/2019	CHECK	013348	HYDRAULIC WORKS, INC.	508.17CR	POSTED	A	10/25/2019
0-10	0.01	10/09/2019	CHECK	013349	HYDROPRO SOLUTIONS, LLC	4,730.35CR	POSTED	A	10/18/2019
0-10	0.01	10/09/2019	CHECK	013350	ZIMA CORPORATION	3,477.12CR	POSTED	A	10/23/2019
	0.01	10/09/2019			LATOYA WESLEY	30.00CR	POSTED	A	10/23/2019
0-10	0.01	10/09/2019		013352	CARY L. BOVEY	9,590.53CR	POSTED	A	10/18/2019
0-10	0.01	10/09/2019	CHECK	013353	MARK RAWLS	53.00CR	POSTED	A	10/28/2019
0-10	0.01	10/09/2019	CHECK	013354	MCCREARY, VESELKA, BRAGG&ALLEN, P	346.09CR	POSTED	A	10/23/2019
0-10	0.01	10/09/2019	CHECK	013355	MERCER CONTROLS INC.	1,925.00CR	POSTED	A	10/22/2019
0-10	0.01	10/09/2019	CHECK	013356	MIRIAM BUSTOS	150.00CR	POSTED	A	10/22/2019

ACCOUNT: TYPE: STATUS:	999 - POOL 0-100.01 All All All	CASH :	IN BANK-CS	В	CHECK RECONCILIATION REGISTER	CHECK DA CLEAR DA STATEMEN VOIDED D AMOUNT: CHECK NU	TE: T: ATE: MBER:	0/00/0 0/00/0 0/00/0 0.00	PAGE: 2 2019 THRU 10/31/2019 0000 THRU 99/99/9999 0000 THRU 99/99/9999 0000 THRU 99/99/9999 THRU 999,999,999.99 0000 THRU 999999
ACCOU	JNT	DATE	TYPE	NUMBER	DESCRIPTION	AMOUNT	STATUS	FOLIO	CLEAR DATE
CHECK :									
0-100		10/09/2019	CHECK	013357	MSC INDUSTRIAL SUPPLY CO. NANCY TOVAR NATIONAL FIRE PROTECTION ASSOC NAVASOTA EXAMINER NAVASOTA PUBLIC LIBRARY PINNACLE PUMPING SERVICES, LLC QUILL CORPORATION RAILPROS FIELD SERVICES, INC. REPUBLIC SERVICES #473 SAM'S CLUB SPINKS PLUMBING & MECHANICAL, STERLING CHEVROLET BUICK GMC, SUDDENLINK COMMUNICATIONS THE MANAGEMENT CONNECTION, INC TRACTOR SUPPLY CREDIT PLAN VERIZON BUSINESS ASCO BEARD-NAVASOTA VETERINARY HOSP	299 52CP	POSTED		10/18/2019
0-100		10/09/2019	CHECK	013358	NANCY TOVAR	100 00CP	POSTED		10/21/2019
0-100		10/09/2019	CHECK	013359	NATIONAL FIRE PROTECTION ASSOC	2 537 7300	POSTED	A	10/21/2019
0-100		10/09/2019	CHECK	013360	NAVASOTA FXAMINER	1 741 50CP	POSTED	Â	10/17/2019
0-100		10/09/2019	CHECK	013361	NAVASOTA PUBLIC LIBRARY	107 8900	POSTED	A	10/17/2019
0-100		10/09/2019	CHECK	013362	PINNACLE PIMPING SERVICES LLC	1 337 5ACP	POSTED	A	10/21/2019
0-100		10/09/2019	CHECK	013363	OUTLL COPPORATION	A15 6600	POSTED	A	10/22/2019
0-100		10/09/2019	CHECK	013364	RATIPROS FIFLD SERVICES INC	1 262 00CP	POSTED	A	10/18/2019
0-100		10/09/2019	CHECK	013365	REPUBLIC SERVICES #473	79 343 12CP	POSTED	A	10/21/2019
0-100		10/09/2019	CHECK	013366	SAM'S CLUB	45 00CD	POSTED	A	10/18/2019
0-100		10/09/2019	CHECK	013367	SPINKS PLIMBING & MECHANICAL	100 0000	POSTED	A	10/30/2019
0-100		10/09/2019	CHECK	013368	STERLING CHEVROLET BUICK GMC	95 95CD	POSTED	A	10/21/2019
0-100		10/09/2019	CHECK	013369	SUDDENLINK COMMUNICATIONS	35.85CK	POSTED	A	
0-100		10/09/2019	CHECK	013370	THE MANAGEMENT CONNECTION INC.	1 645 ADCR	POSTED		10/18/2019
0-100		10/09/2019	CHECK	013371	TRACTOR SUDDLY OPENIT DLAN	1,045.00CK	POSTED	A	10/18/2019
0-100		10/09/2019	CHECK	013372	VERIZON BUCINECC	55.10CK	POSTED	A	10/22/2019
0-100		10/18/2019	CHECK	013373	ACCO	362 00CR	POSIED	A	10/21/2019
0-100		10/18/2019	CHECK	013374	BEARD-NAVASOTA VETERINARY HOSP BLUEBONNET GROUND WATER BRAD MOLITOR BRINSON BENEFITS INC BUNNY'S SCHOOL FURNISHINGS, IN BVSWMA INC	100 00CR	POSTED	A	10/30/2019
0-100		10/18/2019		013375	BLUEBONNET COOMD WATER	1 600.00CR		A	10/31/2019
0-100		10/18/2019			BRAD MOLITOR	1,022.89CK	POSTED	A	10/29/2019
0-100		10/18/2019	CUECK	012277	BRAD MONITOR BRINCON DENERITO INC	76.26CR	OUTSTNL		0/00/0000
0-100		10/18/2019	CHECK	013378	BIDARY C CCUOOL SUBNICUTNCC IN	350.00CR	POSTED	A	10/30/2019
0-100		10/18/2019	CHECK	013378	BUCHNA THO	450.00CK	POSTED	A	10/25/2019
0-100		10/18/2019	CHECK	013379	CEC	326.37CR	POSTED	A	10/30/2019
0-100		10/18/2019	CHECK	013380	CUADADDAL LADODATODIEC INC	58,410.00CR	POSTED	A	10/31/2019
0-100		10/18/2019	CUECK	013301	CHAPARAL LABORATORIES, INC.	1,587.50CR	POSTED	A	10/31/2019
0-100		10/18/2019	CHECK	013302	CORE C MAIN ID	50.00CR	POSTED	A	10/29/2019
0-100		10/18/2019	CHECK	013383	COVE & PAIN, Dr COVETAL REDNAMDRY	243.40CR	POSTED	A	10/30/2019
0-100		10/18/2019	CHECK	013384	CTIC INC	150.00CR	POSTED	A	10/30/2019
0-100		10/18/2019	CHECK	013385	DEBEK ODENCE	450.00CR	POSTED	A	10/31/2019
0-100		10/18/2019	CHECK	013397	DECENTERAL STORES	3,000.00CR	OUTSTNE		0/00/0000
0-100		10/18/2019	CHECK	013389	DYT INDUSTRIES INC	130.00CR	OUTSTNE		0/00/0000
0-100		10/18/2019	CHECK	013389	ENTEDRY TEXAS INC	14 005 61CB	POSTED POSTED	A	10/29/2019
0-100		10/18/2019	CHECK	013390	VOID CUECK	14,965.01CK	POSTED	A	10/30/2019
0-100		10/18/2019	CHECK	013301	FACTORDU CUDDLY THO	122 5000	POSIED	A	10/18/2019
0-100		10/18/2019	CHECK	013392	FERGUSON WATERWORKS #1105	105 00CR	POSTED	A	10/30/2019
0-100		10/18/2019	CHECK	013393	FTN FINANCIAL	175 00CR	POSTED	A	10/28/2019
0-100		10/18/2019	CHECK	013394	GERALD D SECHELSKT	1/5.00CK	OUTSTNL		0/00/0000
0-100		10/18/2019	CHECK	013395	GREEN TEAMS, INC	101 100CK	OUTSTNL		0/00/0000
0-100		10/18/2019	CHECK	013396	GT DISTRIBUTORS INC	100 9000	POSTED	A	0/00/0000
0-100		10/18/2019	CHECK	013397	JARVIS TIRE AND WHEEL LLC	SEA DOOD	OUTSTNE		10/31/2019
0-100		10/18/2019	CHECK	013398	JOSH FULTZ	534.00CK	POSTED		0/00/0000
0-100		10/18/2019	CHECK	013399	LANCE DISTRIBUTING CO INC	SULUUCK	OUTSTND	A	10/30/2019
0-100		10/18/2019	CHECK	013400	LIVE OAK PET SERVICES INC	70 00CK	OUTSTNL		0/00/0000
0 100		_0, _0, uoij		272300	BUNNY'S SCHOOL FURNISHINGS, IN BUNNY'S SCHOOL FURNISHINGS, IN BVSWMA INC. CEC CHAPARRAL LABORATORIES, INC. CHI ST. JOSEPH HEALTH REGIONAL CORE & MAIN, LP CRYSTAL FERNANDEZ CTLS, INC DEREK SPENCE DPS GENERAL STORES DXI INDUSTRIES, INC. ENTERGY TEXAS, INC VOID CHECK FASTSERV SUPPLY, INC. FERGUSON WATERWORKS #1105 FTN FINANCIAL GERALD D. SECHELSKI GREEN TEAMS, INC. GT DISTRIBUTORS, INC JARVIS TIRE AND WHEEL, LLC JOSH FULTZ LANGE DISTRIBUTING CO. INC. LIVE OAK PET SERVICES, INC	70.00CK	OUISIND	, A	0/00/0000

11/01/2019 10:09 A COMPANY: 999 - PO ACCOUNT: 0-100.01 TYPE: All STATUS: All FOLIO: All	APANY: 999 - POOLED CASH COUNT: 0-100.01 CASH IN BANK-CS PE: All ATUS: All LIO: All			CHECK RECONCILIATION REGISTER	CHECK DA CLEAR DA STATEMEN VOIDED D AMOUNT: CHECK NU	TE: T: ATE:	PAGE: 3 10/01/2019 THRU 10/31/2019 0/00/0000 THRU 99/99/9999 0/00/0000 THRU 99/99/9999 0/00/0000 THRU 99/99/9999 0.00 THRU 999,999,999.99 000000 THRU 999999		
ACCOUNT	DATE	TYPE	NUMBER	DESCRIPTION	AMOUNT	STATUS	FOLIO	CLEAR DATE	
CHECK :									
0-100.01	10/18/2019	CHECK	013401	LONE STAR EMERGENCY GROUP	2,035.00CR	POSTED	A	10/30/2019	
0-100.01	10/18/2019	CHECK	013402	LONESTAR FREIGHTLINER GROUP LL	160,407.00CR	POSTED	A	10/23/2019	
0-100.01	10/18/2019	CHECK	013403	MOLLY BARRIENTOS	150.00CR	POSTED	A	10/31/2019	
0-100.01	10/18/2019	CHECK	013404	NAPA AUTO PARTS	20.59CR	POSTED	A	10/30/2019	
0-100.01	10/18/2019	CHECK	013405	NATIONAL FIRE PROTECTION ASSOC	175.00CR	POSTED	A	10/30/2019	
0-100.01	10/18/2019	CHECK	013406	NAVASOTA LP GAS CO. INC	2.02CR	OUTSTNE	A (0/00/0000	
0-100.01	10/18/2019	CHECK	013407	OMNIBASE SERVICES OF TEXAS , L	102.00CR	POSTED	A	10/31/2019	
0-100.01	10/18/2019	CHECK	013408	PARADIGM ALLIANCE, INC.	4,701.89CR	POSTED	A	10/30/2019	
0-100.01	10/18/2019	CHECK	013409	QUILL CORPORATION	597.34CR	OUTSTNE	A (0/00/0000	
0-100.01	10/18/2019	CHECK	013410	RAILPROS FIELD SERVICES, INC.	7,844.00CR	POSTED	A	10/28/2019	
0-100.01	10/18/2019	CHECK	013411	TCEQ	35.00CR	OUTSTNE	A (0/00/0000	
0-100.01	10/18/2019	CHECK	013412	TEXAS DOWNTOWN ASSOCIATION	385.00CR	OUTSTNE	A (0/00/0000	
0-100.01	10/18/2019	CHECK	013413	TEXAS EXCAVATION SAFETY	101.65CR	POSTED	A	10/30/2019	
0-100.01	10/18/2019	CHECK	013414	THE 100 CLUB INC.	150.00CR	OUTSTNE	A (0/00/0000	
0-100.01	10/18/2019	CHECK	013415	THE EAGLE	32.07CR	POSTED	A	10/30/2019	
0-100.01	10/18/2019	CHECK	013416	TELVA KESLER	551.94CR	POSTED	A	10/31/2019	
0-100.01	10/18/2019	CHECK	013417	TML INTERGOVERNMENTAL	183,521.66CR	POSTED	A	10/30/2019	
0-100.01	10/18/2019	CHECK	013418	TYLER TECHNOLOGIES, INC.	309.08CR	POSTED	А	10/28/2019	
0-100.01	10/18/2019	CHECK	013419	XEROX BUSINESS SOLUTIONS SW	57.20CR	POSTED	А	10/29/2019	
0-100.01	10/18/2019	CHECK	013420	XEROX FINANCIAL SERVICES, LLC	258.00CR	POSTED	А	10/29/2019	
0-100.01	10/22/2019	CHECK	013421	AMANDA THOMPSON	150.00CR	POSTED	A	10/25/2019	
0-100.01	10/22/2019	CHECK	013422	ARTS COUNCIL OF BRAZOS VALLEY	28,800,00CR	OUTSTNE		0/00/0000	
0-100.01	10/22/2019	CHECK	013423	BCS STARTER & ALTERNATOR SERVI	219.95CR	OUTSTNE		0/00/0000	
0-100.01	10/22/2019	CHECK	013424	CEC	6.815 67CR	POSTED	A	10/31/2019	
0-100.01	10/22/2019	CHECK	013425	CITIBANK, N.A	4 568 79CR	POSTED	A	10/30/2019	
0-100.01	10/22/2019	CHECK	013426	DANIEL MABLE	120 0000	POSTED	Ā	10/29/2019	
0-100.01	10/22/2019	CHECK	013427	ENTERGY TEXAS, INC	69 83CR	POSTED	A	10/29/2019	
0-100.01	10/22/2019	CHECK	013428	GT DISTRIBUTORS, INC	523 85CR	POSTED	A	10/31/2019	
0-100.01	10/22/2019	CHECK	013429	JENNIFER REVNA	85 40CP	POSTED	A	10/25/2019	
0-100.01	10/22/2019	CHECK	013430	JOE MCGINTY	150 0000	OUTSTNE		0/00/0000	
0-100.01	10/22/2019	CHECK	013431	LANCE HALL	129 1000	POSTED	A	10/28/2019	
0-100.01	10/22/2019	CHECK	013432	MARTA MURILIO	100 0000	OUTSTNE		0/00/0000	
0-100.01	10/22/2019	CHECK	013432	OPETLLY MITO ENTERDITIES ILC	100.00CR	POSTED	A		
0-100.01	10/22/2019	CURCK	013433	CONTRACTO ENTERPRISES, DEC	5 057.21CK	POSIED		10/30/2019	
0-100.01	10/22/2019	CHECK	013434	TOTATTY HEADS	0,050.00CR	POSTED	A	10/29/2019	
0-100.01	10/22/2019	CHECK	013435	TRINITI READS	1,050.00CR	OUTSTND		0/00/0000	
0-100.01	10/22/2019	CHECK	013430	VERTZON WIRDLESS, INC.	309.08CR	POSTED	A	10/29/2019	
0-100.01	10/22/2019	CHECK	013437	VERIGON WIRELESS	2,790.95CK	POSTED	A	10/29/2019	
		CHECK	013438	WALKER PARTNERS	2,000.00CR	POSTED	A	10/29/2019	
0-100.01	10/28/2019	CHECK CURCE	013439	LONE STAR EMERGENCY GROUP LONESTAR FREIGHTLINER GROUP LL MOLLY BARRIENTOS NAPA AUTO PARTS NATIONAL FIRE PROTECTION ASSOC NAVASOTA LP GAS CO. INC OMNIBASE SERVICES OF TEXAS , L PARADIGM ALLIANCE, INC. QUILL CORPORATION RAILPROS FIELD SERVICES, INC. TCEQ TEXAS DOWNTOWN ASSOCIATION TEXAS EXCAVATION SAFETY THE 100 CLUB INC. THE EAGLE TELVA KESLER TML INTERGOVERNMENTAL TYLER TECHNOLOGIES, INC. XEROX BUSINESS SOLUTIONS SW XEROX FINANCIAL SERVICES, LLC AMANDA THOMPSON ARTS COUNCIL OF BRAZOS VALLEY BCS STARTER & ALTERNATOR SERVI CEC CITIBANK, N.A DANIEL MABLE ENTERGY TEXAS, INC GT DISTRIBUTORS, INC JENNIFER REYNA JOE MCGINTY LANCE HALL MARIA MURILLO O'REILLY AUTO ENTERPRISES, LLC SOUTH CENTRAL VETERINARY TRINITY HEADS TYLER TECHNOLOGIES, INC. VERIZON WIRELESS WALKER PARTNERS AGGIELAND GOLF CARS CENTURY ASPHALT CFORCE BOTTLING COMPANY, LLC COASTAL PUMP SERVICES, INC.	92.45CR	OUTSTND		0/00/0000	
0-100.01	10/28/2019	CHECK	013440	CENTURY ASPHALT	2,107.49CR	OUTSTND		0/00/0000	
0-100.01	10/28/2019	CHECK	013441	CFORCE BOTTLING COMPANY, LLC	1,665.00CR	OUTSTND		0/00/0000	
0-100.01	10/28/2019	CHECK	013442	COASTAL PUMP SERVICES, INC.	1,916.00CR	OUTSTND		0/00/0000	
0-100.01	10/28/2019	CHECK	013443	CORE & MAIN, LP	335.00CR	OUTSTND		0/00/0000	
0-100.01	10/28/2019	CHECK	013444	CENTORY ASPHALT CFORCE BOTTLING COMPANY, LLC COASTAL PUMP SERVICES, INC. CORE & MAIN, LP DIAMONETTE BOOSTER CLUB	96.00CR	OUTSTND	A	0/00/0000	

ACCOUNT: 0-100.01 CASH TYPE: All STATUS: All FOLIO: All		IN BANK-CS		CHECK RECONCILIATION REGISTER	CHECK DA CLEAR DA STATEMEN VOIDED D AMOUNT: CHECK NU	TE: T: ATE:	0/00/0000 THRU 99/99/9999 0.00 THRU 999,999,999.99 000000 THRU 999999		
ACCOUNT	DATE	TYPE	NUMBER	DESCRIPTION	AMOUNT	STATUS	FOLIO	CLEAR DATE	
CHECK :									
0-100.01		oupov	013445		1 300 0000				
0-100.01	10/28/2019	CHECK	013445	DAI INDUSTRIES, INC.	1,399.25CR	OUTSTN		0/00/0000	
0-100.01	10/28/2019	CHECK	013440	GLENN FOQUA, INC.	1,106.83CK	OUTSTN		0/00/0000	
0-100.01	10/28/2019	CHECK	013447	TNDUCTRIAL DISDOCAL SUDDLY CO	4,800.00CK	OUTSTN		0/00/0000	
0-100.01	10/28/2019	CHECK	013448	INDUSIRIAL DISPUSAL SUPPLI CO.	1,227.95CR	OUTSTN		0/00/0000	
0-100.01	10/28/2019	CHECK	013449	VEN ENCINEEDS	400.04CK	OUTSTN		0/00/0000	
0-100.01	10/28/2019	CHECK	013450	DXI INDUSTRIES, INC. GLENN FUQUA, INC. HEATH CONSULTANTS ,INC. INDUSTRIAL DISPOSAL SUPPLY CO. JONES & CARTER, INC. KSA ENGINEERS LAW ENFORCEMENT SYSTEMS MADOLE EQUIPMENT RENTAL & SALE MID-SOUTH SYNERGY PALOMARES CONSTRUCTION INC QUILL CORPORATION HD SUPPLY FACILITIES MAINTENAN WAL-MART COMMUNITY/SYNCB	870.00CR	OUTSIN		0/00/0000	
0-100.01	10/28/2019	CHECK	013451	MADOLE FOULDMENT DENTAL COLE	192.00CR	OUTSIN		0/00/0000	
0-100.01	10/28/2019	CHECK	013452	MID-COUPU CANEBCA	105.0VCR	OUTSTN		0/00/0000	
0-100.01	10/28/2019	CHECK	013455	DALONADES CONSTRUCTION INC	16 503 00CR	OUTSIN		0/00/0000	
0-100.01	10/28/2019	CHECK	013454	OUTLL CORPORATION	10,503.00CR	OUTSTN		0/00/0000 0/00/0000	
0-100.01	10/28/2019	СНЕСК	013456	HD SHDDLY FACILITIES MAINTENAN	971 13CD	OUTSTN			
0-100.01	10/28/2019	CHECK	013457	WAL-MART COMMUNITY/SYNCB	127.55CR	OUTSTN		0/00/0000 0/00/0000	
0 200102	10/00/0012	CILBOIC	01010,	and Part Consontripoined	147.0000	OUTSTIN		0/00/0000	
DEPOSIT:									
0-100.01	10/01/2019			DATLY PAYMENT POSTING	1.506.21	POSTED	υ	10/08/2019	
0-100.01	10/01/2019		000001	DATLY PAYMENT POSTING - ADJ	206 7607	POSTED	_	10/16/2019	
0-100.01	10/01/2019		000002	DAILY PAYMENT POSTING	123 42	POSTED	Ū	10/16/2019	
0-100.01	10/01/2019		000003	DAILY PAYMENT POSTING DAILY PAYMENT POSTING - ADJ DAILY PAYMENT POSTING - ADJ DAILY CASH POSTING 10/01/2019 adcom cust fee 100119 adcom cust fee 100119 adcom cust fee 100119 adcom cust fee 100119 adcom cust fee 100119 MIDSOUTH 3RD QRT FRANCHISE ONLINE PAYMENT 10/02/2019 CASH RECEIPTS DAILY CASH POSTING 10/02/2019	25.280.59	POSTED	č	10/02/2019	
0-100.01	10/01/2019		000004	adcom cust fee 100119	1 25	POSTED	G	10/02/2019	
0-100.01	10/01/2019		000005	adcom cust fee 100119	1.25	POSTED	G	10/02/2019	
0-100.01	10/01/2019		000006	adcom cust fee 100119	1.25	POSTED	G	10/02/2019	
0-100.01	10/01/2019		000007	adcom cust fee 100119	1.25	POSTED	Ğ	10/03/2019	
0-100.01	10/01/2019		800000	adcom cust fee 100119	1.25	POSTED	Ğ	10/03/2019	
0-100.01	10/01/2019		000009	MIDSOUTH 3RD ORT FRANCHISE	9.042.42CR	POSTED	G	10/29/2019	
0-100.01	10/02/2019	DEPOSTT		ONLINE PAYMENT 10/02/2019	4,867.69	POSTED	č	10/02/2019	
0-100.01	10/02/2019	DEPOSIT	000001	CASH RECEIPTS	80.00	POSTED	G	10/03/2019	
0-100.01	10/02/2019	DEPOSIT	000002	DAILY CASH POSTING 10/02/2019	6,897.79	POSTED	c	10/04/2019	
0-100.01	10/02/2019	DEPOSIT	000003	dep 100219	56.25	POSTED	G	10/04/2019	
0-100.01	10/02/2019	DEPOSIT	000004	permit cc 100219	53.00	POSTED	G	10/04/2019	
0-100.01	10/02/2019	DEPOSIT	000005	adcom csut fee 100219	1.25	POSTED	G	10/08/2019	
0-100.01	10/02/2019	DEPOSIT	000006	adcom csut fee 100219	1.25	POSTED	G	10/08/2019	
0-100.01	10/02/2019	DEPOSIT	000007	adcom csut fee 100219	1.25	POSTED	G	10/04/2019	
0-100.01	10/02/2019	DEPOSIT	800000	adcom csut fee 100219	1.25	POSTED	G	10/04/2019	
0-100.01	10/03/2019	DEPOSIT		ONLINE PAYMENT 10/03/2019	2,347.99	POSTED	с	10/04/2019	
0-100.01	10/03/2019	DEPOSIT	000001	CASH RECEIPTS	2,069.00	POSTED	G	10/07/2019	
0-100.01	10/03/2019	DEPOSIT	000002	permit cc 100319	249.00	POSTED	G	10/07/2019	
0-100.01	10/03/2019	DEPOSIT	000003	adcom cust fee 100319	1.25	POSTED	G	10/04/2019	
0-100.01	10/03/2019	DEPOSIT	000004	adcom cust fee 100319	1.25	POSTED	G	10/04/2019	
0-100.01	10/03/2019	DEPOSIT	000005	adcom cust fee 100319	1.25	POSTED	G	10/07/2019	
0-100.01	10/03/2019	DEPOSIT	000006	adcom cust fee 100319	1.25	POSTED	G	10/07/2019	
0-100.01	10/04/2019	DEPOSIT		TBB 0320 DEPOSITS	14,750.00CR	POSTED	G	10/07/2019	
0-100.01	10/04/2019	DEPOSIT	000001	DAILY CASH POSTING 10/04/2019	8,681.38	POSTED	C	10/07/2019	
0-100.01	10/04/2019	DEPOSIT	000002	CASH RECEIPTS DAILY CASH POSTING 10/02/2019 dep 100219 permit cc 100219 adcom csut fee 100219 adcom csut fee 100219 adcom csut fee 100219 oNLINE PAYMENT 10/03/2019 CASH RECEIPTS permit cc 100319 adcom cust fee 100319	3,083.39	POSTED	C	10/07/2019	
								-	

11/01/2019 10:09 A			CHECK RECONCILIATION REGISTER				PAGE: 5
COMPANY: 999 - PO				CHECK DAT			019 THRU 10/31/2019
ACCOUNT: 0-100.01	CASH IN BAN	K-CSB		CLEAR DAT)000 THRU 99/99/9999
TYPE: All				STATEMENT			0000 THRU 99/99/9999
STATUS: All				VOIDED DA	TE:		0000 THRU 99/99/9999
FOLIO: All				AMOUNT :			THRU 999,999,999.99
				CHECK NUM	IBER :	000	000 THRU 999999
ACCOUNT	DATETVF	E NUMBER	DESCRIPTION		CTATIC	FOLTO	
			Production		JIAT05	FOBIO	CDEAR DATE
DEPOSIT:							
0-100.01	10/04/2019 DEPOS	IT 000003	dep 100319	35.40	POSTED	G	10/07/2019
0-100.01	10/04/2019 DEPOS	IT 000004	DAILY PAYMENT POSTING DAILY PAYMENT POSTING CASH RECEIPTS ADCOM CUST FEE 100419 ADCOM CUST FEE 100419 ONLINE PAYMENT 10/07/2019 CASH RECEIPTS	920.28	POSTED	Ū	10/07/2019
0-100.01	10/04/2019 DEPOS	IT 000005	DAILY PAYMENT POSTING	147.20	POSTED	Ū	10/07/2019
0-100.01	10/04/2019 DEPOS	IT 000006	CASH RECEIPTS	353.00	POSTED	G	10/07/2019
0-100.01	10/04/2019 DEPOS	IT 000007	ADCOM CUST FEE 100419	1.25	POSTED	Ğ	10/08/2019
0-100.01	10/04/2019 DEPOS	IT 000008	ADCOM CUST FEE 100419	20.00	POSTED	Ğ	10/07/2019
0-100.01	10/07/2019 DEPOS	IT	ONLINE PAYMENT 10/07/2019	13,580,91	POSTED	č	10/07/2019
0-100.01	10/07/2019 DEPOS	IT 000001	CASH RECEIPTS	209.00	POSTED	G	10/07/2019
0-100.01	10/07/2019 DEPOS	IT 000002	CASH RECEIPTS DAILY CASH POSTING 10/07/2019 permit cc 100719 ADCOM CUST FEE 100719	26.427.87	POSTED	c	10/08/2019
0-100.01	10/07/2019 DEPOS		permit cc 100719	154 25	POSTED	G	10/09/2019
0-100.01	10/07/2019 DEPOS		ADCOM CUST FEE 100719	1 25	POSTED	G	10/08/2019
0-100.01	10/07/2019 DEPOS	IT 000005	ADCOM CUST FEE 100719 ADCOM CUST FEE 100719 qdcom cust fee ONLINE PAYMENT 10/08/2019 dep 100819	1 25	POSTED	G	10/08/2019
0-100.01	10/07/2019 DEPOS	IT 000006	ADCOM CUST FEE 100719	1 75	POSTED	G	10/08/2019
0-100.01	10/07/2019 DEPOS	IT 000007	ADCOM CUST FEE 100719	1 25	POSTED	G	
0-100.01	10/07/2019 DEPOS	IT 000008	ADCOM CUST FEE 100719	1.25		G	10/08/2019
0-100.01	10/07/2019 DEPOS	IT 000009	ADCOM CUST FEE 100719	1.20	POSTED		10/08/2019
0-100.01	10/07/2019 DEPOS	IT 000010	adoom cust foo	1.25	POSTED	G	10/08/2019
0-100.01	10/08/2019 DEPOS	11 000010 TT	QUILINE DAYMENT 10/00/2010	1.04CR	POSTED	G	10/08/2019
0-100.01	10/08/2019 DEPOS	IT 000001	den 100010	2,854.34	POSTED	C	10/08/2019
		II 000001	DITA BYARME DOCUTIO PD1	46.35	POSTED	G	10/09/2019
0-100.01	10/08/2019 DEPOS 10/08/2019 DEPOS	IT 000002	DAILY PAYMENT POSTING - ADJ	1,506.21CR	POSTED	U	10/08/2019
0-100.01		IT 000003	DAILI PAIMENT POSTING	657.01	POSTED	ប	10/09/2019
0-100.01	10/08/2019 DEPOS	IT 000004	CASH RECEIPTS	1,182.84	POSTED	G	10/09/2019
0-100.01	10/08/2019 DEPOS	IT 000005	DAILY CASH POSTING 10/08/2019	116,158.93	POSTED	C	10/09/2019
0-100.01	10/08/2019 DEPOS	IT 000006	adcom cust fee 100819	1.25	POSTED	G	10/09/2019
0-100.01	10/08/2019 DEPOS	IT 000007	adcom cust ree 100819	1.25	POSTED	G	10/09/2019
0-100.01	10/08/2019 DEPOS	IT 000008	adcom cust fee 100819	1.25	POSTED	G	10/09/2019
0-100.01	10/08/2019 DEPOS	IT 000009	adcom cust fee 100819	1.25	POSTED	G	10/10/2019
0-100.01	10/08/2019 DEPOS	IT 000010	adcom cust fee 100819	1.25	POSTED	G	10/10/2019
0-100.01	10/08/2019 DEPOS	IT 000011	adcom cust fee 100819	1.25	POSTED	G	10/10/2019
0-100.01	10/08/2019 DEPOS	IT 000012	adcom cust fee 100819	1.25	POSTED	G	10/10/2019
0-100.01	10/08/2019 DEPOS	IT 000013	adcom cust tee 100819	1.25	POSTED	G	10/10/2019
0-100.01	10/09/2019 DEPOS	4T	ONLINE PAYMENT 10/09/2019	3,214.80	POSTED	C	10/09/2019
0-100.01	10/09/2019 DEPOS	IT 000001	DAILY CASH POSTING 10/09/2019	24,808.26	POSTED	C	10/10/2019
0-100.01	10/09/2019 DEPOS	IT 000002	ADCOM CUST FEE 100919	1.25	POSTED	G	10/10/2019
0-100.01	10/09/2019 DEPOS	IT 000003	ADCOM CUST FEE 100919	1.25	POSTED	Ģ	10/10/2019
0-100.01	10/09/2019 DEPOS	IT 000004	ADCOM CUST FEE 100919	1.25	POSTED	G	10/10/2019
0-100.01	10/09/2019 DEPOS	IT 000005	ADCOM CUST FEE 100919	1.25	POSTED	G	10/10/2019
0-100.01	10/09/2019 DEPOS	IT 000006	ADCOM CUST FEE 100919	1.25	POSTED	G	10/10/2019
0-100.01	10/09/2019 DEPOS	IT 000007	ADCOM CUST FEE 100919	1.25	POSTED	G	10/10/2019
0-100.01	10/09/2019 DEPOS	IT 000008	ADCOM CUST FEE 100919	1.25	POSTED	G	10/10/2019
0-100.01	10/09/2019 DEPOS	IT 000009	PERMIT CC 806 SPUR 515	25.00	POSTED	G	10/11/2019
0-100.01	10/10/2019 DEPOS	IT	ONLINE PAYMENT 10/10/2019	4,574.47	POSTED	C	10/10/2019
0-100.01	10/10/2019 DEPOS	IT 000001	DEP 101019	65.95	POSTED	G	10/10/2019
0-100.01	10/10/2019 DEPOS	IT 000002	DAILY PAYMENT POSTING - ADJ DAILY PAYMENT POSTING CASH RECEIPTS DAILY CASH POSTING 10/08/2019 adcom cust fee 100819 adcom cust fee 100919 ADCOM CUST FEE 10019 CUT FEE FEE FEE FEE FEE FEE FEE FEE FEE FE	142,932.21	POSTED	G	10/11/2019

TYPE: All STATUS: All FOLIO: All		IN BANK-CS	в	CHECK DA CLEAR DA STATEMEN VOIDED DJ AMOUNT: CHECK NU	TE: T: ATE:	PAGE: 6 10/01/2019 THRU 10/31/2019 0/00/0000 THRU 99/99/9999 0/00/0000 THRU 99/99/9999 0/00/0000 THRU 99/99/9999 0.00 THRU 999,999,999.99 000000 THRU 999999		
ACCOUNT	DATE	TYPE	NUMBER	DESCRIPTION	AMOUNT	STATUS	FOLIO	CLEAR DATE
DEPOSIT:	00035							
0-100.01	10/10/2019		000002	FOC DODITION OF CALES TAY	11 011 0300	POSTED		
0-100.01	10/10/2019		000003	EDC PORTION OF SALES TAX DAILY PAYMENT POSTING - ADJ DAILY PAYMENT POSTING - ADJ	11, 911.02CK	POSTED		10/10/2019 10/11/2019
0-100.01	10/10/2019		000004	DAILY DAYMENT DOSTING - ADJ	140 00CB	POSTED		
0-100.01	10/10/2019		000005	DATLY PAYMENT POSTING - ADU	140.00CK	POSTED		10/11/2019 10/11/2019
0-100.01	10/10/2019		000000	DAILY PAYMENT POSTING permit cc 101019 7401 masters	1 596 66	POSTED		10/15/2019
0-100.01	10/10/2019	DEPOSIT	0000007	permit cc 101019 7401 masters ADCOM CUST FEE 101019 ADCOM CUST FEE 100019 ADCOM CUST FEE	1,390.00	POSTED		
0-100.01	10/10/2019	DEPOSIT	000000	ADCOM CUET FEE 101019	1.20			10/11/2019
0-100.01	10/10/2019	DEPOSIT	000003	ADCOM CUST FEE 101019	1.40	POSTED	G	10/11/2019
0-100.01	10/10/2019	DEPOSIT	000010	ADCOM CUET PER 101019	1.25	POSTED		10/11/2019
0-100.01	10/10/2019	DEPOSIT	000011	ADCOM CUST FEE 101019	1.23	POSTED	G	10/11/2019
0-100.01	10/10/2019	DEPOSIT	000012	ADCOM CUST FEE 101019	1.20	POSTED		10/11/2019
0-100.01	10/10/2019	DEPOSIT	000013	ADCOM CUST FEE 101019	1.25	POSTED POSTED	G	10/11/2019
0-100.01	10/10/2019	DEPOSIT	000014	ADCOM CUST FEE 101019	1.20		G	10/11/2019
0-100.01	10/10/2019	DEPOSIT	000015	ADCOM CUST FEE 101019	1.43	POSTED	G	10/11/2019
0-100.01	10/10/2019	DEPOSIT	000010	ADCOM CUST FEE 101019	1.25	POSTED	G	10/11/2019
0-100.01	10/10/2019	DEPOSIT	000017	ADCOM CUST FEE 101019	1.25	POSTED	G	10/11/2019
0-100.01	10/10/2019	DEPOSIT	000018	ADCOM CUST FEE 101019	1.25	POSTED	G	10/11/2019
0-100.01	10/10/2019	DEPOSIT	000019	ADCOM CUSI FEE 101019	1.25	POSTED	G	10/11/2019
0-100.01	10/10/2019	DEPOSIT	000020	ADCOM CUST FEE 101019	1.25	POSTED	G	10/11/2019
0-100.01	10/10/2019	DEPOSIT	000021	DRAFT DOCTING	1.25	POSTED	G	10/11/2019
0-100.01	10/10/2019	DEPOSIT	000022	CC DRAFT POSITING	141,234.59	POSTED		10/11/2019
0-100.01	10/11/2019	DEPOSIT	000023	DATLY CACH DOCTING 10/11/2010	8,188.95	POSTED	U	10/11/2019
0-100.01	10/11/2019		000001	ONLINE DAVNENT 10/11/2019	22,676.19	POSTED	c	10/11/2019
0-100.01	10/11/2019		000001	DAILY CASH POSTING 10/11/2019 ONLINE PAYMENT 10/11/2019 adcom cust fee removed due cb dep 101119	D,618.34	POSTED	C	10/11/2019
0-100.01	10/11/2019		000002	dor 101110	1.25CR	POSTED	G	10/11/2019
0-100.01	10/11/2019		000003	DITA DAARDA DOCATAG	18.90	POSTED	G	10/11/2019
0-100.01	10/11/2019		000004	DATEL PAIMENT POSITING	519.38	POSTED	U	10/11/2019
0-100.01	10/14/2019		000005	ONLINE DAVIENT 10/14/2010	64.00	POSTED	G	10/16/2019
0-100.01	10/14/2019		000001	DAILY PAYMENT POSTING permit cc 101119 ONLINE PAYMENT 10/14/2019 ADCOM CUST FEE 1011-1013 CASH RECEIPTS	15,063.02	POSTED	C	10/15/2019
0-100.01	10/14/2019		000001	CASH DECEMBER	40.00	POSTED	G	10/15/2019
0-100.01	10/14/2019		000002	DAILY CASH POSTING 10/14/2019	349.00	POSTED	G	10/15/2019
0-100.01	10/14/2019			CASH RECEIPTS		POSTED	C	10/16/2019
0-100.01	10/15/2019		000004	ONLINE DAVMENT 10/15/2010	2,648.10 22,707.64	POSTED	G	10/16/2019
0-100.01	10/15/2019		000001	ONLINE PAYMENT 10/15/2019 DAILY PAYMENT POSTING DAILY PAYMENT POSTING	22;107.04	POSTED	C	10/16/2019
0-100.01	10/15/2019	DEDOCTT	000001	DATE PAINENT POSITING	83.34	POSTED	U	10/16/2019
0-100.01	10/15/2019	DEPOSIT	000002	DAILY PAYMENT POSTING ADCOM CUST FEE 1014	0.06 1,584.96	POSTED	U	10/16/2019
0-100.01	10/15/2019	DEPOSIT	000003	ADCOM CUST FEF 1014	1,584.96	POSTED	ប G	10/15/2019
	10/15/2019	DEPOSIT	000004	ADCOM CUST FEE 1014	13.00			10/18/2019
0-100.01	10/15/2019	0010011	000001	DEP 101519	28.75 165.08			10/16/2019
0-100.01	10/15/2019			CASH RECEIPTS		POSTED	G	10/17/2019
0-100.01	10/15/2019		0000008	PERMIT CC 101519	317.20	POSTED	G	10/16/2019
0-100.01	10/15/2019			ADCOM CUST FEE 1015	31.00	POSTED	G	10/17/2019
0-100.01	10/15/2019			ADCOM CUST FEE 1015 ADCOM CUST FEE 1015	21.25	POSTED	G	10/16/2019
0-100.01	10/15/2019		000010	DAILY CASH POSTING 10/16/2019	55.00	POSTED	G	10/17/2019
0-100.01	10/10/2013	DUFUGII		DUTRI CUDU LODITING TO/10/2019	39,954.88	POSTED	С	10/17/2019

11/01/2019 10:09 AM COMPANY: 999 - POOI	LED CASH	100	CHECK RECONCILIATION REGISTER	CHECK DA			PAGE: 7			
ACCOUNT: 0-100.01 TYPE: All	CASH IN BANK-C	SB		CLEAR DA STATEMEN		0/00/0000 THRU 99/99/9999 0/00/0000 THRU 99/99/9999				
STATUS: All				VOIDED D			1000 THRU 99/99/9999			
FOLIO: All				AMOUNT:	ALD:		THRU 999,999,999.99			
routo, Att				CHECK NU	MBER -		1000 THRU 999999			
						000				
ACCOUNT	DATETYPE	NUMBER	DESCRIPTION	AMOUNT	STATUS	FOLIO	CLEAR DATE			
DEPOSIT:										
0-100.01	10/16/2019 DEPOSIT	000001	ONLINE PAYMENT 10/16/2019 BULLETPRROF VEST DOJ CASH RECEIPTS DAILY CASH POSTING 10/17/2019 ONLINE PAYMENT 10/17/2019 DATTIC CA 101519	25,300.15	POSTED		10/17/2019			
0-100.01	10/16/2019 DEPOSIT	000002	BULLETPRROF VEST DOJ	729.42	POSTED	G	10/16/2019			
0-100.01	10/16/2019 DEPOSIT	000003	CASH RECEIPTS	262.00	POSTED	G	10/17/2019			
0-100.01	10/17/2019 DEPOSIT		DAILY CASH POSTING 10/17/2019	41,551.65	POSTED	С	10/18/2019			
0-100.01	10/17/2019 DEPOSIT	000001	ONLINE PAYMENT 10/17/2019	4,407.31	POSTED	С	10/17/2019			
0-100.01	10/1//2013 DEF0311	000002	permit cc 101619	80.00	PUSIED	G	10/18/2019			
0-100.01	10/17/2019 DEPOSIT	000003	adccom cust fee 101619	1.25	POSTED	G	10/17/2019			
0-100.01	10/17/2019 DEPOSIT	000004	ONLINE PAYMENT 10/17/2019 permit cc 101619 adccom cust fee 101619 padccom cust fee 101619 adccom cust fee 101619 adccom cust fee 101619 padccom cust fee 101619	1.25	POSTED		10/17/2019			
0-100.01	10/17/2019 DEPOSIT	000005	adccom cust fee 101619	1.25	POSTED	G	10/17/2019			
0-100.01	10/17/2019 DEPOSIT	000006	adccom cust fee 101619	1.25	POSTED	G	10/17/2019			
0-100.01	10/17/2019 DEPOSIT	000007	adccom cust fee 101619	1.25	POSTED	G	10/17/2019			
0-100.01	10/17/2019 DEPOSIT	000008	adccom cust fee 101619	1.25	POSTED	G	10/17/2019			
0-100.01	10/17/2019 DEPOSIT	000009	adccom cust fee 101619	1.25	POSTED	G	10/17/2019			
0-100.01	10/17/2019 DEPOSIT	000010	adccom cust fee 101619	1.25	POSTED	G	10/17/2019			
0-100.01	10/17/2019 DEPOSIT	000011	adccom cust fee 101619	1.25	POSTED	G	10/17/2019			
0-100.01	10/17/2019 DEPOSIT	000012	adccom cust fee 101619	1.25	POSTED	G	10/17/2019			
0-100.01	10/17/2019 DEPOSIT	000013	adccom cust fee 101619	1.25	POSTED	G	10/17/2019			
0-100.01	10/17/2019 DEPOSIT	000014	adccom cust fee 101619	1.25	POSTED	G	10/17/2019			
0-100.01	10/17/2019 DEPOSIT	000015	DAILY PAYMENT POSTING	35.85	POSTED	U	10/17/2019			
0-100.01	10/17/2019 DEPOSIT	000016	permit cc 101619	30.00	POSTED	G	10/17/2019			
0-100.01	10/17/2019 DEPOSIT	000017	permit cc 101619 CASH RECEIPTS DAILY CASH POSTING 10/17/2019	375.10	POSTED	G	10/18/2019			
0-100.01	10/17/2019 DEPOSIT	000018	DAILY CASH POSTING 10/17/2019	26,112.42	POSTED	С	10/21/2019			
0=100.01	10/17/2019 DEPOSIT	000019	CASH RECEIPTS	880.90	POSTED	G	10/21/2019			
0-100.01	10/17/2019 DEPOSIT	000020	dep 101719	36.95	POSTED	G	10/21/2019			
0-100.01	10/17/2019 DEPOSIT	000021	ADCOM CUST FEE 10/17	1.25	POSTED	G	10/18/2019			
0-100.01	10/17/2019 DEPOSIT	000022	ADCOM CUST FEE 10/17	1.25	POSTED	G	10/18/2019			
0-100.01	10/17/2019 DEPOSIT	000023	ADCOM CUST FEE 10/17	1.25	POSTED	G	10/21/2019			
0-100.01	10/17/2019 DEPOSIT	000024	ADCOM CUST FEE 10/17	1.25	POSTED	G	10/21/2019			
0-100.01	10/17/2019 DEPOSIT	000025	ADCOM CUST FEE 10/17	1.25	POSTED	G	10/21/2019			
0-100.01	10/18/2019 DEPOSIT	000001	UNLINE PAYMENT 10/18/2019	1,599.83	POSTED	c	10/18/2019			
0-100.01	10/18/2019 DEPOSIT 10/18/2019 DEPOSIT	0000001	DAILY CASH POSTING 10/17/2019 CASH RECEIPTS dep 101719 ADCOM CUST FEE 10/17 ADCOM CUST FEE 10/17 ADCOM CUST FEE 10/17 ADCOM CUST FEE 10/17 ADCOM CUST FEE 10/17 ONLINE PAYMENT 10/18/2019 mixed beverage tax 1019 mixed beverage tax 1019 mixed beverage tax adcom cust fee CASH RECEIPTS dep 101819 dep 101819 PERMIT CC 1018 DAILY CASH POSTING 10/21/2019	40.17	POSTED	G	10/18/2019			
0-100.01 0-100.01	10/10/2019 DEPOSIT	000002	adcom quat foo	3,977.78	POSTED	G	10/18/2019			
0-100.01	10/18/2019 DEPOSIT 10/18/2019 DEPOSIT 10/18/2019 DEPOSIT 10/18/2019 DEPOSIT 10/18/2019 DEPOSIT	000003	CACH DECEIDES	24.84CR	POSTED	G	10/18/2019			
0-100.01	10/18/2019 DEPOSIT	000004	den 101910	1,132.00	POSTED		10/21/2019			
0-100.01	10/18/2019 DEFOST	000005	den 101919	37.40	POSTED		10/21/2019			
0-100.01	10/18/2019 DEPOSIT	000007	PERMIT CC 3019	12.00	POSTED		10/21/2019 10/22/2019			
		000007	DAILY CASH POSTING 10/21/2019	7 776 00			10/21/2019			
0-100.01	10/21/2019 DEPOSIT		ONLINE PAYMENT 10/21/2019	6,319.17	POSTED	c	10/21/2019			
0-100.01	10/21/2019 DEPOSIT		adcom cust fee 1018-1020	20.00	POSTED	G	10/21/2019			
0-100.01	10/21/2019 DEPOSIT		adcom cust fee 1018-1020	1.25		G	10/21/2019			
0-100.01	10/21/2019 DEPOSIT		CASH RECEIPTS	±.45 823.40	POSTED POSTED	G	10/21/2019			
0-100.01	10/21/2019 DEPOSIT		CASH RECEIPTS	496.60		G	10/22/2019			
0-100.01	10/21/2019 DEPOSIT		DAILY CASH POSTING 10/21/2019	496.60	POSTED POSTED		10/22/2019			
0-100.01	20/21/2019 0000311	000000	DAID: CASH POSITING 10/21/2019	61,002.91	PUSIED	C.	10/22/2019			

11/01/2019 10:09 AM CHECK RECONCILIATION REGISTER PAGE: COMPANY: 999 - POOLED CASH CHECK RECONCILIATION REGISTER CHECK DATE: 10/01/2019 THRU 10/31/ ACCOUNT: 0-100.01 CASH IN BANK-CSE CLEAR DATE: 0/00/0000 THRU 99/99/ TYPE: All STATUS: All 0/00/0000 THRU 99/99/ FOLIO: All 0.00 THRU 99/99/ AMOUNT: 0.00 THRU 99/99/ CHECK NUMBER: 000000 THRU 99/99/ AMOUNT: 0.00 THRU 99/99/	2019 9999
ACCOUNT: 0-100.01 CASH IN BANK-CSB CLEAR DATE: 0/00/0000 THRU 99/99/ STATEMENT: 0/00/0000 THRU 99/99/ 99/99/ STATUS: All STATEMENT: 0/00/0000 THRU 99/99/ 99/99/ AMOUNT: 0.00 THRU 99/99/ 99/99/99/99/99/99/99/99/99/99/99/	9999
TYPE: All STATEMENT: 0/00/0000 THRU 99/99/ STATUS: All VOIDED DATE: 0/00/0000 THRU 99/99/ FOLIO: All AMOUNT: 0.00 THRU 99,999,99	
STATUS: All VOIDED DATE: 0/00/0000 THRU 99/99/ 999,999 FOLIO: All AMOUNT: 0.00 THRU 999,999,99	
FOLIO: All AMOUNT: 0.00 THRU 999,999,99	
cinter nonbar. 000000 tinto 5.	9999
	220
ACCOUNTDATETYPE NUMBERDESCRIPTIONAMOUNT STATUS FOLIO CLEAR DATE	
DEPOSIT:	
DEPOSIT:	
0-100.01 10/21/2019 DEPOSIT 000008 adcom cust fee 102119 1.25 POSTED G 10/22/2019	
0-100.01 10/21/2019 DEPOSIT 000009 adcom cust fee 102119 1.25 POSTED G 10/22/2019	
0-100.01 10/21/2019 DEPOSIT 000010 adcom cust fee 102119 1.25 POSTED G 10/22/2019	
0-100.01 10/21/2019 DEPOSIT 000011 adcom cust fee 102119 1.25 POSTED G 10/23/2019	
0-100.01 10/21/2019 DEPOSIT 000012 adcom cust fee 102119 1.25 POSTED G 10/23/2019	
0-100.01 10/21/2019 DEPOSIT 000013 adcom cust fee 102119 1.25 POSTED G 10/23/2019	
0-100.01 10/21/2019 DEPOSIT 000014 adcom cust fee 102119 1.25 POSTED G 10/23/2019	
0-100.01 10/21/2019 DEPOSIT 000015 adcom cust fee 102119 1.25 POSTED G 10/23/2019	
0-100.01 10/21/2019 DEPOSIT 000016 adcom cust fee 102119 1.25 POSTED G 10/23/2019	
0-100.01 10/21/2019 DEPOSIT 000017 adcom cust fee 102119 1.25 POSTED G 10/23/2019	
0-100.01 10/22/2019 DEPOSIT ONLINE PAYMENT 10/22/2019 3,906.55 POSTED C 10/22/2019	
0-100.01 10/22/2019 DEPOSIT 000001 DEP 102219 217.15 POSTED G 10/24/2019	
0-100.01 10/22/2019 DEPOSIT 000002 CASH RECEIPTS 579.00 POSTED G 10/22/2019	
0-100.01 10/22/2019 DEPOSIT 000003 ADCOM CUST FEE 102219 1.25 POSTED G 10/23/2019	
0-100.01 10/22/2019 DEPOSIT 000004 ADCOM CUST FEE 102219 1.25 POSTED G 10/23/2019	
0-100.01 10/22/2019 DEPOSIT 000005 ADCOM CUST FEE 102219 1.25 POSTED G 10/23/2019	
0-100.01 10/22/2019 DEPOSIT 000006 ADCOM CUST FEE 102219 1.25 POSTED G 10/23/2019	
0-100.01 10/22/2019 DEPOSIT 000002 CASH RECEIPTS 579.00 POSTED G 10/22/2019 0-100.01 10/22/2019 DEPOSIT 000003 ADCOM CUST FEE 102219 1.25 POSTED G 10/23/2019 0-100.01 10/22/2019 DEPOSIT 000004 ADCOM CUST FEE 102219 1.25 POSTED G 10/23/2019 0-100.01 10/22/2019 DEPOSIT 000005 ADCOM CUST FEE 102219 1.25 POSTED G 10/23/2019 0-100.01 10/22/2019 DEPOSIT 000006 ADCOM CUST FEE 102219 1.25 POSTED G 10/23/2019 0-100.01 10/22/2019 DEPOSIT 000007 ADCOM CUST FEE 102219 1.25 POSTED G 10/24/2019 0-100.01 10/22/2019 DEPOSIT 000007 ADCOM CUST FEE 102219 1.25 POSTED G 10/24/2019 0-100.01 10/22/2019 DEPOSIT 000008 ADCOM CUST FEE 102219 1.25 POSTED G 10/24/2019 0-100.01 10/22/2019 DEPOSIT 000008 ADCOM CUST FEE 102219 1.25 POSTED G 10/24/2019 0-100.01 10/22/20	
0-100.01 10/22/2019 DEPOSIT 000008 ADCOM CUST FEE 102219 1.25 POSTED G 10/24/2019	
0-100.01 10/22/2019 DEPOSIT 000009 ADCOM CUST FEE 102219 1.25 POSTED G 10/24/2019	
0-100.01 10/22/2019 DEPOSIT 000010 ADCOM CUST FEE 102219 1.25 POSTED G 10/24/2019	
0-100.01 10/22/2019 DEPOSIT 000010 ADCOM CUST FEE 102219 1.25 POSTED G 10/24/2019 0-100.01 10/22/2019 DEPOSIT 000011 ADCOM CUST FEE 102219 1.25 POSTED G 10/24/2019 0-100.01 10/22/2019 DEPOSIT 000012 ADCOM CUST FEE 102219 1.25 POSTED G 10/24/2019 0-100.01 10/22/2019 DEPOSIT 000012 ADCOM CUST FEE 102219 1.25 POSTED G 10/24/2019 0-100.01 10/22/2019 DEPOSIT 000013 permit cc 102219 31.00 POSTED G 10/25/2019	
0-100.01 10/22/2019 DEPOSIT 000012 ADCOM CUST FEE 102219 1.25 POSTED G 10/24/2019	
0-100.01 10/22/2019 DEPOSIT 000013 permit cc 102219 31.00 POSTED G 10/25/2019	
0-100.01 10/23/2019 DEPOSIT DAILY CASH POSTING 10/23/2019 36.784.50 POSTED C 10/24/2019	
0-100.01 10/23/2019 DEPOSIT 000001 ONLINE PAYMENT 10/23/2019 2,621.39 POSTED C 10/24/2019 0-100.01 10/23/2019 DEPOSIT 000002 CASH RECEIPTS 100.00 POSTED G 10/23/2019 0-100.01 10/23/2019 DEPOSIT 000003 dep 102319 113.41 POSTED G 10/24/2019	
0-100.01 10/23/2019 DEPOSIT 000002 CASH RECEIPTS 100.00 POSTED G 10/23/2019	
0-100.01 10/23/2019 DEPOSIT 000003 dep 102319 113.41 POSTED G 10/24/2019	
0-100.01 10/23/2019 DEPOSIT 000004 DAILY CASH POSTING 10/23/2019 3,610.10 POSTED C 10/24/2019	
0-100.01 10/23/2019 DEPOSIT 000005 PERMIT CC 102319 1,406.01 POSTED G 10/25/2019	
0-100.01 10/23/2019 DEPOSIT 000005 PERMIT CC 102319 1,406.01 POSTED G 10/25/2019 0-100.01 10/23/2019 DEPOSIT 000006 ADCOM CUST FEE 102319 1.25 POSTED G 10/24/2019	
0-100.01 10/23/2019 DEPOSIT 000007 ADCOM CUST FEE 102319 1.25 POSTED G 10/24/2019	
0-100.01 10/23/2019 DEPOSIT 000008 ADCOM CUST FEE 102319 1.25 POSTED G 10/24/2019	
0-100.01 10/23/2019 DEPOSIT 000009 ADCOM CUST FEE 102319 1.25 POSTED G 10/24/2019 0-100.01 10/23/2019 DEPOSIT 000010 ADCOM CUST FEE 102319 1.25 POSTED G 10/24/2019 0-100.01 10/23/2019 DEPOSIT 000011 NSE 102319 85 40CE POSTED G 10/24/2019	
0-100.01 10/23/2019 DEPOSIT 000010 ADCOM CUST FEE 102319 1.25 POSTED G 10/24/2019	
0-100.01 10/23/2019 DEPOSIT 000011 NSF 102319 85.40CR POSTED G 10/24/2019	
0-100.01 10/24/2019 DEPOSIT ONLINE PAYMENT 10/24/2019 1,077.60 POSTED C 10/24/2019	
0-100.01 10/24/2019 DEPOSIT 000001 DEP HOTEL REIM TIELKE 600.00 POSTED G 10/25/2019	
0-100.01 10/24/2019 DEPOSIT 000002 DAILY CASH POSTING 10/24/2019 3,531.16 POSTED C 10/25/2019	
0-100.01 10/24/2019 DEPOSIT 000003 dep 102419 34.00 POSTED G 10/25/2019	
0-100.01 10/24/2019 DEPOSIT 000004 CASH RECEIPTS 1,055.00 POSTED G 10/25/2019	
0-100.01 10/24/2019 DEPOSIT 000005 PERMIT CC 102419 39.00 POSTED G 10/28/2019	
0-100.01 10/24/2019 DEPOSIT 000006 ADCOM CUST FEE 102419 1.25 POSTED G 10/25/2019	

11/01/2019 10:09 AM	LED CASH		CHECK RECONCILIATION REGISTER				PAGE: 9
COMPANY: 999 - POOL	LED CASH			CHECK DATE	: 1	0/01/2	019 THRU 10/31/2019
ACCOUNT: 0-100.01	CASH IN BANK-C	SB		CLEAR DATE			000 THRU 99/99/9999
TYPE: All				STATEMENT:			000 THRU 99/99/9999
STATUS: All				VOIDED DAT	Ε:	0/00/0	000 THRU 99/99/9999
FOLIO: All				AMOUNT :		0.00	THRU 999,999,999.99
				CHECK NUMB	ER:	000	000 THRU 999999
ACCOUNT	DATETYPE		DESCRIPTION		TATUS	FOLIO	CLEAR DATE
DEPOSIT:							
0-100.01	10/24/2019 DEPOSIT	000007	ADCOM CUST FEE 102419	1.25	POSTED	G	10/25/2019
0-100.01	10/24/2019 DEPOSIT	000008	ADCOM CUST FEE 102419	1.25	POSTED	Ğ	10/25/2019
0-100.01	10/24/2019 DEPOSIT	000009	ADCOM CUST FEE 102419	1.25	POSTED	G	10/25/2019
0-100.01	10/24/2019 DEPOSIT	000010	ADCOM CUST FEE 102419	1.25	POSTED	Ġ	10/25/2019
0-100.01	10/24/2019 DEPOSIT	000011	ADCOM CUST FEE 102419	1.25	POSTED	G	10/25/2019
0-100.01	10/24/2019 DEPOSIT	000012	ADCOM CUST FEE 102419	1.25	POSTED	G	10/25/2019
0-100.01	10/24/2019 DEPOSIT	000013	ADCOM CUST FEE 102419	1.25	POSTED	G	10/25/2019
0-100.01	10/25/2019 DEPOSIT		ONLINE PAYMENT 10/25/2019	2,888.00	POSTED	С	10/25/2019
0-100.01	10/25/2019 DEPOSIT	000001	deposit 102519	304.20	POSTED	G	10/29/2019
0-100.01	10/25/2019 DEPOSIT	000002	CASH RECEIPTS	37.00	POSTED	G	10/25/2019
0-100.01	10/25/2019 DEPOSIT	000003	suddenlink peg 3rd quarter	1,538.65	POSTED	G	10/28/2019
0-100.01	10/25/2019 DEPOSIT	000004	transfer peg to peg acct	1,538.65CR	POSTED	G	10/30/2019
0-100.01	10/25/2019 DEPOSIT	000005	permit cc 102519	1,158.10	POSTED	G	10/29/2019
0-100.01	10/28/2019 DEPOSIT		DAILY CASH POSTING 10/28/2019	13,475.94	POSTED	С	10/28/2019
0-100.01	10/28/2019 DEPOSIT	000001	ONLINE PAYMENT 10/28/2019	15,958.79	POSTED	С	10/28/2019
0-100.01	10/28/2019 DEPOSIT	000002	adcom custfee 1025-1028	53.75	POSTED	G	10/28/2019
0-100.01	10/28/2019 DEPOSIT	000003	adcom custfee 1025-1028	1.25	POSTED	G	10/29/2019
0-100.01	10/28/2019 DEPOSIT	000004	CASH RECEIPTS	50.00	POSTED	G	10/29/2019
0-100.01	10/28/2019 DEPOSIT	000005	dep 102819	281.25	POSTED	G	10/30/2019
0-100.01	10/28/2019 DEPOSIT	000006	DAILY CASH POSTING 10/28/2019	36,732.34	POSTED	C	10/30/2019
0-100.01	10/28/2019 DEPOSIT	000007	adcom cust fee 1028	1.25	POSTED	G	10/29/2019
0-100.01	10/28/2019 DEPOSIT	000008	adcom cust fee 1028	1.25	POSTED	G	10/29/2019
0-100.01	10/28/2019 DEPOSIT	000009	adcom cust fee 1028	1.25	POSTED	G	10/29/2019
0-100.01	10/28/2019 DEPOSIT	000010	adcom cust fee 1028	1,25	POSTED	G	10/29/2019
0-100.01	10/28/2019 DEPOSIT	000011	adcom cust fee 1028	1.25	POSTED	G	10/30/2019
0-100.01	10/28/2019 DEPOSIT	000012	adcom cust fee 1028	1.25	POSTED	G	10/30/2019
0-100.01	10/28/2019 DEPOSIT	000013	adcom cust fee 1028	1.25	POSTED	G	10/30/2019
0-100.01	10/29/2019 DEPOSIT		ONLINE PAYMENT 10/29/2019	2,825.50	POSTED	С	10/30/2019
0-100.01	10/29/2019 DEPOSIT	000001	DAILY PAYMENT POSTING - ADJ	253.57CR	POSTED	U	10/30/2019
0-100.01	10/29/2019 DEPOSIT	000002	DAILY PAYMENT POSTING	223.57	POSTED	U	10/30/2019
0-100.01	10/29/2019 DEPOSIT	000003	CASH RECEIPTS	129.10	POSTED	G	10/30/2019
0-100.01	10/29/2019 DEPOSIT	000004	rec cc 102919	350.00	POSTED	G	10/31/2019
0-100.01	10/29/2019 DEPOSIT 10/29/2019 DEPOSIT	000005	DAILY PAYMENT POSTING - ADJ	194.70CR	POSTED	U	10/30/2019
0-100.01	10/29/2019 DEPOSIT 10/29/2019 DEPOSIT	000006	DAILY PAYMENT POSTING	194.70 1	POSTED	U	10/30/2019
0-100.01	10/29/2019 DEPOSIT	000007	adcom cust fee 102919	1.25	POSTED	G	10/30/2019
0-100.01 0-100.01		000008	adcom cust fee 102919	1.25	POSTED	G	10/30/2019
0-100.01	10/29/2019 DEPOSIT	000009	aucom cust fee 102919	1.25	POSTED	G	10/30/2019
	10/29/2019 DEPOSIT 10/29/2019 DEPOSIT	000010	adcom cust fee 102919	1.45	POSTED	G	10/31/2019
0-100.01	10/29/2019 DEPOSIT 10/29/2019 DEPOSIT	000011	aucom cust ree 102919	1.25	POSTED	G	10/31/2019
0-100.01 0-100.01	10/29/2019 DEPOSIT 10/30/2019 DEPOSIT	000012	DATEN CACH DOCATING TO JO DOTO	51.UU	POSTED	G	10/31/2019
0-100.01	10/30/2019 DEPOSIT	000003	ONLINE DAYMENT 10/20/2019	0,404.UL	POSTED	С	10/31/2019
0-100.01	10/30/2019 DEPOSIT	000001	kab wildflower purchase	120.00	POSTED	C	10/31/2019
0-100.01	10/30/2019 DEPOSIT	000002	den 103819	247 35 1	POSTED	G G	10/30/2019
0 200102	Toloolyory purchit	0000000	ADCOM CUST FEE 102419 ADCOM CUST FEE 102419 ONLINE PAYMENT 10/25/2019 deposit 102519 CASH RECEIPTS suddenlink peg 3rd quarter transfer peg to peg acct permit cc 102519 DAILY CASH POSTING 10/28/2019 ONLINE PAYMENT 10/28/2019 adcom custfee 1025-1028 adcom custfee 1025-1028 CASH RECEIPTS dep 102819 DAILY CASH POSTING 10/28/2019 adcom cust fee 1028 adcom cust fee 1029 DAILY PAYMENT POSTING - ADJ DAILY PAYMENT POSTING adcom cust fee 102919 adcom cust fee 102919 adcom cust fee 102919 adcom cust fee 102919 adcom cust fee 102919 permit cc 102919 DAILY CASH POSTING 10/30/2019 ONLINE PAYMENT 10/30/2019 knb wildflower purchase dep 103019	241.33	COLED	U	10/31/2019

11/01/2019 10:09 AM COMPANY: 999 - POO ACCOUNT: 0-100.01 TYPE: All STATUS: All FOLIO: All				CHECK RECONCILIATION REGISTER	CHECK DA CLEAR DA STATEMEN VOIDED E AMOUNT: CHECK NU	ATE: IT: DATE:	PAGE: 10 10/01/2019 THRU 10/31/2019 0/00/0000 THRU 99/99/9999 0/00/0000 THRU 99/99/9999 0/00/0000 THRU 99/99/999.99 0.00 THRU 999,999,999.99 000000 THRU 999999		
ACCOUNT	DATE	TYPE	NUMBER	DESCRIPTION	AMOUNT	STATUS	FOLIO	CLEAR DATE	
DEPOSIT:									
0-100.01	10/30/2019			DAILY CASH POSTING 10/30/2019		POSTED	С	10/31/2019	
0-100.01	10/30/2019		000005	permit cc 103019	69 00	CLEARED		11/01/2019	
0-100.01	10/30/2019		000006	permit cc 103019 ADCOM CUST FEE 103019 ONLINE PAYMENT 10/31/2019 rec cc 103019 CASH RECEIPTS CASH RECEIPTS	1 25	CLEARED		11/01/2019	
0-100.01	10/31/2019		000000	ONLINE PAYMENT 10/31/2019	1 364 64	POSTED	Ċ	10/31/2019	
0-100.01	10/31/2019		000001	rec cc 103019	250 00	POSTED	G	10/31/2019	
0-100.01	10/31/2019			CASH RECEIPTS	454 00	POSTED	G		
0-100.01	10/31/2019			CASH RECEIPTS	434.00	OUTSTNE	-	10/31/2019	
0 200.01	10/31/2013	DEFOSIT	000005	CASH RECEIPTS	1,203.30	OUISINL	/ G	0/00/0000	
EFT:									
0-100.01	10/02/2019	EFT		zba	1,036.54CR	POSTED	G	10/02/2019	
0-100.01	10/02/2019		000001	child seat belt 093019	37.57CR	POSTED	G	10/04/2019	
0-100.01	10/03/2019					POSTED	G	10/03/2019	
0-100.01	10/07/2019			CHILD SEAT BELT	37 5800	POSTED	G	10/07/2019	
0-100.01	10/07/2019		000001	zba	108.091.26CR	POSTED	G	10/07/2019	
0-100.01	10/08/2019			zba	92 372 97CP	POSTED	G	10/08/2019	
0-100.01	10/09/2019			zba	3 455 2900	POSTED	G	10/09/2019	
0-100.01	10/10/2019			zba CHILD SEAT BELT zba zba zba zba	1,055.17CR	POSTED	G	10/10/2019	
0-100.01	10/10/2019		000001	cityu sales tax 102019 edc portion of sales tax zba zba CC FEE 1015 zba	142,932,2108	POSTED	G	10/10/2019	
0-100.01	10/10/2019		000002	edc portion of sales tax	11 911 02CD	POSTED	G	10/11/2019	
0-100.01	10/14/2019			zha	303 9700	POSTED	G	10/11/2019	
0-100.01	10/16/2019			zha	293 2702	POSTED	G	10/16/2019	
0-100.01	10/16/2019		000001	CC FEE 1015	53 82CP	POSTED	G	10/16/2019	
0-100.01	10/17/2019		000002	zba	1,290.04CR	POSTED	G	10/17/2019	
0-100.01	10/17/2019			ENTERPRISE MONTHLY 042018	7,956.22CR	POSTED	G		
0-100.01	10/18/2019		000001	ATMOS TRANSPORT SEPT USAGE	31,097.70CR	POSTED	G	10/21/2019	
0-100.01	10/18/2019		000001	TRF TO REFUNDING	31,168.00CR	POSTED	G	10/24/2019	
0-100.01	10/18/2019			TRANSFER TO 2016 BOND	17,816.00CR	POSTED	G	10/21/2019	
0-100.01	10/21/2019		000002	zbaa	105,950.79CR	POSTED	G	10/21/2019	
0-100.01	10/22/2019			zba	34,657.08CR	POSTED	G	10/21/2019	
0-100.01	10/23/2019			zba	33,510.01CR	POSTED	G	10/22/2019	
0-100.01	10/23/2019		000003	dep midsouth 3rd quarter franc	9 042 42	POSTED	G	10/23/2019 10/29/2019	
0-100.01	10/24/2019		COCODI	zba	1,183.00CR	POSTED	G	10/24/2019	
0-100.01	10/28/2019			zba	552.99CR	POSTED	G		
0-100.01	10/29/2019			zba	688.80CR	POSTED	G	10/28/2019	
0-100.01	10/30/2019			zba	1,209.04CR	POSTED	G	10/29/2019	
0 100.01	10/10/2019			200	1,209.04CK	POSTED	G	10/30/2019	
INTEREST :									
	10/31/2019							10/31/2019	
					1,112.10	FOSTED	G	10/31/2019	
MISCELLANEOUS:									
0-100.01	10/01/2019	MISC.		CC NOT POSTED AS OF 093019	1,640.36	POSTED	G	10/01/2019	
0-100.01	10/02/2019			CC FEE CORRECTION	2,500.07CR	POSTED	G	10/02/2019	
0-100.01	10/02/2019		000001	CC FEE CORRECTION	2,500.07CR	POSTED	G	10/02/2019	
0-100.01	10/10/2019			cityu sales tax 102019	142,932.21	POSTED	G	10/10/2019	
							9	20/20/2042	

11/01/2019 10:09 AM COMPANY: 999 - POO ACCOUNT: 0-100.01 TYPE: All STATUS: All FOLIO: All	- POOLED CASH			CHECK RECONCILIATION REGISTER		CLEAR DATE: STATEMENT: VOIDED DATE:		PAGE: 11 10/01/2019 THRU 10/31/2019 0/00/0000 THRU 99/99/9999 0/00/0000 THRU 99/99/9999 0/00/0000 THRU 99/99/9999 0.00 THRU 999,999,999.99 000000 THRU 999999		
ACCOUNT	DATE	TYPE	NUMBER	DESCRI	PTION	AMOUNT	STATUS	FOLIO	CLEAR DATE	
MISCELLANEOUS:										
0-100.01	10/10/2019	MISC.	000001	edc portion of	sales tax	11,911.02	POSTED	G	10/10/2019	
0-100.01	10/31/2019	MISC.		CC NOT PAID AS	OF 1031	884.04CR	POSTED	G	10/31/2019	
SERVICE CHARGE: 0-100.01	10/00/2010									
	10/31/2019			nsf 1000719		147.05CR	POSTED		10/08/2019	
0-100.01	10/31/2019	SERV-CHG		NSL 103019		184.51CR	POSTED	G	10/31/2019	
TOTALS FOR ACCOUN	F 0-100.01			CHECK	TOTAL:	693,866.53CR				
				DEPOSIT	TOTAL:	980,636.03				
				INTEREST	TOTAL:	1,112.10				
				MISCELLANEOUS		150,599.41				
				SERVICE CHARGE	TOTAL:	331.56CR				
				EFT	TOTAL :	620,181.40CR				
				BANK-DRAFT	TOTAL:	0.00				
TOTALS FOR POOLED	CASH			CHECK	TOTAL :	693,866.53CR				
				DEPOSIT	TOTAL:	980,636.03				
				INTEREST	TOTAL:	1,112.10				
				MISCELLANEOUS	TOTAL:	150,599.41				
				SERVICE CHARGE	TOTAL:	331.56CR				
				EFT	TOTAL:	620,181.40CR				
				BANK-DRAFT	TOTAL :	0.00				

ORDINANCE NO. <u>908-19</u>

TAX ROLL ORDINANCE FOR TAX YEAR 2019 CITY OF NAVASOTA Grimes County Portion

WHEREAS, Section 26.09 of the Texas Property Code requires approval by the City Council of the City of Navasota of the appraisal roll with tax amounts entered by the tax assessor, for the tax year 2019 and

WHERES, the Chief appraiser, acting as tax-assessor-collector, has calculated and entered the tax imposed on each property included on the appraisal roll for the Grimes County Portion of the City of Navasota and submitted it by reference to the City Council of the City of Navasota, and

WHEREAS, said City Council voted in open session to approve said roll; therefore,

IT IS HEREBY ORDAINED BY THE City Council of the City of Navasota that on this 28th day of October 2019 the appraisal-roll for the Grimes County portion of the City of Navasota with tax amounts entered totaling \$2,496,417.95 for tax year 2019 is approved and is the tax roll for the Grimes County Portion of the City of Navasota for tax year 2019.

PASSED AND APPROVED ON FIRST READING THIS THE 28TH DAY OF OCTOBER 28, 2019.

BERT MILLER, MAYOR

ATTEST:

PASSED AND APPROVED ON SECOND READING THIS THE 12th DAY OF NOVEMBER, 2019.

BERT MILLER, MAYOR

ATTEST:

ORDINANCE NO. <u>909-19</u>

TAX ROLL ORDINANCE FOR TAX YEAR 2019 CITY OF NAVASOTA Brazos County Portion

WHEREAS, Section 26.09 of the Texas Property Code requires approval by the City Council of the City of Navasota of the appraisal roll with tax amounts entered by the tax assessor, for the tax year 2019, and

WHERES, the Chief appraiser, acting as tax-assessor-collector, has calculated and entered the tax imposed on each property included on the appraisal roll for the Brazos County Portion of the City of Navasota and submitted it by reference to the City Council of the City of Navasota, and

WHEREAS, said City Council voted in open session to approve said roll; therefore,

IT IS HEREBY ORDAINED BY THE City Council of the City of Navasota that on this 28th day of October, 2019, the appraisal roll for the Brazos County portion of the City of Navasota with tax amounts entered totaling \$824.39 for tax year 2019 is approved and is the tax roll for the Brazos County Portion of the City of Navasota for tax year 2019.

PASSED AND APPROVED ON FIRST READING THIS THE 28TH DAY OF OCTOBER 28, 2019.

BERT MILLER, MAYOR

ATTEST:

PASSED AND APPROVED ON SECOND READING THIS THE 12th DAY OF NOVEMBER, 2019.

BERT MILLER, MAYOR

ATTEST:

CITY OF NAVASOTA MISCELLANEOUS ITEMS

1. PLANNING CALENDAR

AGENDA PLANNING CALENDAR

NOVEMBER 12, 2019 - DEADLINE FOR SUBMITTING ITEMS AND COVER SHEETS FOR THIS MEETING IS 10/28/2019

- 1. Called to order
- 2. Invocation/Pledge of Allegiance
- 3. Remarks of visitors
- Staff Report: (a) Update on Ground Storage Tank; (b) Results on Treats on the Streets; (c) Update on TDA Conference; (d) Board and Commission update; and (e) Reports from staff and City Council
- 5. Public hearing on Navasota Economic Development budget for FY 2019-2020
- 6. 2nd reading of Resolution No. 661-19, approving Navasota Economic Development budget for FY 2019-2020
- 7. 2nd reading of Resolution No. 662-19, proposed Economic Development Corporation 4B project, a business improvement grant program I the amount of \$50,000
- 8. Bid award for Cedar Creek Clean-up
- 9. Resolution No. 664-19 annexation notice, time for Hassell property
- 10. Status report on order for 1519 S. LaSalle
- 11. Letter requesting more time for repairs for 1519 S. LaSalle
- 12. 1st reading of Ordinance No. 907-19, amending animal control ordinance
- Consent agenda: (a) Minutes from the month of October 2019; (b) Expenditures for the month of October 2019; (c) 2nd reading of Ordinance No. 908-19 – Appraisal Roll – Grimes County portion; and (d) 2nd reading of Ordinance No. 909-19 – Appraisal Roll – Brazos County portion
- 14. Adjourn

NOVEMBER 25, 2019 - DEADLINE FOR SUBMITTING ITEMS AND COVER SHEETS FOR THIS MEETING IS 11/12/2019

- 1. Called to order
- 2. Invocation/Pledge of Allegiance
- 3. Remarks of visitors
- Staff Report: (a) Proclamation Tree of Angels; (b) Board and Commission update; and (c) Reports from staff and City Council
- 5. Public hearing rezoning of properties
- 6. 1st reading of Ordinance No. _____, rezoning of properties
- 7. Adjourn

DECEMBER 9, 2019 - DEADLINE FOR SUBMITTING ITEMS AND COVER SHEETS FOR THIS MEETING IS 11/25/2019

- 1. Called to order
- 2. Invocation/Pledge of Allegiance
- 3. Remarks of visitors
- 4. Staff Report: (a) Board and Commission update; and (b) Reports from staff and City Council
- 5. Consent agenda: (a) Minutes for the month of November 2019; and (b) Expenditures for the month of November 2019
- 6. Adjourn