PONTIAC CITY COUNCIL

Kermit Williams, District 7 President Randy Carter, District 4 President Pro Tem



Patrice Waterman, District 1 George Williams, District 2 Mary Pietila, District 3 Gloria Miller, District 5 Dr. Doris Taylor Burks, District 6

It is this Council's mission "To serve the citizens of Pontiac by committing to help provide an enhanced quality of life for its residents, fostering the vision of a family-friendly community that is a great place to live, work and play."

Garland S. Doyle, M.P.A. Interim City Clerk

STUDY SESSION
January 14, 2020
6:00 P.M.
134th Session of the 10th Council

Call to order

Roll Call

Authorization to Excuse Councilmembers

Amendments to and Approval of the Agenda

Approval of the Minutes

1. January 7, 2020

Public Comment

Resolutions

City Council

- 2. Resolution to appoint Harold Harris, Linda Watson and Bobbie Yates to the Board of Review and Mattie Lasseigne shall serve as an alternate.
- 3. Resolution for Friends of Murphy Park
- 4. Resolution to require that all Planning Commission recommendations that require final action and or Pontiac City Council approval, must be placed on the Pontiac City Council's agenda within twenty-one (21) days from the date the applicant was provided a recommendation by the Planning Commission.

Mayor's Office

5. Resolution to appoint Mr. Dan Ringo as the Director of Public Works for the City of Pontiac.

Planning

- 6. Resolution to approve the Specially Designated Distributer (SDD) Class C 'Bistro' License on behalf of the petitioner Fillmore 13 Brewery, and that notice of approval be sent to the Michigan Liquor Control Commission for consideration.
- 7. Resolution to approve a Zoning Map Amendment request [ZMA 19-08] for 7 & 9 Glenwood Avenue also known as Parcel Numbers 64-14-21-383-011 & 012, to amend the current site zoning C-1 Local Business to C-3 Corridor Commercial and M-1 Light Manufacturing with CR Conditional Zoning and create a Medical Marihuana Overlay District [MMOD] to allow medical marihuana provisioning and non-provisioning facilities to locate within the MMOD. Additionally, the CR Conditional Rezoning is effective for a period not less than twenty years.

- 8. Resolution to approve a Zoning Map Amendment request [ZMA 19-12] for Parcel No. 64-14-18-351-017 to amend the current site zoning C-4 Suburban Commercial to C-3 Corridor Commercial with CR Conditional Rezoning.
- 9. Resolution to approve a Zoning Map Amendment request [ZMA 19-13] for 676 Cesar Chavez also known as Parcel No. 64-14-19-429-013 to amend the current site zoning C-1 Local Business to C-3 Corridor Commercial with CR Conditional Rezoning.
- 10. Resolution to approve a Zoning Map Amendment request [ZMA 19-14] for 114 W. Walton Blvd also known as Parcel No. 64-14-08-380-027 to amend the current site zoning C-1 Local Business to C-3 Corridor Commercial with CR Conditional Rezoning.
- 11. Resolution to approve a Zoning Map Amendment request [ZMA 19-15] for 108. W. Walton Blvd also known as Parcel No. 64-14-08-380-028 to amend the current zoning C-1 Local Business to C-3 Corridor Commercial with CR Conditional Rezoning.
- 12. Resolution to approve a Zoning Map Amendment request [ZMA 19-16] for 228 W. Walton Blvd also known as Parcel No. 64-14-08-354-010 to amend the current zoning C-1 Local Business to C-3 Corridor Commercial with CR Conditional Rezoning.
- 13. Resolution to approve Mayoral recommendation to reappoint the following individuals to the Planning Commission: Mona Parlove for a term ending June 30, 2021 and Dayne Thomas for a term ending June 30, 2022 (This item was deferred from the November 26, 2019 Council Meeting.)
- 14. Resolution to reappoint the following individuals to the City's Planning Commission: Lucy Payne for a term ending June 30, 2023 and E. Ashley Fegley for a term ending June 30, 2022. (This item was deferred from the December 10, 2019 Council Meeting)
- 15. Resolution to schedule a Public Hearing for the City of Pontiac 2020-2024 Parks & Recreation Master Plan on January 21, 2020 beginning at 6:30 p.m. at the Council Chambers in Pontiac City Hall, 47450 Woodward Avenue, Pontiac, Michigan 48342.

Adjournment

#1 MINUTES

Official Proceedings Pontiac City Council 133rd Session of the Tenth Council

Call to order

A Formal Meeting of the City Council of Pontiac, Michigan was called to order in City Hall, Tuesday, January 7, 2020 at 6:00 p.m. by Council President Kermit Williams.

Invocation – Pastor Douglas Jones

Pledge of Allegiance

Roll Call

Members Present: Carter, Miller, Pietila, Taylor-Burks, Waterman, G. Williams and K. Williams. Mayor Waterman was present. Clerk announced a quorum.

Authorization to Excuse Councilmembers

Amendments to the Agenda

20-1 Motion to add Planning Commission Recommendation of Rezoning of Glenwood Plaza after approval of minutes. Moved by Councilperson Taylor-Burks and second by Councilperson Pietila.

Ayes: Miller, Pietila, Taylor-Burks, Waterman, G. Williams, K. Williams and Carter No: None

Motion Carried.

20-2 Motion to move public comment after Planning Commission recommendation of Rezoning and reduce presentations time limit to seven (7) minutes. Moved by Councilperson Taylor-Burks and second by Councilperson G. Williams.

Ayes: Pietila, Taylor-Burks, Waterman, G. Williams, K. Williams, Carter and Miller No: None

Motion Carried.

Motion to schedule Public Hearing for Parks & Recreation. Moved by Councilperson Pietila and no second. Motion Fails.

Motion to defer item #7 (Resolution to award the Professional Engineering and Architectural Services for the Phoenix Center to IDS for possible violation of Opening Meetings Act.) Moved by Councilperson Pietila and no second. Motion Fails.

Approval of the Amended Agenda

20-3 **Approval of Amended Agenda.** Moved by Councilperson Taylor-Burks and second by Councilperson Miller.

Ayes: G. Williams, K. Williams, Carter, Miller, Pietila, Taylor-Burks and Waterman No: None

Motion Carried.

Approval of the Minutes

20-4 **Approve meeting minutes for December 30, 2019.** Moved by Councilperson Waterman and second by Councilperson Taylor-Burks.

Ayes: K. Williams, Carter, Miller, Pietila, Taylor-Burks, Waterman and G. Williams

No: None

Motion Carried.

Add On- Discussion regarding the Planning Commission Recommendation of rezoning of Glenwood Plaza.

Vern Gustafsson, Planning Manager stated that he was not prepared to present.

Public Comment

Five (5) individuals addressed the body during public comments.

20-5 **Motion to give Mattie Hatchett Point of Privilege.** Moved by Councilperson G. Williams and second by Councilperson Pietila.

Ayes: Carter, Miller, Pietila, Taylor-Burks, Waterman, G. Williams and K. Williams No: None

Motion Carried.

Closed Session

20-6 **Resolution to go into Closed Session.** Moved by Councilperson Waterman and second by Councilperson Pietila.

Whereas, Michigan Open Meetings Act Section 8(h), MCL 15.268(h), allows a public body to go into closed session to consider material exempt from discussion or disclosure by state or federal statute; and Whereas, Michigan Freedom of information Act Section 13(g) exempts from disclosure records subject to the attorney-client privilege;

Now, Therefore, Be It Resolved by the Pontiac City Council that it recess into closed session to discuss an attorney-client privileged memorandum regarding the Request for Proposals (RFP) for the Phoenix

Center, information exempt from disclosure by statute, specifically an attorney client privileged memorandum exempt from disclosure pursuant to MCL 15.243(1) (g).

Ayes: Miller, Pietila, Taylor-Burks, Waterman, G. Williams, K. Williams and Carter No: None

Motion Carried.

20-7 **Motion to come out of Closed Session.** Moved by Councilperson Waterman and second by Councilperson Pietila.

Ayes: Pietila, Taylor-Burks, Waterman, G. Williams, K. Williams, Carter and Miller

No: None

Motion Carried.

Special Presentations (Presentations are limited to 7 minutes.)

20-8 **Suspend the rules.** Moved by Councilperson Pietila and second by Councilperson Taylor-Burks.

Ayes: Tylor-Burks, Waterman, G. Williams, K. Williams, Carter, Miller and Pietila

No: None

Motion Carried.

20-9 **Defer special presentation #3 (Park Place Little City) for two weeks.** Moved by Councilperson Waterman and second by Councilperson Taylor-Burks.

Ayes: Waterman, G. Williams, K. Williams, Carter, Miller, Pietila and Taylor-Burks

No: None

Motion Carried.

Parks & Recreation Master Plan Update and Scheduling of Public Hearing.

Presentation Presenter: Donovan Smith, City Planner

Council President would like the status of Hidden River Park Ownership

2019 City Audit Highlights

Presentation Presenter: Jane Bais DiSessa, Deputy Mayor.

Recognition of Elected Officials—H. Bill Maxey, Pontiac Library Treasurer

Agenda Address- None

Communication

Office of the City Clerk

Medical Marihuana Application Process Status Update

The Interim City Clerk gave an update on the process and announced that the Office of the City Clerk has its own website http://pontiaccityclerk.com

Resolution

Department of Public Works (DPW)

Resolution to award the Professional Engineering and Architectural Services for the Phoenix Center to IDS and to authorize the Mayor to sign contract in the amount of \$659,000 and a Not to Exceed Cost of \$13,000 for Reimbursable expenditures. Moved by Councilperson Pietila and no second. Failed.

Mayoral Monthly Reports

Monthly Check Register

(The check registers for November 29, 2019; December 6, 13 and 20, 2019 have been posted on the website and are attached.)

Staff Changes Report

City Credit Card Statement

(The December credit card statement was not submitted by the Mayor's Office.)

Council President Williams stated that the Council would receive the monthly reports.

Mayor, Clerk and Council Closing Comments

Mayor Deirdre Waterman, Interim City Clerk Garland Doyle, Councilwoman Doris Taylor-Burks, Councilwoman Mary Pietila, Councilman George Williams, Councilwoman Patrice Waterman, Council Pro-tem Randy Carter and Council President Kermit Williams made closing comments.

Adjournment

Council President Kermit Williams adjourned the meeting at 8:32 p.m.

GARLAND S. DOYLE INTERIM CITY CLERK

#2 RESOLUTION

Pontiac City Council Resolution



WHEREAS, section 5.402 of the Pontiac City Charter requires the City Council to appoint three electors of the City annually, to the Board of Review before the first meeting; and,

WHEREAS, in addition to the charter requirement of being an elector, all members of the Board of Review must attend and receive training.

NOW, THEREFORE BE IT RESOLVED, that the Pontiac City Council appoints Harold Harris, Linda Watson and Bobbie Yates to the Board of Review and Mattie Lasseigne shall serve as an alternate.

#3 RESOLUTION

City of Pontiac Resolution for the Friends of Murphy Park

WHEREAS, it is with warm and sincere gratitude that we recognize the Friends of Murphy Park; organized in 1994 in the Recreation Department when the Adopt a Park program was established, under the leadership of Maurice (Butch) Finnegan and Portia Fields-Anderson; and,

WHEREAS, sanctioned by the City of Pontiac, a liaison was formed with the Mayor, City Council, District Seven Citizens District Council and organizers Jean Sheppard, Sally McAllister, and Charlie "June" Adams who answered the call to adopt Murphy Park and subsequently organized the Friends of Murphy Park, whose mission was to: enhance the quality of life for youth with quality and relevant recreation programs; and most notably for operating a structured summer playground program that has operated for 13 years serving thousands of youth of all abilities and diversities with activities in nature, fitness, wellness, personal development, special events, cultural arts, enrichment, drama, dance, music, art, sports, field trips, daily lunch, and provided summer job opportunities for youth ages 14 to 21; and,

WHEREAS, the Friends of Murphy Park continued to flourish with the support of its friends, partners and collaborators: Welcome Baptist Church, Michigan Works, OHLSA, DNR, Take One Programs, DTE, Forgotten Harvest, Unique Foods, Meals on Wheels, Pontiac DPW, Better Pontiac, Night Riders, Pontiac Creative Art Center, Oakland County Parks, Huron Clinton Metropolitan Authority, Nicks Corner, Save-a-Lot, Elam Brothers, Habitat for Humanity, Welcome Baptist Church, St. Vincent Church, Woodside Bible, Take One Programs, Pontiac Horse Shoe Pitchers, Leona Patterson, Mattie McKinney-Hatchett, Chuck Johnson, Kermit Williams, Loretta Crisp, Cheryl Morway, Attorney Earlene Baggett, Dave Coleman, Leonard Smith, Willie Martinez, Butch Finnegan, Duck McConner, Travis, Dennis Williams, Yohannes Bolds, Everette Seay, Curtis Cheeks, Shardae Johnson, Pat Franks, Troy Craft, Deborah Vaden, Margaret Yellen, Regina Press, Mark Holland, Maria and Esther Jimenez, Maria Bermudez, Rip Peterson, Brenda and Randy Carter, Ramone "Cornbread" Johnson, parents, City of Pontiac Mayors and members of the City Council, and,

WHEREAS, the Friends of Murphy Park has been recognized by the National Recreation and Association Ethnic Minority Society and the Michigan Recreation and Parks Association Community Service Award.

NOW, THEREFORE BE IT RESOLVED, that the Pontiac City Council recognizes the Friends of Murphy Park for 25 years of service to the City of Pontiac and more specifically the Murphy Park Community, and

BE IT FURTHER RESOLVED, that this honor be bestowed to current officers Queenie Jones-Hawkins, Joe Woods, Gloria Hill, and Portia Fields-Anderson.

| Kermit Williams, President | | | |
|---------------------------------|----------------------------------|--|--|
| Randy Carter, President Pro-Tem | Patrice Waterman, Councilwoman | | |
| George Williams, Councilman | Mary Pietila, Councilwoman | | |
| Gloria Miller, Councilwoman | Doris Taylor-Burks, Councilwoman | | |

#4 RESOLUTION

Pontiac City Council Resolution



WHEREAS, the Planning Commission is tasked with the responsibility of coordinating, intergovernmental cooperation, zoning administration, infrastructure, land division, subdivision reviews and capital improvement planning; and,

WHEREAS, state law mandates that the Planning Commission make and approve a master plan as a guide for future development of the City and make careful and comprehensive surveys and studies of present conditions and future growth of the City with regard to its relation to neighboring jurisdictions; and,

WHEREAS, the Planning Commission reviews all development and re-development proposals including site plans, planned unit developments, subdivisions and special use permits; and,

WHEREAS, the Planning Commission forwards recommendations for street or alley vacation, zoning amendments, the layout of redevelopment or rehabilitation of blighted areas, the removal, relocation, widening, narrowing, abandonment, change of use, or extension of streets, grounds, open spaces, buildings, utilities, or other facilities to the City Council for final action.

NOW, THEREFORE BE IT RESOLVED that all Planning Commission recommendations that require final action and or Pontiac City Council approval, must be placed on the Pontiac City Council's agenda within twenty-one (21) days from the date the applicant was provided a recommendation by the Planning Commission.

BE IT FURTHER RESOLVED, that all other outstanding Planning Commission recommendations which require final action and or City Council approval, must also be placed on the Pontiac City Council's agenda within twenty-one (21) days from the date of passage of this resolution.

#5 RESOLUTION



DR. DEIRDRE WATERMAN MAYOR CITY OF PONTIAC

To:

Honorable City Council President Kermit Williams and City Council

From: Mayor Waterman

CC:

Jane Bais DiSessa, Deputy Mayor; Anthony Chubb, City Attorney; Garland Doyle, Interim City

Clerk, and Kiearha Davidson, HR Manager

DATE: January 9, 2020

RE:

Recommendation to Appoint Dan Ringo as DPW Director for the City of Pontiac.

Since June 3, 2019, Dan Ringo, has served as Deputy DPW Director for the Department Public Works. Dan has over 20 years of experience in operations management. He obtained both his Juris Doctor and Bachelors of Technology and Interdisciplinary Studies from Wayne State University. A United States Air Force Veteran, Dan Ringo's combined education and experience, has been an asset to the department. A copy of his resume is attached.

Dan Ringo's work performance has been exemplary. In accordance with Article IV, Chapter 1, Section 4.106, it is my recommendation that Dan Ringo is formally appointed as the Director of Public Works (DPW) for the City of Pontiac.

As such, it gives me great pleasure to recommend the following resolution:

WHEREAS, the Mayor, in accordance with Article IV, Chapter 1, Section 4.106 appoints Dan Ringo as DPW Director for the Department of Public Works; and

WHEREAS, in accordance with Article IV, Chapter 1, Section 4.106 such appointment is subject to approval by Council; and

WHEREAS, Dan Ringo has the credentials, experience, and professionalism necessary to be the DPW Director; and

WHEREAS, Dan Ringo has served as Deputy Director of Public Works since June 3, 2019;

Now, therefore, be it resolved in accordance with appointment procedures provided by law and the City Charter, Dan Ringo is formally appointed, effective immediately, as Director of Public Worker for the City of Pontiac.

Attachment

47450 Woodward Avenue • Pontiac, Michigan 48342 Direct: (248) 758-3181 • Appointments: (248) 758-3326 • Fax: (248) 758-3292

E-mail: DWaterman@pontiac.mi.us • www.pontiac.mi.us

https://www.facebook.com/pontiacmayor/

Name of Firm: Ringo Services, Inc. Years of Experience: 20 years' experience in Operations Management Education: Juris Doctor - Wayne State University Law School Bachelor of Technology and Interdisciplinary Studies - Wayne State University Associate of Applied Science in Electrical/Mechanical Technology -Community College of the Air Force Licenses / Certifications: City of Detroit Stationary Engineer First Class Detroit Unlimited Refrigeration Journeyman City of Dearborn Chief Engineer License State of MI Mechanical Contractor's License

Dan Ringo, J.D.

Chief Executive Officer

Background:

Dan is a United States Air Force veteran where his peacetime mission was as a heating, ventilation, air-conditioning and refrigeration journeyman. Leading a squadron of Air Force emergency engineering forces, Mr. Ringo studied mechanical and electrical engineering while serving in the military and went on further to study law.

Dan's experience and background covers both blue and white collar jobs in both private and public sectors. He has immense experience in negotiating multi-million dollar contracts of various natures. Dan also possess a Juris Doctor degree which he earned while working full-time managing a \$33 million dollar and fourteen million square foot account for a multinational billion-dollar organization. Dan also developed the very first Chicago Public Schools (CPS) Integrated Facilities Management (IFM) Pilot program where he served as VP of facility operations. The knowledge and experience he gained through law school allowed him to think critically and act quickly ultimately becoming a driving force of any team. He has successfully maneuvered his way in especially intense and difficult labor and negotiation situations that he credits to his legal experience. It has helped with virtually any type of endeavor. It has given Dan a panoramic and broad professional view that will help produce better and more informed results."

As Chief Executive Officer, Dan Ringo holds leadership responsibility for Ringo Services, including over-all strategy and operations as well as strategic planning, client relationship management, customer satisfaction, sales leadership, employee development/retention/recruitment, and performance management.

Professional Experience:

Ringo Services, Inc

Chief Executive Officer (March 2016 - Present)

- Founded company in 2016 and by year two grew company to over \$6million dollars in revenue and a diversified portfolio.
- Established an incredibly strong and diverse leadership team to execute and offer an innovative service
 offering
- Responsible for client, partner, and community relations
- Ensures quality of services provided follows client expectations
- Holds ultimate responsibility for over-all account performance
- Provides executive leadership to all operational, human resources, IT, and financial functions
- Final decision maker for Ringo Services regarding contractual matters, allocation of resources, and operational issues

REDICO / Continuum Services / American House

Chief Operating Officer (Aug 2015 – June 2016)

- Complete oversight for Continuum Services' operations including three operational divisions and business development, accounting, human resources and administrative support
- Reduced anticipated losses in Exterior Services division by 50% for 2015
- Secured agreements with long-term customers to stabilize revenue expectations
- Increased internal client sales with securing American House preventive maintenance contract
- Implemented and standardized processes for Key Performance Indicator measurements and Requests for Proposals
- For 2016, exceeded sales revenue in Exterior Services by \$300,000

Sodexo / SodexoMAGIC

VP - Facility Operations (Aug 2012 - Aug 2015)

- Strong experience and proven success with P&L accounts with total managed volume of \$50M+
- Led team of professionals that developed \$8.5M in savings for FY15

- Managed over 10,000,000 gross SF and 150 school buildings within the Detroit and Chicago Public Schools
- Consistently exceeded net income projections every year
- Led a full Integrated Facility Management (IFM) program from start-up to implementation with a span of control covering custodial, engineering, maintenance, and grounds operations including managing service contracts with elevator, pest control and fire system vendors
- Attained 90% completion on corrective and preventive maintenance for critical assets
- Consistently maintained customer satisfaction quality ratings above 90%
- Created safety program that has netted several consecutive periods without incident
- Delivered APPA Level 2 Quality for buildings managed under portfolio for Chicago Public Schools
- Created and implemented innovative operational processes which provided and improved transparency and employee/manager accountability
- Proven leader in developing and cultivating key client relationships to foster smooth and seamless contract administration

Powerlink Facility Management Services

Director of Operations (Mar 2011 - Aug 2012)

- Responsible for the over-all direction and maintenance of Detroit Public School Facility Services including Engineering, Custodial, Skilled Trades, and Site Management providing non-instructional support services for over 14,000,000 SF and approximately 140 facilities with the Detroit Public Schools
- Created and implemented operational programs that reduced operational costs, increased productivity, and improved client interaction and satisfaction
- Responsible for staffing levels and assignments to ensure maximum productivity and minimal over-hour accumulation
- Managerial responsibility for 200 employees, 4 Area Managers, and 6 skilled trades foremen
- Provided and presented monthly progress reports of the Detroit Public Schools/Sodexo Facilities Joint Venture
- Facilitated an improved operational relationship through client planning meetings with both the Detroit Public Schools Chief Operating Officer and Facility Operations Executive Director and Sodexo's Vice President of Operations
- Interpreted and enforced contractual agreement between Sodexo and the Detroit Public Schools
- Interpreted and enforced collective bargaining agreements between Powerlink Facility Management Services
 and the IUOE Local 324 and Sodexo and the Greater Detroit Building Trades Union, including disciplinary
 actions and contract provision interpretations
- Created and issued reports to Executive Level Management regarding budget, personnel, staff and facility operations

International Union of Operating Engineers Local 324, Bloomfield Twp. Michigan

Executive Director / Recording Corresponding Secretary (Aug 2009 - Mar 2011)

- Central figure for the successful implementation and merger of IUOE Local 547 into IUOE Local 324. This merger of Local Operating Engineer Unions impacted 20,000 employees across Michigan
- Directed, managed, and facilitated staff operations for Local 324's Stationary Division comprised of two
 directors, five business representatives serving approximately 6,000 members statewide, and 225 collective
 bargaining agreements

Detroit Public Schools

Facility Manager/Chief Engineer (Sept 1997- Dec. 2008)

- Overall management and supervision for physical plant operations for individual school operations
- Managed custodial and engineering staff
- Ensured a clean, safe and healthy learning environment for staff and students
- Led energy and sustainability efforts in the school

United States Air Force, Maxwell Air Force Base Alabama

Heating, Ventilation, Air-Conditioning and Refrigeration Journeyman (Nov 1993-1997)

- Maintained, serviced, installed, and operated various HVAC/R equipment.
- Member of the Prime Base Emergency Engineering Force (Prime B.E.E.F.)
 - o Ready to deploy anywhere in the world to support wartime mission

#6 RESOLUTION



CITY OF PONTIAC Department of Building Safety & Planning Planning Division

47450 Woodward Ave • Pontiac, Michigan 48342 Telephone: (248) 758-2800

Mayor Deirdre Waterman

TO:

HONORABLE MAYOR, COUNCIL PRESIDENT AND CITY COUNCIL

FROM:

VERN GUSTAFSSON – PLANNING MANAGER

DONOVAN SMITH - CITY PLANNER

THROUGH THE OFFICE OF DEPUTY MAYOR, JANE BAIS-DISESSA

SUBJECT:

FILMORE 13 BREWERY - RESOLUTION FOR APPROVAL OF REDEVELOPMENT LIQUOR

'BISTRO' LICENSE

DATE:

JANUARY 8, 2020

Whereas, the City of Pontiac City Council chooses to engage in PA 58, 1998, (MCL 436.1101 to 436.2303) Se. 521(a)(1)(b) for the issuance and establishment of Redevelopment Liquor Licenses in a Tax Increment Financing District in accordance with Sec 521(a)(1)(b) of MCL 436.1101 to 436.2303,

Whereas, Filmore 13 Brewery, 7 S. Saginaw St. Suite D, has made petition for a Specially Designated Distributer (SDD) Class C 'Bistro' License, and whom meets eligibility requirements for licensure issuance under subsection Sec 521 (1)(b) and (6)(a-c) of MCL 436.1101 to 436.2303,

Whereas, the City of Pontiac Planning Commission unanimously approved a recommendation at the December 4, 2019 meeting, that the Bistro Liqueur License for Filmore 13 Brewery be approved for issuance to the Pontiac City Council,

Whereas, Filmore 13 Brewery, shall comply with the City of Pontiac Ordinance 2366 to Allow for Redevelopment Liquor Licenses and Conditions for Issuance and Operations of the petitioned Specially Designated Distributer (SDD) Class C 'Bistro' License and the MCL 436.1101 to 436.2303,

Therefore it be resolved, that on January 14th, 2020, at the regularly schedule City Council meeting, City Council voted to approve the acceptance of the Specially Designated Distributer (SDD) Class C 'Bistro' License on behalf of the petitioner Fillmore 13 Brewery, and recommends this application be considered for approval by the Michigan Liquor Control Commission.



City of Pontiac

Redevelopment Liquor License Planning Division Staff Review Assessment

| Manage Comment of the | |
|--|---|
| Application Review Date: | October 25, 2019 |
| Applicant: | Filmore 13 Brewery |
| Contact Person: Lee Todd | Phone: 248-977-3972 Email: |
| Business Name: Fllmore 13 Brewery | Address: 7 N Saginaw Ste D |
| Type of Redevelopment License: | A-Hotel |
| | B-Hotel |
| | ✓ Class C Tavern |
| Description of Business: | |
| Beschiption of Business: | Restaurant/Brewery with Sunday & Outdoor Sales |
| | Permits for Sale of Beer & Wine |
| | |
| Documentation Submission | |
| V | Proof Of Ownership |
| | Detail Breakdown of Personal Property Investment |
| V | City of Pontiac New License Application |
| $\overline{\checkmark}$ | City of Pontiac Questionnaire |
| | Notarized Affidavit of Attempt to Secure Escrowed License |
| \checkmark | Submission of Application Fee |
| | Eligibility Requirements |
| Eligibility Requirements: | ✓ Business is to be Licensed with eligible license area. |
| (All Boxes Must be check to be eligible) | Applicant has expended over \$75,000 over the preceding |
| | 5 years or committed to the expenditure before the |
| | license is issued. |
| | Business engages in dining, entertainment, or recreation with a seating capacity of more than 50 persons. |
| | — More than 50% of Business revenue is generated from |
| | food and non-alcoholic sales. |
| | |
| | License and Property Details |
| Types of Liquor Sales | Beer Wine Spirits (Hard Liquor) |
| New Construction Building | YesNo |
| Facility Currently Occupied | Yes No |
| Is the facility planning a renovation? | YesNo |
| Detailed Breakdown of Personal | |
| Investment Included: Value of Personal Investment: | \$ 194,800.00 |
| Assessors Assessment of Investment: | \$ 194,800.00 |
| Maacaauta Maacaaillelli Ul IIIVeatillelli: | γ ο 1,000 |
| D C .: 111 | |

| Donovan Smith | 10/25/2019 |
|-----------------------------|------------|
| Printed Staff Reviewer Name | Date |
| Donovan Smith | 10/25/2019 |
| Signed Staff Paviowar Nama | Date |

- i. Fillmore 13 Brewery will utilize the DDA Redevelopment License to further advance an already successful venture in Downtown Pontiac. Including a full range of spirits to our already unique craft brewery will open our doors to more general public and give us the opportunity to expand our clientele by widening our product selection.
- a. By introducing a full bar to our selection, we will be hiring extra serving and bar staff to help deliver our products in a professional and timely manner.
- b. Continuing on our path as an already solidified Pontiac business, we will utilize the license to help new concepts see our success in the city and help the growth of the Downtown District.



CITY OF PONTIAC APPLICATION FOR NEW LICENSES

| Date: | 9- | 15- | 19 | } |
|-------|----|-----|----|---|
| | | | | |

Instructions: This application must be completed and returned with a \$150 application fee for each license before it can be considered. All answers must be typed or printed. Sign the completed form in ink and return to the City Clerk, 47450 Woodward Ave., Pontiac, Michigan 48342.

MAKE ALL CHECKS OR MONEY ORDERS PAYABLE TO THE CITY OF PONTIAC, MICHIGAN.

| 1. Applicant identification-all applicants | |
|---|--|
| Name of individual, partnership, corporation or | Contact Person Name: |
| limited liability company who will hold the license: FILLMORE 13 BREWERY L.L.C. | LAITH ROUMAYA |
| Business Street Address: | Street Address: |
| 7 N. SAGINAW STEID | 20378 VINE DR. |
| City/State/Zip Code: | City/State/7in Code: |
| PONTIAL / MI / 48342 | MACOMB TOWNSHIP (MI) 480421 |
| Township: | Business Phone No. Home Phone No. |
| | (248) 977-3972 (584) 266-7701 |
| | |
| 2. Nature of Application – (Check all that apply | |
| | |
| ☆ Retail Applicants | , |
| □ Manufacturer or Wholesale Applicants | |
| | |
| 2 Betail Applicants (Diago identify all normi | ts being applied for with this license application) |
| 3a. Check Type of License | 3b. Check Type of Permits |
| □ SDM | ☑ Sunday Sales |
| □ Class C | □ Add Bar |
| □ A-Hotel | □ Entertainment Sales |
| B-Hotel | © Outdoor Sales |
| □ Tavern | □ Before / After Hours For: |
| Club | B before / After Flours For. |
| D SDD | |
| Redevelopment | |
| Other: | |
| | |
| | |
| 4. New Manufacturer or Wholesale Applicants | |
| | er of Spirits Outstate Seller of Mixed Spirit Drinks |
| □ Small Wine Maker □ Industrial M | · |
| □ Wine Maker Tasting Room □ Warehouse | |
| □ Micro Brewer □ Brewpub | Other: |
| Small Distiller | |
| E Drawood Lineary Address | |
| 5. Proposed Licensed Address: フル・SAGINASI STEID | · |
| TN. SKAINIT | |
| PONTIAC, MI 48324 | |
| | |
| 6. Briefly describe the business for example _ F | Drug Store, Restaurant, Party Store, Wholesaler, Wine Maker, |
| | |
| etc. RESTURANT BREWERY | |
| • | |
| | |
| * | |
| | |
| | |



CITY OF PONTIAC REDEVELOPMENT LIQUOR LICENSE PRE-APPLICATION QUESTIONNAIRE

Instructions to Applicants: If you are applying for a City of Pontiac Redevelopment Ligour License, within the Downtown Area this form must be completed prior to filling out the City of Pontiac New Liquor License Application Form. The new application form will not be accepted without a completed pre-application questionnaire. Please include copies of two pieces of personal identification.

Please indicate, by checking YES or NO, if your establishment meets the following criteria.

| 1. | District? Yes No (Please indicate proposed location on the attached map.) FILLMERE 13 BREWERY L.L.C. |
|---------|--|
| | Complete name and address of business to be licensed TNORTH SAGINAN STEID, PONTIAC, MI 4834 |
| | Personal Property ID (for existing businesses) 64 99-60-617-055 |
| 2. | Applicants for development district licenses, must demonstrate to City of Pontiac and the Michigan Liquor Control Commission (MLCC), at the time of investigation, that the amount expended for the rehabilitation or restoration of the building that houses the licensed premises shall be not less than \$75,000 over a period of the preceding five years or a commitment for a capital investment of at least that amount in the building that houses the licensed premises, which must be expended before the issuance of the license. At the time of application, can your business demonstrate this requirement? YesNo (Please attach supporting financial information for verification.) |
| 3. | Will the licensed business engage in dining, entertainment or recreation, that is open to the general public, with a seating capacity of not less than 50 persons? Yes No (Please attach current or proposed floor plan that supports seating capacity.) |
| 4. | Will the licensed business generate 50% or more of its revenue from food and non-alcoholic drink sales? Yes _No |
| 5. | What type of on-premise sales are you interested in applying for? Check all that apply. (Checking the boxes does not guarantee award of any or all categories.) |
| 6. | Please describe (on an attached sheet) how your business will do the following, if issued a license: i. Prevent deterioration in the DDA district and promote economic growth by: a. creating new employment opportunities b. adding new tax value through the purchase of new equipment and/or building improvements ii. Represents a desired land use as determined by the City's area master plan and zoning requirements. iii. Contribute to the mix of dining/drinking, entertainment and recreational existing establishments (describe unique characteristics) |
| | |
| Signs | ture of Applicant Date Printed Name |
| _ | |
| | of the above questions have been answered NO, the applicant is not eligible to apply for a Development District |
| _icensi | e as designated under Michigan State Law (Public Act 501 of 2006). Applicants that cannot meet the minimum |

criteria will not be considered by the City of Pontiac. Do NOT fill out an application.

If all of the above questions have been answered YES, the applicant is eligible to apply for a Redevelopment Ligour License. The next step in the application process is to fill out the City of Pontiac application form. Attach this completed form to the application and submit with \$150 application fee to the Pontiac City Clerk, 47450 Woodward Ave. Pontiac, MI 48342. Phone No. – 734-794-6140. A \$600 license fee is due upon approval.

To inquire about other licensing opportunities, including transfers of existing Class C licenses, please contact the Michigan Liquor Control Commission directly. All transferred licenses begin at the State level, MLCC On-Premises Licensing Division - 517-322-1400.

| 7. This proposed licensed business will be owned by: (check one) | | | | | |
|--|---|----------------------------|--|--|--|
| Me as the individual owner | □ The named corporation | he named liability company | | | |
| | The following partners (indicate limited partners with an "L" before their name) Partnership Information: (attach additional sheet if necessary) | | | | |
| Name of Partners | Home Address | Telephone Number | | | |
| LATH ROUMAYA | 20378 VINE DR. MACCIMB TOWNSHIP, 48044 | (586) 260- 7701 | | | |
| HOWARD WILLIAMS | 24611 SAMOSET TRAL SCUTHFIELD MI, 48033 | (248) 302 - 899 7 F | | | |
| LINDA WILLIAMS | SEE ABOVE | SEE ABOVE | | | |

| 8. Personal Information Date of Birth 11 - 29 | on – Individual Applicar <u>- 역φ¢</u> (required to cor | nts and Partne nfirm applicant i | rship Members Only s over 21 years of age) | |
|--|--|-------------------------------------|--|--------------------|
| If you are not a US Citiz Full name of spouse: | zen – Are you a registere V เนอนะ ใอนเทพาค | ed alien? 🛭 Yes | □ No Or, do you have a ' | Visa? o Yes o No |
| Have you ever legally c Have you been known l | hanged your name? □ `by other names? □ Yes | Yes No If Ye | es, from to | 0 |
| citations)? □ Yes ☑ No If Yes, p | lease list charge, date of | - | lcohol related infractions (exation and disposition below. | |
| (Use additional sheet if CHARGE | necessary.) DATE | PLACE | DESCRIPTION | |
| List your former occup DATE (to/from) 11/2015 - Pacsent | OCCUPATION | EMPLOYER N | IAME AND ADDRESS FN 5AG | 1NAN STE 1D |
| l or my spouse previous sole licensee, partner or | | est in the follow | ing licenses for sale of alcol | holic beverages as |
| NAME OF LICENSE | TYPE OF LICE | NSE | LOCATION | DATE |
| FILLMORE BREWER | MICRO BRE | :WOR | 7 N SAGINIAN STEID | |
| Do you or your spouse I | nold any law enforcemen | t powers includ | ing powers of arrest? Yes | s þį No |

^{*} All partners may be required to complete and submit additional information as part of the application review process, by completing this application applicant agrees to comply with any such requests.

| | | × | | | |
|--|---|------------------|-------------------|---|--|
| 9. Limited Partnership Applicants Only – is the limited partnership authorized to do business under the laws | | | | | |
| of Michigan? | Yes | a No | Date authoriz | ed: 01 121 2015 | |
| 10. Corporate & Lim | ited Liability (| Company Applic | ants Only - | | |
| Attach copy filed or proptions. | | | | ort/statement filed & att | ach copy of stock |
| Corporate/LLC Name: | | | Incorporation | n/Organization date: | |
| FILLMORE 13) | Beforery | L.L.C. | 01 14 | 3018 | |
| Incorporated/Organize | ed in what Sta | te? | Michigan Au | thorization date: | |
| MICHIGIAN | | | 01/14/ | 1015 | |
| Name, Address, Phon | e Number of F | Resident Agent: | | | |
| Lath Round | a49 | _ | 260-770 | 1 | |
| 20378 VN | c DK | | | | |
| (Check one of each) | Profit | or 🛮 Nonprofit | ☑ Public o | r □ Private Corporati | on |
| Corporation | | | | | |
| Date last annual repor | | | | | |
| Corporate Officers | Name | Add | ress | Pn: | one Number |
| President | | | | | *************************************** |
| Vice-President | <u></u> | | | | |
| Secretary | | | | | of the basis of the same of th |
| Treasurer | *************************************** | | | | |
| | | | | | |
| 11. Corporations and | Limited Liab | oility Companies | – List all persor | ns, companies and ot | her entities that |
| hold or will hold stoo | ck interest or | membership in a | applicant entity. | | |
| Name 1 | | Address | | Phone Number | %Interest |
| | | | | *************************************** | Annual Control of the |
| 2 | | | | | |
| | | | | *************************************** | |
| 3 | * | | | | |
| | | | | | |
| 3 | | | | | |

•

| 12. Denial of Application/Revoc (A) Have you, prior to this application? described in this application? Yes No | ation of License ion, made application(s) for a similar or other license | e on premises other than |
|--|---|--|
| If yes, please list date, place and o | disposition of such application(s). | |
| (B) Have you, prior to this applicate State of Michigan? □ Yes ☑ No If yes, please explain. | ion, been disqualified to receive approval for a licer | nse under the laws of the |
| (C) Have you ever held a liquor lic Yes No If yes, please state reason. | ense which has been revoked or not renewed? | |
| 13. Financial Details – All applic (A) Source of funds used to establ address and amount of all money | ish business, or which will be used to purchase this | business, list name, |
| Name | Address | Amount |
| HONTINGTON BANK | 47047 Romeo PLANK RD, MALCONB MI 4 | 50445 650,000.00° |
| | | \$ |
| | | \$ |
| (D) 04 | | |
| (B) Attorney or representative | 26211 CENTRAL PARABlus. STE 200 | 248.797 2711 |
| TOHN MABLEY Name | Address Scothfield MI Houte | Phone Number |
| | | |
| (8-1/2 x 11) showing the entire st where the license is to be utilized disposal facilities, and where ap (A) New Construction | | ar the specific areas earking, lighting, refuse |
| If yes, when do you expect constru | ction will begin? | |
| If yes, when do you expect construit fyes, what is the estimated cost of | | |
| When is your anticipated occupand | y date/open for business date? | , , , , , , , , , , , , , , , , , , , |
| Would you build the facility at this k (B) Existing Facility-No Renovati | · | D No |
| If yes, do you intend to be licensed How long has the existing business | be at the location? 3 YEARS | □ No |
| Are you currently associated with the If yes, in what capacity are you assolf no, will you be purchasing the pre | |) |

| Do you plan to If yes, what is If yes, when do | acility-Renovation or renovate an existing facility? the estimated cost of the reno o you expect construction will | ovation? \$begin? | | | |
|--|--|--------------------------------|-----------|---------------------------------------|----------------|
| | o you expect the construction anticipated occupancy date/op | | | | |
| | urrently occupied? Yes | Den for business date? | | · · · · · · · · · · · · · · · · · · · | |
| | currently associated with the | | □ Yes | □ No | |
| If yes in what | canacity are you associated? | · | | | |
| I If you how lon | ssary to temporarily close the g will the facility be closed? | | □ Yes | D No | |
| Are you going | to renovate the facility if you | do not geta license? | □ Yes | о Мо | , |
| | | | | | |
| (A) Existing B | | | on) | | |
| How large is th | e current staff? (i.e. 1 full-time Full or | e bartender) Part-time | Position | | |
| 1 | <i>p</i> | | | inager. | |
| | r | had. | | | |
| 2 | ⋬ | | | ewer | |
| 8 | pí | O | SER | JER/BAR | |
| 5 | لم ا | - | (~ | SKS | |
| | ď | | | 2412 | |
| | | | | - | |
| | D | | | | |
| | aining current staffing levels, en license? Explain | expanding current staffing lev | | asing current staffi | ng levels — |
| EXPANDU | UG DOE TO EXPECT | TED INCREASE IN E | SALES | | |
| | | | | • | |
| · | | | | | |
| | | | | | |
| , , , , , , , , , , , , , , , , , , , | | | | | |
| | | | | | |
| | | | | | |
| (B) New Busin | | d full time bendered as | | | |
| Number | staff do you plan to have? (i.e Full or | Part-time | Position | | |
| Mannel | | rateume D | r Ostilon | | |
| | | ليك | | | |
| | | | | | |
| | | | | | |
| | | ם | | | |
| | | D | | | |
| | | . | | | |
| - | ٥ | | | | |

| the business for which the I | ttach a general operation statement outlining icense being proposed will be operated, incowd control, and use of facilities. | ng the proposed manner in which luding a schedule of the hours of |
|---|--|--|
| Please Sec A | Hached. | |
| | | |
| | | |
| | | |
| Please describe how this busi should we take into account in | op applicants must complete this requirement ness will enhance the City of Ann Arbor common evaluating your application? PLEASE LIMIT parate sheet of paper if necessary. | nunity. What special considerations |
| Please See At | celical | |
| | | |
| | | |
| | | |
| | | |
| | | |
| with all City Service Areas req thereto. Any changes that occur days of such change. I unders | swers and they are true. I agree to provide all re uesting any and all additional information prov or after the date of this application, applicant wi stand that the falsification of the information of itute grounds for denial of a license. | vided in this application or any attachment II notify the City Clerk, in writing, within 14- |
| | ed to receive a liquor license under the ordinan liquor license I will not violate any federal or ess. | |
| Attested to: | | |
| | | |
| Date of Application | Signature of Applicant (if applicant is a corporation, include title of signor) | Name of person completing this form if not the applicant |
| | | <i>,</i> |

Fillmore 13 Brewery will continue to operate 7 days a week as follows:

Monday: 3PM – 10PM
Tuesday: 11AM – 11PM
Wednesday: 11AM – 11PM
Thursday: 11AM – 11PM
Friday: 11AM – 12AM
Saturday: 11AM – 12AM
Sunday: 12PM – 9PM

We will utilize this license during all hours of operation paired with our extensive menu offering brick oven pizza, handmade sandwiches and house entrees. The DDA Liquor license will pair with our microbrewery to further service the many individuals who work in the area or seek entertainment in one of Pontiacs' many venues.

17)

Fillmore 13 Brewery will continue to be a destination point in Downtown Pontiac and this license will help us expand our vision and dedication to excellence by broadening our available products to greater client base. We ask that you view our progress over the last three years and see that we have become a part of the Pontiac community, as well as an attraction for residents of outlying cities to visit our rebuilding Downtown Area. The acquisition of this license will help us create an environment that not only satisfies individuals looking for excellent craft beer, but will now offer a full service restaurant, brewery and bar.

ORDINANCE NO. #2366

THE CITY OF PONTIAC ORDAINS:

I. BISTRO RESTAURANTS

- (1) An applicant for a liquor license may propose to utilize the license for purposes of the operation of a bistro. Dining, entertainment, or recreation may be the primary purpose of the bistro. Unique and diverse venues with specialized menus that attract new patronage are encouraged.
- (2) For purposes of this chapter, a "bistro" is defined as being a fixed food service establishment with interior seating that meets all of the following criteria:
 - (a) The liquor license must be a redevelopment district or development district license, as defined in the Michigan Liquor Control Code, MCLA § 436.1101 et seq., as amended.
 - (b) Interior seating (including bar seating) can be no less than 50 people and no greater than 150 people.
 - (c) Sidewalk Cafes and Outdoor Dining Patios as defined in Section 2.539 of the Pontiac Zoning Ordinance are permitted in establishments with Bistro Liquor Licenses, provided that the City determines that there is sufficient space on an adjacent public sidewalk. Rooftop seating does not qualify as seasonal sidewalk cafe seating. Alcohol may only be served to seated patrons in sidewalk seating areas.
 - (d) Bar seating shall be limited to 25% or less of the interior seating.
 - (e) The establishment shall close no later than 12:00AM. With the prior approval of City Council, an establishment may remain open to offer food service.
 - (f) Sales of food shall total not less than 50% of the total revenue of the establishment.
 - (g) The licensee must otherwise comply with all requirements of the City Code.
- (3) Bistro Restaurants may only be located in the C-2 Downtown Zoning District.
- (4) Bistro Restaurant liquor licenses may not be transferred to other businesses, nor other addresses. A Bistro Restaurant liquor license may be transferred to a subsequent owner of the business originally granted the Bistro Restaurant liquor license if approved by the City Council, which shall use the criteria set forth in Section 8(a)-(h) to make such determination.
- (5) Prior to requesting approval by the City Council, a Bistro Restaurant shall obtain a Special Exception Permit from the City Planning Commission.
- (6) Prior to operating a bistro, a licensee shall enter into a Development Agreement with the City setting forth all rehabilitation/restoration plans and operating requirements for the Bistro Restaurant. Failure to comply with the terms and conditions of the Agreement shall be grounds for the City Council to recommend revocation of the license by the Michigan Liquor Control Commission.
- (7) Grounds for Immediate Review. A bistro license holder may be subject to immediate review by the

City Council if he or she is cited for three violations within one calendar year. When under review, the City Council may determine that the bistro license holder is no longer operating within the best interests of the city, and the City Council may recommend revocation of the bistro license to the Michigan Liquor Control Commission.

- (a) A violation includes any of the following:
 - (i) Violations issued from the Michigan Liquor Control Commission.
 - a. Citations from the City.
 - (ii) Citations issued from any other governmental body.
- (8) Approval. If the City Council is satisfied that the establishment or operation will provide a benefit to the City of Pontiac and constitute an asset to the community, it will adopt a resolution granting approval, subject to the satisfaction of any conditions stated in the resolution. The City Council shall consider the following nonexclusive list of criteria to assist in the determination if the establishment will provide a benefit and be an asset to the community.
 - (a) The applicant's demonstrated ability to finance the rehabilitation/restoration as set forth in the Development Agreement.
 - (b) The applicant's demonstrated ability to finance the operations of the proposed project.
 - (c) The applicant's track record with the city, including responding to city and/or citizen concerns.
 - (d) Whether the applicant has an adequate site plan to handle the bistro liquor license activities at the proposed establishment.
 - (e) Whether the applicant has adequate health and sanitary facilities at the proposed establishment.
 - (f) Potential community benefits proposed by the applicant.
 - (g) The applicant's ability to employ city residents.
 - (h) Whether the applicant has outstanding obligations to the city (i.e., property taxes, utilities, etc.). Applicant shall be automatically denied if applicant has any outstanding/past-due obligations to the city or other municipality or governmental agency.
- (9) Approval Procedures and Requirements;
 - A. Submission & Initiation of Licensee Process. A property owner with business interest in an existing establishment, a possessory interest entitled to exclusive possession, or a contractual interest may submit to the City of Pontiac Planning Division an application requesting a Bistro Redevelopment Liquor License.
 - B. Submission of application. All requirements of the Bistro Redevelopment License Application and Special Exemption Application must be submitted to the Planning Division with all required information included to be considered complete, incomplete applications will not be reviewed. Applications must be submitted 45 days prior to the scheduled Planning Commission Meeting.
 - C. **Technical Review.** Upon receipt of the Bistro License Application, and prior to the scheduled Planning Commission Special Exemption Review, the Planning Division must

- conduct a technical review of the application findings based on the criteria outline above Section 8(a)-(h), as well as those criteria outline in the Zoning Ordinance for Special Exemption Review.
- D. Special Exemption and Application Review. Upon the Planning Commission's review of the proposed Bistro Redevelopment Liquor License, the Planning Commission will offer a recommendation to City Council for Denied or Approval of the license request.
- E. City Council License Review. Upon receipt of the Planning Commission recommendation of the proposed Bistro Redevelopment Liquor License. City Council will affirm that the proposed site complies with the City of Pontiac Zoning Ordinance and section 8(a)-(h) of this ordinance, and vote to adopt a resolution to approve or deny the applicant's request for a Bistro Redevelopment Liquor License.

Ayes: Pietila, Taylor-Burks, Waterman and Williams

No: None

Ordinance Passed.

Councilwoman Miller was absent during the vote.

I, Garland S. Doyle, Interim City Clerk of the City of Pontiac, hereby certify that the foregoing is a true copy of the Ordinance passed by the City Council of the City of Pontiac at a regular Council Meeting held in the City Council Chambers in said City on the 6th day of August 2019. This Ordinance shall be effective ten days after date of adoption by the City Council.

Garland S. Doyle, Interim City Clerk



#7 RESOLUTION



CITY OF PONTIAC Department of Building Safety & Planning PLANNING DIVISION

47450 Woodward Ave • PONTIAC, MICHIGAN 48342 TELEPHONE: (248) 758-2800

Mayor Deirdre Waterman

TO:

HONORABLE MAYOR, COUNCIL PRESENT, AND CITY COUNCIL

FROM:

VERN GUSTAFSSON, PLANNING MANAGER

THROUGH THE OFFICE OF DEPUTY MAYOR JANE BAIS-DISESSA

SUBJECT:

GLENWOOD PLAZA REVIEW PROCESS SUMMARY

DATE:

JANUARY 9, 2020

We are excited to present the City Council with a Zoning Map Amendment with Conditions to convert the former Glenwood Plaza into mixed use retail, cannabis and light manufacturing facilities [see attached report]. It is a significant development project with many moving parts and City's internal, Planning Commission and City Council reviews to get the applicant at this point for City Council to review and approve the Zoning Map Amendment with Conditions.

The process began in mid-2019:

July 2019: Split/Combination Applications submitted

August & September 2019: City Attorney & I worked with applicant and consultant to final Conditional Rezoning Agreement

October 2019: City Council approve Lot Split/Combination

December 2019: Planning Commission recommends approval of Zoning Map Amendment with

Conditions to City Council

January 2020: City Council to review and approve Glenwood Plaza Zoning Map Amendment with Conditiens

We request City Council to approve a resolution on the next page to rezone Parcel Numbers 64-14-21-383-011 & 012 from C-1 Local Business to C-3 Corridor Commercial and M-1 Light Manufacturing with CR Conditional Rezoning and create a Medical Marihuana Overlay District [MMOD] to allow medical marihuana provisioning and non-provisioning facilities to locate within the MMOD.

Resolution

ZMA 19-08 - Zoning Map Amendment Address: 7 & 9 S. Glenwood Avenue Parcel No: 64-14-21-383-011 & 012

Whereas, The City has received an application for a Zoning Map Amendment for 7 & 9 S. Glenwood Avenue identified as Parcel Numbers. 64-14-21-383-011 & 012 from Manuel David Ferraiuolo; and

Whereas, The Planning Division has reviewed the applicant's rezoning request and the requirements set forth by Section 6.804 of the Zoning Ordinance, and the Planning Division has determined the aforementioned request and proposed intended use of the property complies with the City of Pontiac Zoning Ordinance; and

Whereas, In accordance with the procedures outlined in the Zoning Ordinance, Sections 6.802 as it relates to Zoning Map Amendments, the request has undergone the required: Technical Review, Public Hearing, and Planning Commission Recommendation; and

Whereas, On December 18, 2019, a Public Hearing was held and in consideration of public opinion, the Planning Commission recommends City Council to approve the Zoning Map Amendment request for 7 & 9 Glenwood Avenue approving the change from the current C-1 Local Business to C-3 Corridor Commercial and M-1 Light Manufacturing with CR Conditional Rezoning; and

Now Therefore, Be It Resolved, That the City of Pontiac City Council approve the Planning Commission recommendation for the Zoning Map Amendment (ZMA 19-08) request for 7 & 9 Glenwood Avenue also known as Parcel Numbers 64-14-21-383-011 & 012, to amend the current site zoning C-1 Local Business to C-3 Corridor Commercial and M-1 Light Manufacturing with CR Conditional Zoning and create a Medical Marihuana Overlay District [MMOD] to allow medical marihuana provisioning and non-provisioning facilities to locate within the MMOD. Additionally, the CR Conditional Rezoning is effective for a period not less than twenty years.



CITY OF PONTIAC Department of Building Safety & Planning PLANNING DIVISION

47450 Woodward Ave • PONTIAC, MICHIGAN 48342 TELEPHONE: (248) 758-2800

Mayor Deirdre Waterman

TO:

HONORABLE MAYOR, COUNCIL PRESENT, AND CITY COUNCIL

FROM:

VERN GUSTAFSSON, PLANNING MANAGER

THROUGH THE OFFICE OF DEPUTY MAYOR JANE BAIS-DISESSA

SUBJECT:

ZMA 19-08

ZONING MAP AMENDMENT WITH CONDITIONS

MANUEL DAVID FERRAIUOLO

7 & 9 S. GLENWOOD AVE. | PIN 64-14-21-383-011 & 012

C-1 LOCAL BUSINESS TO M-1 LIGHT MANUFACTURING & C-3 CORRIDOR

COMMERICAL WITH CONDITIONS

DATE:

JANUARY 9, 2020

The City of Pontiac is in receipt of application ZMA 19-08 for the proposed conditional rezoning of parcel 64-14-21-383-011 & 012. The approximately 26 acre site is located on 7 & 9 S. Glenwood Avenue, southeast of Perry Street. Manuel David Ferraiuolo, the Applicant proposes a Zoning Map Amendment from C-1 Local Business to C-3 Corridor Commercial and M-1 Light Manufacturing with CR Conditional Rezoning and create a Medical Marihuana Overlay District [MMOD] which would allow medical marihuana provisioning and non-provisioning facilities to locate within the MMOD. According to the application, the Applicant proposes to convert the former Glenwood Plaza into mixed use retail, Medical Marihuana and light manufacturing facilities. At the December 18, 2019 meeting the Planning Commission recommended to City Council the approval of the Zoning Map Amendment.

If the rezoning with conditions are approved, the Applicant is required to obtain an approved Medical Marihuana permit for each Medical Marihuana facility from the City and state of Michigan and complete a site plan per Section 6.204 to obtain preliminary and final site plan review for each phase of development from the Planning Commission.

Proposal/Process

As noted above, the Applicant requests rezoning with conditions and establish a new MMOD on the subject site with the intention to convert the former Glenwood Plaza into mixed use retail, medical marihuana and light manufacturing facilities. A significant amount of buildings in the approx. 20 acre proposed M-1 Light Manufacturing area will be renovated and improved to facilitate Medical Marihuana growers, processors and other non-provisioning medical marihuana facilities and construct new light manufacturing facilities.

In the approx. 6 acre proposed C-3 Corridor Commercial development area, the Applicant plans to construct an anchor grocery store, farmer's market/event space, support business/retail center and

potentially a medical marihuana provisioning center. The Zoning Map Amendment application includes conditions volunteered by the Applicant, which are described in greater detail in this report.

In accordance with Section 6.807 of the City Zoning Ordinance, the request for Conditional Rezoning requires a technical review, Public Hearing and recommendation by the Planning Commission, and final decision by City Council. The Conditional Rezoning Agreement will be executed between the Applicant and City Council at the time City Council approves the Conditional Rezoning.

Existing Development Pattern

The subject site, which is the former Glenwood Plaza received lot combination/lot split approval from the Planning commission to create two parcels on the east side of S. Glenwood Avenue. Both parcels have vehicular access from S. Glenwood Avenue. Land uses to the north, east, and south surrounding the site are predominately residential. Areas to the west are commercial uses wedged between S. Glenwood Avenue and Perry Street and along the west side of Perry Street.

Existing Zoning Pattern

The subject site and abutting property to the west are zoned C-1 Local Business. Immediately to the north, east and south are zoned R-1 One Family Dwelling.

Master Plan

The City of Pontiac updated the City Master Plan in 2014. The Plan has an economic development focus. A key goal of the Master Plan is to "take advantage of Pontiac's central location and affordability to attract new office, retail, commercial, and mixed-use development/redevelopment to Pontiac that works to help recruit new economy businesses and workers".

Various land use categories are identified in the Master Plan to support the City's goals and preferred vision for future land development. The distribution of these future land use categories are embedded in the Master Plan as Exhibit 42 – Pontiac Future Land Use Map.

The subject site is designated as Entrepreneurial: Industrial, Commercial, and Green Future Land Use. This zoning district's stated goal is to provide flexibility that encourages the positive reuse of underutilized properties in strategic locations throughout the City. The Conditional Rezoning limits proposed uses and achieves the objectives of the Master Plan by eliminating a blighted, vacant site.

Rezoning Criteria

The City of Pontiac City Council should consider "any of the following criteria [found in Section 6.804, A-J] that apply to the rezoning with conditions application in making findings, recommendations, and a decision" to amend the Official Zoning Map (see Section 6.804).

Additionally, the section also stipulates that the City of Pontiac City Council may also consider other factors or considerations that are applicable to the application, but are not listed among the ten criteria. To assist the City of Pontiac City Council in its evaluation of these and other criteria, we offer the following findings of fact for your consideration. The *ten stated criteria* are listed below with our findings:

1. Consistency with the goals, policies and objectives of the Master Plan and any sub-area plans. If conditions have changed since the Master Plan was adopted, consistency with recent development trends in the area shall be considered.

As described in the Master Plan, this proposed development project is consistent with the goals, policies, and objectives of the City's Master Plan.

2. Compatibility of the site's physical, geological, hydrological and other environmental features with the uses permitted in the proposed zoning district.

The site was previously developed so it's geological, hydrological, and other environmental features were previously lost.

3. Evidence the Applicant cannot receive a reasonable return on investment through developing the property with one (1) or more of the uses permitted under the current zoning.

The Applicant did not provide evidence that they could develop the 26 acre property with only small business and personal service uses, since it would not be in character with Glenwood Avenue and Perry Street commercial corridor and would not provide a reasonable return on investment.

4. Compatibility of all the potential uses allowed in the proposed zoning district with surrounding uses and zoning in terms of land suitability, impacts on the environment, density, nature of use, traffic impacts, aesthetics, infrastructure and potential influence on property values.

Planned development in the C-3 Corridor Commercial District and M-1 Light Manufacturing District with CR Conditional Rezoning limits select commercial and manufacturing uses and would be compatible with existing single family uses surrounding the site. Additionally, the planned commercial uses would be compatible to the commercial nature of the S. Glenwood Avenue and Perry Street's development patterns, land suitability, aesthetics and should not affect property values.

- 5. The capacity of the City's utilities and services sufficient to accommodate the uses permitted in the requested district without compromising the health, safety and welfare of the City.

 Existing City utilities and services capacity would be sufficient for the proposed use.
- 6. The capability of the street system to safely and efficiently accommodate the expected traffic generated by uses permitted in the requested zoning district.
 - S. Glenwood Avenue is a Major Road. The proposed development will not impact the ability of Glenwood Avenue and Perry Street to handle potential traffic.
- 7. The boundaries of the requested rezoning district are reasonable in relationship to surroundings and construction on the site will be able to meet the dimensional regulations for the requested zoning district.

The boundaries of the rezoning with conditions are reasonable in relationship to surroundings and meet dimensional regulations in the C-3 and M-1 zoning districts.

8. If a rezoning is appropriate, the requested zoning district is considered to be more appropriate from the City's perspective than another zoning district.

The Conditional Rezoning request is much more appropriate than other zoning districts.

- 9. If the request is for a specific use, rezoning the land is considered to be more appropriate than amending the list of permitted or special land uses in the current zoning district to allow the use. It would be inappropriate to amend the existing C-1 Local Business district to permit a wide range of uses including large-scale retail, service commercial, office and low-impact light manufacturing uses. Conditional Rezoning of the subject site is the most appropriate action to allow limited proposed uses within the C-3 and M-1 zoning districts.
- 10. The requested rezoning will not create an isolated or incompatible zone in the neighborhood.

 This Conditional Rezoning application would not create an incompatible C-3 and M-1 zoning district within the entire Glenwood Avenue corridor.

Conditional Rezoning Agreement

The Applicant has volunteered conditions as part of their Conditional Rezoning Agreement [see attachment] that will restrict the uses developed on the subject site and we determined that the Conditional Rezoning Agreement to be consistent with Michigan Zoning Enabling Act, Michigan Public Act 110 of 2006, specifically Section 405.

- The Developer obtains all of the necessary permits from MDOT, Oakland County Road Commission, Water Resource Commission and the City of Pontiac, and any other approval or permits necessary for site work construction approval.
- The Developer shall as part of Phase I of the project remove the existing façade from the entire shopping center, install all necessary underground utilities and infrastructure, repair or replace entire roof, and install new perimeter fences and walls. Phase I shall be completed within six (6) to twelve (12) months of receiving the necessary permits.
- The Developer shall as part of Phase II completely buildout no more than One Hundred Thousand (100,000) square feet of space for medical marijuana tenants until there is a grocery tenant that is minimum of Fifteen Thousand (15,000) square feet that has received a certificate of occupancy and is open to the public for business. The Developer shall also replace, remove and or repair the entire asphalt parking lot. Phase II shall be completed within six (6) to twelve (12) months of receiving the necessary permits.
- The Developer shall as part of Phase III complete the interior build out of the remaining retail space to white box standard. The Developer may also elect to construct a new retail strip center. Phase III shall be completed within six (6) to twelve (12) months of receiving the necessary permits.

The City of Pontiac City Council must evaluate the request with these conditions in mind. It is important to note that the City cannot request or suggest modifications to these conditions. Per the Michigan Zoning Enabling Act, such conditions must be made voluntarily of the Applicant. If favorable consideration is given to the request, the City Attorney will review the Conditional Rezoning Agreement for execution between the Applicant and City Council.

CONDITIONAL REZONING AGREEMENT

| This Conditional Rezoning Agreement (the "Agreement") is made this 2 nd day or |
|--|
| October, 2019, by and between the City of Pontiac, a Michigan City, with its offices located |
| at 47450 Woodward Ave, Pontiac, Michigan, 48342 (the "City"), and Rubicon Capital LEC |
| a Michigan Limited Liability Company, (the "Developer") with its principal offices located a |
| 4234 Bald Mountain Rd, Auburn Hills, Michigan, 48326 |

THE PARTIES RECITE THAT:

WHEREAS, City of Pontiac exercising all of theirs powers pursuant to the City Charter; and

WHEREAS, the Developer is a Michigan corporation organized and existing in good standing under and pursuant to the Business Corporation Act, 1972 PA 284, as amended, and exercising all of the powers provided therein; and

WHEREAS, the Developer is looking to develop certain parcels of real property located within the City of Pontiac, specifically parcel numbers; 14-21-383-004, 14-21-383-005, 14-21-383-006, 14-21-383-007, 14-28-126-047______ in Pontiac, 48326 which is currently zoned C-1 Local Business (as specifically listed and legally described on EXHIBIT A) (the "Property"), and desires to proceed with creating a Medical Marihuana Overlay District (M.M.O.D.) which would allow cannabis manufacturing and processing facilities to locate within the district; and

WHERMAS, under and pursuant to Section 406 of the Michigan Zoning Enabling Act, 2008 PA 110, as amended (codified at MCL §125.3405 et seq), cartain conditions voluntarily offered by the owner of land, including an agreement between the City and the Developer, may become a condition of rezoning of the Property; and

WHEREAS, the City Planning Commission on October 2nd ____ 2019 held a Public Hearing reviewing the conditional rezoning application; and

WHEREAS, the Developer on July 8, 2019, submitted an Application for a Zoning Map Amendment through way of a Conditional Rezoning (attached as EXHIBIT B), voluntarily offering, in writing, certain conditions to rezone the Property from C-1 Local Business, including, among other conditions, this Agreement; and

WWEREAS, the City, on October 2nd ____ 2019, held a Public Hearing on the request for Conditional Rezoning and proposed amendment to the City's Zoning Map; and

WHEREAS, the City Planning Commission, on October 2nd ___, 2019, voted to recommend approval of the request for Conditional Rezoning and proposed amendment to the City's Zoning Map Ordinance based upon this Agreement and the attached Exhibits; and

WHEREAS, the City Planning Commission, on October 2nd ___, 2019, voted to approve the request for Conditional Rezoning and adopted Ordinance No. _____ to armend the City's Zoning Map Ordinance based upon the conditions set forth in this Agreement and the attached Exhibits: and

NOW, THEREFORE, in consideration of the foregoing and the mutual promises hereinafter set forth, the City and the Developer agree as follows:

1. THE DEVELOPMENT PROJECT

- a. Project Definition. The Developer agrees to redevelop the entire site over a number of phases to create a new age commerce park that will have a mix of uses from retail(grocery, potential provisioning center, fast casual restaurant, etc.) to light manufacturing tenants(medical marihuana grow and processing, robotic repair, etc.)
- b. Construct a retail strip center and grocery store to service the needs of the community and tenants of the site (the "Project") on the Property. The Project will commence after site plan approval is completed and approved by the City and the Planning Commission.
- c. The Project shall be based on the Developer's forthcoming Site Plan

 Approval Application Submittal, with revisions as necessary from City staff
 review for new construction. The zoning use district regulations for the

 Property shall be based upon the C-3 Corridor Commercial and M-1 Light

 Manufacturing for the purposes of allowing cannabis growing and processing
 facilities along with a mix of traditional users allowed under the C-3 and M-1

 zoning districts.

2. TIMING

a. Project Sequence. The City and the Developer agree that the following approvals and activities are conditions to this Agreement, and that the activities shall be completed in an expeditious manner and that each condition

requires the completion of all of the previous approvals and activity, and will not take place until all of the previous approvals and activities have been completed;

- i. The Developer obtains all of the necessary permits from MDOT, Oakland County Road Commission, Water Resource Commission and the City of Pontiac, and any other approval or permits necessary for site work construction approval.
- ii. The Developer shall as part of Phase I of the project remove the existing façade from the entire shopping center, install all necessary underground utilities and infrastructure, repair or replace entire roof, and install new perimeter fences and walls. Phase I shall be completed within Six (6) to 12 (12) months of receiving the necessary permits.
- than One Hundred Thousand (100,000) square feet of space for medical marijuana tenants until there is a grocery tenant that is minimum of Fifteen Thousand (15,000) square feet that has received a certificate of occupancy. The Developer shall also replace, remove and or repair the entire asphalt parking lot. Phase II shall be completed within Six (6) to 12 (12) months of receiving the necessary cermits.
- iv. The Developer shall as part of Phase ill complete the interior build out of the remaining retail space to white box standard. The Developer may also elect to construct a new retail strip center. Phase III shall be completed within Six (6) to 12 (12) months of receiving the necessary permits.

Developer of its obligations under this Agreement, specifically including, but not limited to, the obligations described in paragraph 2(a) above, due to unforeseeable causes beyond its centrol and without fault or negligence, including, but not restricted to, acts of God or of the public enemy; acts of the federal, state or county government; acts of the judiciary, including injunctions, temporary restraining orders and decrees; acts of the other party; strikes or labor unrest; fires; floods; unstable soils; epidemics; environmental contamination; or severe weather; the time for performance of such obligations shall be extended by mutual agreement for the period of the enforced delays; provided, however, that the Developer shall, within ten (10) days after the beginning of such enforced delay, have first notified the City in writing of the causes thereof and requested an extension for the period of the enforced delay. The City's approval of an extension for enforced delay shall not be unreasonably withheld.

3. DEFAULT

Ō.

a. Developer Pariormance. In the event that the Developer fails to obtain the necessary approvals set forth in Section 2(a)(i) above for the development, then, by written notice given by the City to the Developer within three (3) months following such failure by the Developer, the City may, at is option and within its sole discretion, terminate this Agreement. In the event that this Agreement is terminated by the City or the Developer fails to complete the

construction of the development and receive certificates of occupancy as set forth in Section 2(a)(iii) above; then, by written notice given by the City to the Developer within three (3) months following such failure by the Developer, the City Council may, at its option and within its sole discretion, declare the Property to revert back to the C1 – Local Business zoning and terminate the Site Plan Approval for the development.

- 4. CHANGE IN USE. Any change to the use of the structure to a use other than what has been specified in this Agreement may be administratively approved by the City Planning, and Zoning Official and/or the Mayor if it meets the following standards:
 - a. The change to the use would not increase by more than five percent (5%) any or all of the following characteristics of the property: "The City may include conditions such as:" the total number of parking spaces required or provided; or the expected traffic generation; and
 - b. The use is allowed in the M1 and or C-3 zoning districts. Any change to the use of the structure other than what has been specified in this Agreement that does not meet the standards above shall be treated as a new application for the use and must be approved in accordance with the procedures and standards of the City's Zoning Ordinance, the Special Use Permit approval, a variance approval or for amendment or rezoning, as applicable.
- 5. ENTIRE AGREEMENT. This Agreement, the exhibits attached hereto, if any, and the instruments which are to be executed in accordance with the requirements hereof set forth all the covenants, agreements, stipulations, promises, conditions, and understandings between the City and the Developer concerning the Project as of the date hereof, and there are no covenants, agreements, stipulations, promises.

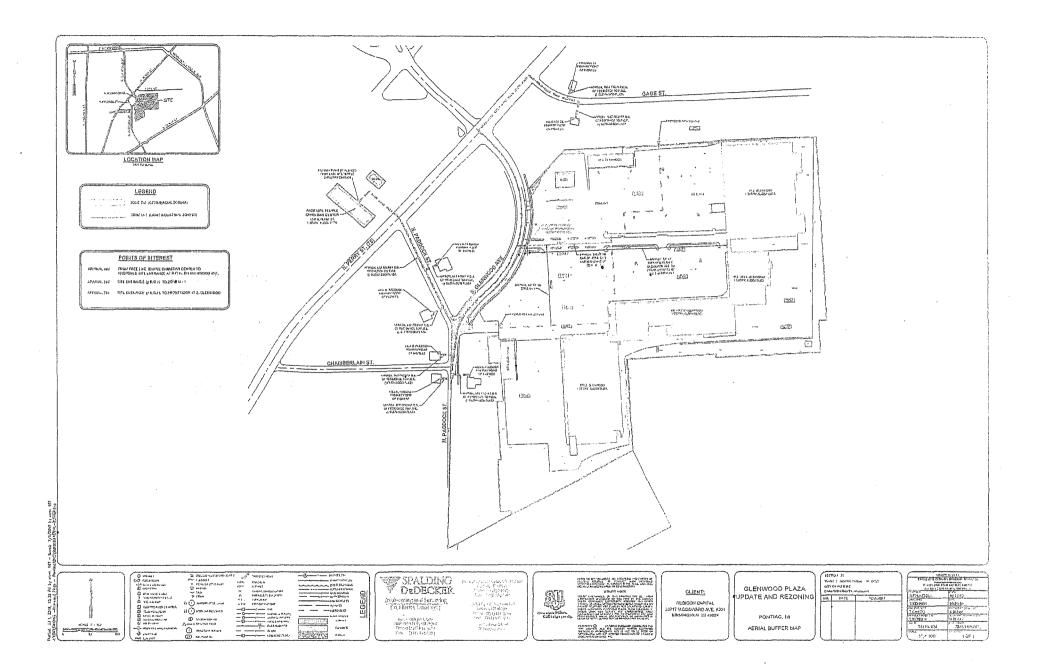
- conditions or understandings, either oral or written, between them other than as set forth herein.
- 6. RELATIONSHIP OF THE PARTIES. The relationship of the City and the Developer shall be defined solely by the expressed terms of this Agreement, including the implementing documents described or contemplated herein, and neither the cooperation of the parties hereunder nor anything expressly or implicitly contained herein shall be deemed or construed to create a partnership, limited or general, or joint venture between the City and the Developer, nor shall any party or their agent be deemed to be the agent or employee of any other party to this Agreement.
- 7. MODIFICATION. This Agreement can be modified or amended only by a written instrument expressly referring hereto and executed by the City and the Developer.
- 8. Iffichigan Law to CONTROL. This Agreement and the rights and obligations of the parties hereunder shall be construed in accordance with Michigan law.
- 9. DUE AUTHORIZATION. The City and the Developer each warrant and represent to the other that this Agreement and the terms and conditions thereof have been duly authorized and approved by, in the case of the City, its City Council and all other governmental agencies whose approval may be required as a precondition to the effectiveness hereof, in the case of the Authority by its members and all other applicable governmental agencies, and as to the Developer, by the members thereof, and that the persons who have executed this Agreement below have been duly authorized to do so. The parties hereto agree to provide such opinions of counsel as to the due authorization and binding effect of this Agreement and the collateral documents contemplated hereby as the other party shall reasonably request.

10. NO PERSONAL LIABILITY. The obligations hereunder of the City and the Developer shall constitute solely the obligations of the respective entities to be satisfied solely from their respective assets, and no officer. Board member, agent, employee or partner of any of said entities shall have any personal obligation, responsibility or liability for the performance of the terms of this Agreement.

(Signature Page Follows)

IN WITHESS WHEREOF, the parties hereto have executed this Agreement on the date first set forth above. WITNESSED: SIGNED: For: City of Pontiac By: For: City of Pontiac By: Notary Public County,_____ Acting in _____ County, ______ My Commission Expires SIGNED: WITNESSED: For: Rubicon Capital LLC By: Manuel Ferraiuolo Notary Public Acting in _____ County, _____

My Commission Expires_____



. .



Application for Zoning Map Amendment

City of Pontiac

Office of Land Use and Strategic Flanning

47450 Woodward Ave, Pontiac, MI 48342

T: 248.758.2800

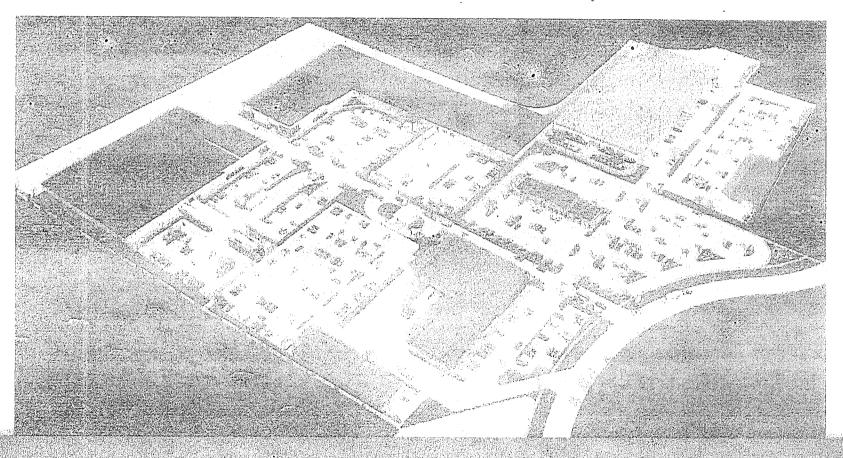
F: 248.758.2827


| Property/I | Project Address: Glenwood Plaza - 7 | S. Glenwood Ave. | Office Us | e Only |
|--|---|---|--------------------------------|---|
| | Microsoft, 14-21-223-694, 14-21-223-605, 14-21-203-606, 14-21-223-607, 14- | | PF Numb | er: |
| Date: 07/03 | 3/2019 | | | |
| Planning at least respects we consideration review process | Completed applications with approperate 30 days prior to the regularly scheith supporting documents such as site by the Planning Commission in accordance. please print or type) | eduled Planning Com- plan, property survey | mission meeti etc. Planning | ing. Applications must be complete in staff will schedule the application for |
| Name | Manuel David Ferraiuol | lo | | - |
| Address | 4234 Bald Mountain Ro | pad | | |
| City | Auburn Hills | | | |
| State | Michigan | | | |
| ZIP Code | 48326 | | | |
| Telephone | Main:n/a | ^{Cell:} 248-214-92 | 236 | Fax: n/a |
| E-Mail | Manni@RubiconCapita | l.co | | |
| Name of Property The subject between Garanteen The property Proposed Zut is pr | Property Information oposed Development: Rubicon C property is location at 7 S. Glenw ge St. and N. Paddo ty is zoned: C1 coning District: C3 & M1 ed that the property will be us | ed as: Commerce P | ark with a mix | c of uses. |
| Please see atta | acinad. | | | |
| | | | | |
| | | | | |


| Property Ov | mer Information | | |
|---|--|---|--|
| Name | Manuel David Ferraju | ole | |
| Address | 4234 Bald Mountain Road | | |
| City | Auburn Hills | | • |
| State | Michigan | | <u> </u> |
| ZIP Code | 48326 | | |
| Telephone | Main: n/a | Cell: 248-214-9236 | Fax: n/a |
| E-Mail | Manni@RubiconCapit | al.co | |
| The propose photograph. The property | Owner Ager d will be used for the follow s, sketches, site plans, writte will be used to create a new age | ving purpose (provide as n en documents, etc.). e commerce park that would al | auch detail as possible with llow for a mix of uses from retail |
| | e, fast causal restaurant, potentia | | |
| marihuana gr | owing facility, robotics renair, etc | | |
| | owning teamy, roceids apair, an | c.) See attached proposed si | te plan and renderings for details. |
| benefit if the welfare and. This proposed zoning shopping center has so | son for the Zoning Map Ame amendment is approved an or the property rights of other amendment will be used to have any real meaningful tenants or improved to have any real meaningful tenants or improved to have any real meaningful tenants or improved to the control of the con | endment, particularly the ad why such change will no her persons located in the stenants that have been utilizing the now dilapidat wements made to it. By allowing this Zoning Map | manner in which the City will of be defrimental to the public vicinity of the site. The stopping center. For the lest 25 plus years the constraint the City will enable the property to be |
| benefit if the welfare and, This proposed zoning shapping center has st | son for the Zoning Map Ame amendment is approved an or the property rights of other amendment will bring the property rights of other amendment will bring the property rilline with the uses ruggled to have any real meaningful tenants or improved the commerce park. The redevelopment calls an e | endment, particularly the ad why such change will no her persons located in the attenants that have been utilizing the now dilapidat verments made to it. By allowing this Zoning Maperitire overhaul of the sile along with new construct | manner in which the City will of be defrimental to the public vicinity of the site. The stopping center. For the lest 25 plus years the constraint the City will enable the property to be |
| benefit if the welfare and, This proposed zoning canter has st redeveloped into a net proposed tenants will | son for the Zoning Map Ame amendment is approved an or the property rights of other amendment will bring the property rights of other amendment will bring the property rilline with the uses ruggled to have any real meaningful tenants or improved the commerce park. The redevelopment calls an e | endment, particularly the ad why such change will no her persons located in the stenants that have been utilizing the now dilapidat wements made to it. By allowing this Zoning Mapentire overhaut of the site along with new construct icinity of the site but the entire city by bring living w | manner in which the City will of be defrimental to the public vicinity of the site. The stopping center. For the last 25 plus years the description of the City will enable the property to be stopping to be stopping to be stopping to be stopping to see development coupled with the mix of wages jobs, a safe and secure development, additional |


State of Michigan County of Oakland


ZIVIA 19-08...Proposed Development Plan














#8 RESOLUTION



Department of Building Safety & Planning PLANNING DIVISION

47450 Woodward Ave | PONTIAC, MICHIGAN 48342-5009 TELEPHONE: 243.758.2800 | FAX: 248.758.2827

Mayor Deirdre Waterman

TO:

HONORABLE MAYOR, COUNCIL PRESIDENT AND CITY COUNCIL

FROM:

VERN GUSTAFSSON, PLANNING MANAGER

THROOUGH THE OFFICE IF DEPUTY MAYOR-JAME BAIS-DISESSA

SUBJECT:

ZMA 19-12

RESOLUTION TO APPROVE ZONING MAP AMENDMENT WITH

CONIDTIONS

OO CESAR CHAVEZ LLC

VACANT PROPERTY-CESAR CHAVEZ | PIN 64-14-18-351-017 C-4 SUBURBAN COMMERCIAL TO C-3 CORRIDOR COMMERCIAL PROPOSED MEDICAL MARIHUANA PROVISIONING CENTER

DATE:

JANUARY 9, 2020

The City of Pontiac is in receipt of application [ZMA 19-12] for a Zoning Map Amendment [rezoning] with conditions per Section 6.807 of the Pontiac Zoning Ordinance for parcel number 64-14-18-351-017. The approx. 2.0 acre site is located on the east side of Cesar Chavez, south of West Road. OO Cesar Chavez LLC, the applicant requests a rezoning from C-4 Suburban Commercial to C-3 Corridor Commercial. The rezoning would ensure that the proposed Medical Marihuana Provisioning Center is properly zoned. At the January 8, 2020 meeting the Planning Commission recommended to City Council the approval of this Zoning Map Amendment with Conditions.

Summary

- 1. The applicant requests rezoning the subject site from C-4 Suburban Commercial to C-3 Corridor Commercial.
- 2. The Master Plan identifies the subject site as Entrepreneurial: Industrial, Commercial & Green. The proposed zoning designation is consistent with this future land use designation.
- 3. The subject property is compatible with C-3 zoning standards.
- 4. If the Zoning Map Amendment is approved, the applicant would be required to comply with Article 6, Chapter 2, and Section 6.204 Site Plan Review of the Pontiac Zoning Ordinance, In addition, ensure all requirements to the Medical Marihuana Zoning Ordinance [Ordinance 2363] are met and obtain a Medical Marihuana license from the City of Pontiac and the state.
- 5. The applicant submitted a condition to the rezoning that the rezoned parcel will revert back to the current zoning district if a properly licensed cannabis facility is not operating and not open to the public within three years from date of Pontiac City Council approval of Zoning Map Amendment with Conditions.

Master Plan

According to the City's 2014 Master Plan Update any new economic prospects on which to build a sustainable destiny with new retail/commercial development is a major land use objective. It is with this spirit that is embedded in the Master Plan update.

The subject site is designated as Entrepreneurial: Industrial, Commercial & Green mixed-use land use category that allows flexibility in use and form to encourage the use of vacant property in locations around the City. These areas have been identified with the potential to be catalysts for other positive reinvestment in these neighborhoods and/or corridors by entrepreneurs to start businesses and create jobs in the process.

Areas to the west, north and east are also planned as Entrepreneurial: Industrial, Commercial & Green. Area to the south planned as Civic/Public, which is owned and operated by the Oakland County Water Resource Commission.

The Zoning Map Amendment request complies with the requirements found within the Master Plan's Entrepreneurial District classification, which is to spur regional commercial corridor economic developments in areas that allows flexibility to attract creative and motivated entrepreneurs and locate in the Medical Marihuana Overlay District described in Ordinance 2363 – Medical Marihuana Zoning Ordinance.

Medical Marihuana Overlay District

Based on our technical review of the proposed rezoning, the subject site is located in the Cesar Chavez Medical Marihuana Overlay District. In consideration of the proposed rezoning from C-4 Suburban Commercial to C-3 Corridor Commercial zoning district, the following Medical Marihuana uses; Provisioning Center, Safety Compliance and Secure Transporter facilities may be located on this site, if all requirement of the Medical Marihuana Zoning Ordinance [Ordinance 2363] are met and obtain a Medical Marihuana license from the City of Pontiac and the state.

Existing Zoning Districts

Properties to the west are zoned C-3 Corridor Commercial. North, east and south of subject site are zoned C-4. The proposed Zoning Map Amendment provides a mix of commercial intensity areas, which implements the mix-use land use classification strategy found in the Pontiac Master Plan.

Rezoning Criteria

The Pontiac Planning Commission must consider any of the following criteria [section 6.804, A-J] that apply to the rezoning application in making findings, recommendations, and a decision to amend the Official Zoning Map [Section 6.804]. Additionally, the section also stipulates that the Planning Commission may also consider other factors that are applicable to the application, but are not listed among the ten criteria. To assist in the evaluation of these and other criteria, we offer the following findings of fact for your consideration.

Section 6.804 provides review criteria for the Planning Commission to utilize in making its findings, recommendations, and formulating a decision. The *ten stated criteria* are listed below with our findings:

1. Consistency with the goals, policies and objectives of the Master Plan and any sub-area plans. If conditions have changed since the Master Plan was adopted, consistency with recent development trends in the area shall be considered.

The subject site conforms to the goals and objectives included in the City's Master Plan. The Master Plan created Entrepreneurial districts to develop and encourage adaptive re-use of vacant properties to allow various intensity of commercial uses located within specific areas and foster the economic development rebirth of the Cesar Chavez Corridor.

2. Compatibility of the site's physical, geological, hydrological and other environmental features with the uses permitted in the proposed zoning district.

The site is currently vacant; so it's geological, hydrological, and other environmental features are present on the site and should be developed to preserve these City's natural resources.

3. Evidence the applicant cannot receive a reasonable return on investment through developing the property with one (1) or more of the uses permitted under the current zoning.

The applicant did not demonstrate an inability to receive a reasonable return on investment with the existing zoning.

4. Compatibility of all the potential uses allowed in the proposed zoning district with surrounding uses and zoning in terms of land suitability, impacts on the environment, density, nature of use, traffic impacts, aesthetics, infrastructure and potential influence on property values.

The development of a Medical Marihuana Provisioning Center is compatible with surrounding uses and in terms of land suitability, density, traffic impacts, aesthetics, and infrastructure.

5. The capacity of the City's utilities and services sufficient to accommodate the uses permitted in the requested district without compromising the health, safety and welfare of the City.

The City's utilities have capacity and services will be sufficient to accommodate the proposed Medical Marihuana Provisioning Center and not compromise the City's health, safety, and

Medical Marihuana Provisioning Center and not compromise the City's health, safety, and welfare.

6. The capability of the street system to safely and efficiently accommodate the expected traffic generated by uses permitted in the requested zoning district.

Cesar Chavez [BR 24] is a business route under the jurisdiction of the Michigan Department of Transportation. The proposed development will not impact the ability of Business Route [BR 24] to handle potential traffic.

7. The boundaries of the requested rezoning district are reasonable in relationship to surroundings and construction on the site will be able to meet the dimensional regulations for the requested zoning district.

The boundaries of the rezoning are reasonable in relationship to surroundings and zoning district dimensional requirements.

- 8. If a rezoning is appropriate, the requested zoning district is considered to be more appropriate from the City's perspective than another zoning district.
 - With all the previous findings of fact, the boundaries of the proposed C-3 zoning district are reasonable from the City's perspective and comply with the vision found in the City's Master Plan.
- 9. If the request is for a specific use, rezoning the land is considered to be more appropriate than amending the list of permitted or special land uses in the current zoning district to allow the use. It would be inappropriate to amend the zoning text for C-4 Suburban Commercial zoning district to allow a Medical Marihuana Provisioning Center within the C-4 zoning district.
- 10. The requested rezoning will not create an isolated or incompatible zone in the neighborhood.

 The proposed rezoning does not create an isolated zoned area and it proposes reasonable continuation of Corridor Commercial zoning to the north and south.

ZMA 19-12 – Zoning Map Amendment with Conditions Parcel: 64-14-18-351-017

Resolution

Whereas, The City has received an application for a Zoning Map Amendment with Conditions for a vacant property, identified as Parcel No. 64-14-18-351-017 from OO Cesar Chavez LLC for the rezoning of the aforementioned parcel; and

Whereas, The Planning Division has reviewed the applicant's rezoning request in regards to the City's Master Plan and the request conforms to the goals and vision contained within the plan; and

Whereas, The Planning Division has reviewed the applicant's rezoning request and the requirements set forth by Section 6.804 of the Zoning Ordinance, and the Planning Division has determined the aforementioned request and proposed intended use of the property complies with the City of Pontiac Zoning Ordinance; and

Whereas, In accordance with the procedures outlined in the Zoning Ordinance, Sections 6.802 as it relates to Zoning Map Amendments, the request has undergone the required: Technical Review, Public Hearing, and Planning Commission Recommendation; and

Whereas, On January 8, 2020, a Public Hearing was held, and in consideration of public opinion, the Planning Commission recommends City Council approve the Zoning Map Amendment with Conditions request for vacant property, approving the change from the current C-4 Suburban Commercial zoning district to C-3 Corridor Commercial zoning district with Conditions; and

Now Therefore, Be It Resolved, That the City Council for the City of Pontiac approve the Planning Commission recommendation for the Zoning Map Amendment with Conditions (ZMA 19-12) request for vacant property, also known as PIN 64-14-18-351-017, to amend the current site zoning from C-4 Suburban Commercial to C-1 Corridor Commercial zoning district with Conditions.



Department of Building Safety & Planning PLANNING DIVISION

47450 Woodward Ave | PONTIAC, MICHIGAN 48342-5009 TELEPHONE: 248.758.2800 | FAX: 248.758.2827

Mayor Deirdre Waterman

TO:

PONTIAC PLANNING COMMISSION

FROM:

VERN GUSTAFSSON, PLANNING MANAGER

PLANNING DIVISION

SUBJECT:

ZMA 19-12

ZONING MAP AMENDMENT WITH CONIDTIONS

OO CESAR CHAVEZ LLC

VACANT PROPERTY-CESAR CHAVEZ | PIN 64-14-18-351-017 C-4 SUBURBAN COMMERCIAL TO C-3 CORRIDOR COMMERCIAL PROPOSED MEDICAL MARIHUANA PROVISIONING CENTER

DATE:

DECEMBER 30, 2019

The City of Pontiac is in receipt of application [ZMA 19-12] for a Zoning Map Amendment [rezoning] with conditions per Section 6.807 of the Pontiac Zoning Ordinance for parcel number 64-14-18-351-017. The approx. 2.0 acre site is located on the east side of Cesar Chavez, south of West Road. OO Cesar Chavez LLC, the applicant requests a rezoning from C-4 Suburban Commercial to C-3 Corridor Commercial. The rezoning would ensure that the proposed Medical Marihuana Provisioning Center is properly zoned. In accordance with Section 6.802 of the City Zoning Ordinance, the request for Zoning Map Amendment requires a technical review, Public Hearing, recommendation by the Planning Commission, and a final decision by City Council.

Summary

- 1. The applicant requests rezoning the subject site from C-4 Suburban Commercial to C-3 Corridor Commercial.
- 2. The Master Plan identifies the subject site as Entrepreneurial: Industrial, Commercial & Green. The proposed zoning designation is consistent with this future land use designation.
- 3. The subject property is compatible with C-3 zoning standards.
- 4. If the Zoning Map Amendment is approved, the applicant would be required to comply with Article 6, Chapter 2, and Section 6.204 Site Plan Review of the Pontiac Zoning Ordinance, In addition, ensure all requirements to the Medical Marihuana Zoning Ordinance [Ordinance 2363] are met and obtain a Medical Marihuana license from the City of Pontiac and the state.
- 5. The applicant submitted a condition to the rezoning that the rezoned parcel will revert back to the current zoning district if a properly licensed cannabis facility is not operating and not open to the public within three years from date of Pontiac City Council approval of Zoning Map Amendment with Conditions.

Master Plan

According to the City's 2014 Master Plan Update any new economic prospects on which to build a sustainable destiny with new retail/commercial development is a major land use objective. It is with this spirit that is embedded in the Master Plan update.

The subject site is designated as Entrepreneurial: Industrial, Commercial & Green mixed-use land use category that allows flexibility in use and form to encourage the use of vacant property in locations around the City. These areas have been identified with the potential to be catalysts for other positive reinvestment in these neighborhoods and/or corridors by entrepreneurs to start businesses and create jobs in the process.

Areas to the west, north and east are also planned as Entrepreneurial: Industrial, Commercial & Green. Area to the south planned as Civic/Public, which is owned and operated by the Oakland County Water Resource Commission.

The Zoning Map Amendment request complies with the requirements found within the Master Plan's Entrepreneurial District classification, which is to spur regional commercial corridor economic developments in areas that allows flexibility to attract creative and motivated entrepreneurs and locate in the Medical Marihuana Overlay District described in Ordinance 2363 – Medical Marihuana Zoning Ordinance.

Medical Marihuana Overlay District

Based on our technical review of the proposed rezoning, the subject site is located in the Cesar Chavez Medical Marihuana Overlay District. In consideration of the proposed rezoning from C-4 Suburban Commercial to C-3 Corridor Commercial zoning district, the following Medical Marihuana uses; Provisioning Center, Safety Compliance and Secure Transporter facilities may be located on this site, if all requirement of the Medical Marihuana Zoning Ordinance [Ordinance 2363] are met and obtain a Medical Marihuana license from the City of Pontiac and the state.

Existing Zoning Districts

Properties to the west are zoned C-3 Corridor Commercial. North, east and south of subject site are zoned C-4. The proposed Zoning Map Amendment provides a mix of commercial intensity areas, which implements the mix-use land use classification strategy found in the Pontiac Master Plan.

Rezoning Criteria

The Pontiac Planning Commission must consider any of the following criteria [section 6.804, A-J] that apply to the rezoning application in making findings, recommendations, and a decision to amend the Official Zoning Map [Section 6.804]. Additionally, the section also stipulates that the Planning Commission may also consider other factors that are applicable to the application, but are not listed among the ten criteria. To assist in the evaluation of these and other criteria, we offer the following findings of fact for your consideration.

Section 6.804 provides review criteria for the Planning Commission to utilize in making its findings, recommendations, and formulating a decision. The *ten stated criteria* are listed below with our findings:

1. Consistency with the goals, policies and objectives of the Master Plan and any sub-area plans. If conditions have changed since the Master Plan was adopted, consistency with recent development trends in the area shall be considered.

The subject site conforms to the goals and objectives included in the City's Master Plan. The Master Plan created Entrepreneurial districts to develop and encourage adaptive re-use of vacant properties to allow various intensity of commercial uses located within specific areas and foster the economic development rebirth of the Cesar Chavez Corridor.

2. Compatibility of the site's physical, geological, hydrological and other environmental features with the uses permitted in the proposed zoning district.

The site is currently vacant; so it's geological, hydrological, and other environmental features are present on the site and should be developed to preserve these City's natural resources.

3. Evidence the applicant cannot receive a reasonable return on investment through developing the property with one (1) or more of the uses permitted under the current zoning.

The applicant did not demonstrate an inability to receive a reasonable return on investment with the existing zoning.

4. Compatibility of all the potential uses allowed in the proposed zoning district with surrounding uses and zoning in terms of land suitability, impacts on the environment, density, nature of use, traffic impacts, aesthetics, infrastructure and potential influence on property values.

The development of a Medical Marihuana Provisioning Center is compatible with surrounding uses and in terms of land suitability, density, traffic impacts, aesthetics, and infrastructure.

5. The capacity of the City's utilities and services sufficient to accommodate the uses permitted in the requested district without compromising the health, safety and welfare of the City.

The City's utilities have capacity and services will be sufficient to accommodate the proposed Medical Marihuana Provisioning Center and not compromise the City's health, safety, and welfare.

6. The capability of the street system to safely and efficiently accommodate the expected traffic generated by uses permitted in the requested zoning district.

Cesar Chavez [BR 24] is a business route under the jurisdiction of the Michigan Department of Transportation. The proposed development will not impact the ability of Business Route [BR 24] to handle potential traffic.

7. The boundaries of the requested rezoning district are reasonable in relationship to surroundings and construction on the site will be able to meet the dimensional regulations for the requested zoning district.

The boundaries of the rezoning are reasonable in relationship to surroundings and zoning district dimensional requirements.

- 8. If a rezoning is appropriate, the requested zoning district is considered to be more appropriate from the City's perspective than another zoning district.
 - With all the previous findings of fact, the boundaries of the proposed C-3 zoning district are reasonable from the City's perspective and comply with the vision found in the City's Master Plan.
- 9. If the request is for a specific use, rezoning the land is considered to be more appropriate than amending the list of permitted or special land uses in the current zoning district to allow the use. It would be inappropriate to amend the zoning text for C-4 Suburban Commercial zoning district to allow a Medical Marihuana Provisioning Center within the C-4 zoning district.
- 10. The requested rezoning will not create an isolated or incompatible zone in the neighborhood. The proposed rezoning does not create an isolated zoned area and it proposes reasonable continuation of Corridor Commercial zoning to the north and south.

Recommendation

Per the review requirements found in Section 6.804 of the Zoning Ordinance and our findings, we suggest that the Planning Commission consider recommending to City Council the request from OO Cesar Chavez LLC to rezone Parcel Number 64-14-18-351-017 [application ZMA 19-12] from C-4 Suburban Commercial to C-3 Corridor Commercial with conditions.

| Technical A | Assessment of Site MMOD And Zoning Map Amendment |
|--------------|--|
| Zoning N | l⊴p Amendment Site Assessment |
| Name of D | Development: TBD |
| Name of A | pplicant: |
| | for site (Name, Tel): 810-47°1-2567 |
| | . Zoning for Development 64-14-18-351-017 |
| | Zoning Change: C-3 Corridor Commercial |
| | _{Use:} Medical Marijuana Facilities |
| Adjacent F | Property Zoning: |
| North: | C-4 Suburban Commercial |
| South: | C-3 Corridor Commercial |
| East: | C-4 Suburban Commercial |
| West: | C-4 Suburban Commercial |
| | |
| Proposal 1 | Buffer Measurements |
| Located in | or outside MM Overlay District: Overly AreaNon-Overlay Area |
| If located i | n Overlay District, what is the district?: Cesar Chavez |
| Nearest Sc | hool Facility: Name: Alcott Elementary Distance: >1,000 ft |
| Nearest Pa | rk Facility: Name: North Kiwanis Park Distance: >500 ft |
| | ligious Property: Name: The Eternal Mother Temple Distance: >500 ft Alcott Elem. Child Care Distance: >500 ft |
| Nearest Ch | ild Care Facility: Name: Alcott Elem. Child Care Distance: >500 ft |



Application for Zoning Map Amendment

City of Pontiac

Office of Land Use and Strategic Planning

47450 Woodward Ave, Pontiac, MI 48342 T: 248.758.2800 F: 248.758.2827

| Property/Pr | roject Address: Vacant (See Legal Description.) | Office Use Only |
|---|---|---|
| | nber: 14-18-351-017 | PF Number: <u>2MA 19 - 12</u> |
| Date: July 26 | , 2019 | |
| Planning at lea all respects wit consideration be review process | | nmission meeting. Applications must be complete in vetc. Planning staff will schedule the application for |
| | <u>lease print or type)</u> | |
| Name | 00 Cesar Chavez LLC | |
| Address | 1500 Golfside Court | |
| City | Flushing | |
| State | Michigan | |
| ZIP Code | 48433 | |
| Telephone | Main: 810-471-2567 Cell: 810-471-25 | 67 Fax: |
| E-Mail . | marshshkeri@yahoo.com | 112 |
| Name of Pro | Property Information Oposed Development: Unknown at this time. | |
| between Ken | nett Road and Sarasota Ave | ne N / S / E / W side of Cesar E. Chavez, Ave. |
| | ty is zoned: C-4 | |
| Proposed Z | oning District: C-3 | |
| It is propose | ed that the property will be used as: Provisional C | Center |
| The subject | property is legally described as follows (inclu | de sidwell numbers): |
| Please see attac | hed legal description, and site plans. | |
| | | |

| Name | 00 Cesar Chavez LLC | | |
|--|---|---|--|
| Address | 1500 Golfside Court | | |
| City | Flushing | | |
| State | Michigan | | |
| ZIP Code | 48433 | | |
| Telephone | Main: 810-471-2567 | ^{Cell:} 810-471-2567 | Fax: |
| E-Mail | marshshkreli | - | |
| The propos | owner Agent/1 sed will be used for the following, sketches, site plans, written a secured location for the purposes of | g purpose (provide as : documents, etc.). | much detail as possible with |
| Alternatively, | retail development. | operating a dispensery/prov | visional center. (See site plans.) |
| Sate the reabenefit if the welfare and Said new core Oakland Countercus coemployees from | retail development. ason for the Zoning Map Amen | dment, particularly the why such change will a repersons located in the 24 hour video surveillance a er required law enforcement lding. The business once u | ne manner in which the City will not be detrimental to the public e vicinity of the site. Ind directly patched into the the agencies. The business will provide up and running will employee full time |

State of Michigan County of Oakland Greacsec

On this 30 day of _______, A.D., 20 19, before me personally appeared the above named person, who being duly sworn, stated he/she has read the foregoing application, by him/her signed, and know the contents thereof, and that the same is true of his/her own knowledge except as to the matters therein stated to be upon information and belief and so as to those-matters he/she believes it to be true.

DAVID ZAVATSKY

Notary Public, State of Michigan
County of Genesee
My Commission Expires Mar. 05, 2025

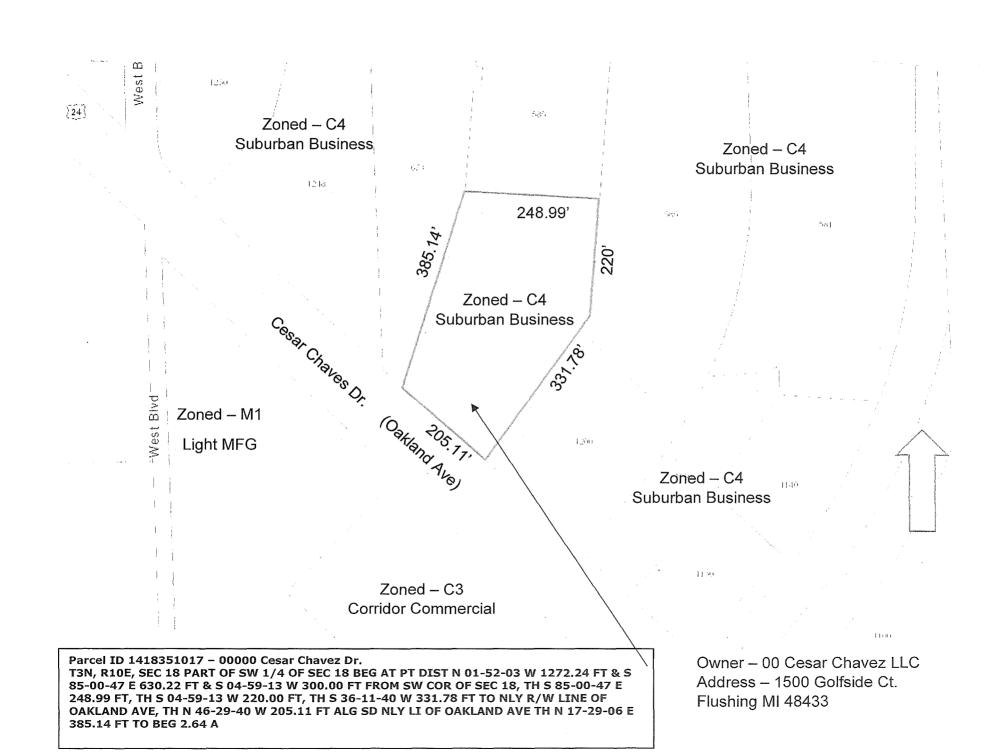
Acting in the Gounty of Lewell

Noted Public, Oakland County, Michigan My Commission Expires: 3-5-25

EXHIBIT A

PARCEL 14-18-351-017

PART OF THE SW ¼ OF SECTION 18, T3N, R10E, CITY OF PONTIAC, OAKLAND COUNTY, MICHIGAN. DESCRIBED AS BEGINNING AT A POINT LOCATED N 01°52′03" W 1272.24 FT & S 85°00′47" E 630.22 FT & S 04°59′13" W 300.00 FT FROM THE SW CORNER OF SAID SECTION18, T3N, R10E; TH S 85°00′47" E 248.99 FT; TH S 04°59′13" W 220.00 FT; TH S 36°11′40" W 331.78 FT TO THE NORTHERLY RIGHT-OF-WAY LINE OF CESAR E. CHAVEZ AVENUE; TH N 46°29′40" W 205.11 FT ALONG SAID RIGHT-OF-WAY; TH N 17°29′06" E 385.14FT TO THE POINT OF BEGINNING. CONTAINING 2.64 ACRES. SUBJECT TO EASEMENTS & RESTRICTIONS OF RECORD, IF ANY.



Additional statement to be added to zoning application As a condition to the rezoning, the proposed parcel 64-14-18-351-017 owned by 00 Cesar Chavez LLC will revert back to the current zoning district if a properly licensed cannabis facility is not operating and not open to the public within three years from date of Pontiac City Council approval Zoning Map Amendment 2019 That was approved and passed on April 9th 2019

Lesh Shkreli Owner 00 Cesar Chavez LLC 12/30/2019

Jesh Skreli

#9 RESOLUTION



Department of Building Safety & Planning PLANNING DIVISION

47450 Woodward Ave | PONTIAC, MICHIGAN 48342-5809 TELEPHONE: 248.758.2800 | FAX: 248.758.2827

Mayor Deirdre Waterman

70:

HONORABLE MAYOR COUNCIL PRESIDENT AND CITY COUNCIL

FROM:

VERN GUSTAFSSON, PLANNING MAHAGER

THROUGH THE OFFICE OF DEPUTY MAYOR JANE BAIS-DISESSA

SUBJECT:

ZMA 19-13

ZONING MAP AMENDMENT WITH CONDITIONS

STEVEN ORI

675 CESAR CHAVEZ | PIN 64-14-19-429-013

C-1 LOCAL BUSINESS TO C-3 CORRIDOR COMMERCIAL PROPOSED MEDICAL MARIHUANA PROVISIONING CENTER

DATE:

JANUARY 9, 2020

The City of Pontiac is in receipt of application ZM4 19-13 for a Zoning Map Amendment (rezoning) with conditions per Section 6.807 of the Zoning Ordinance for parcel Number 64-14-19-429-013. The site is located on the east side of Cesar Chavez [Business Route 24], between W. Montcalm Street and Lounsbury Avenue. Steven Ori, the applicant requests a rezoning from C-1 Local Business to C-3 Corridor Commercial. The rezoning would ensure that the proposed Medical Marihuana Provisioning Center is properly zoned. At the January 8, 2020 meeting the Planning Commission recommended to City Council the approval of this Zoning Map Amendment with Conditions.

Summary

- 1. The applicant requests rezoning the subject site from C-1 Local Business to C-3 Corridor Commercial.
- 2. The Master Plan identifies the subject site as Entrepreneurial: Industrial, Commercial & Green. The proposed zoning designation is consistent with this future land use designation.
- 3. The subject property is compatible with C-3 zoning standards.
- 4. If the Zoning Map Amendment is approved, the applicant would be required to comply with Article 5, Chapter 2, and Section 6.204 Site Plan Review of the Pontiac Zoning Ordinance, In addition, ensure all requirements to the Medical Marihuana Zoning Ordinance [Ordinance 2363] are met and obtain a Medical Marihuana license from the City of Pontiac and the state.
- 5. The applicant submitted a condition to the rezoning that the rezoned parcel will revert back to the current zoning district if a properly licensed cannabis facility is not operating and not open to the public within three years from date of Pontiac City Council approval of Zoning Map Amendment with Conditions.

Master Plan

According to the City's 2014 Master Plan Update, Pontiac is staking a claim to a new destiny. It is a City with extraordinary assets and bright economic prospects on which to build a revised destiny with new retail/commercial development. It is with this spirit that is embedded in the Master Plan update.

The subject site is designated as Entrepreneurial: Industrial, Commercial & Green land use category. The primary goal of this category is to provide flexibility that encourages diverse uses in the City. Areas to the north and south are also planned as Entrepreneurial: Industrial, Commercial & Green. Area to the east is planned as Traditional Neighborhood Residential, while Industrial/Manufacturing land use category is designated to the west.

The Zoning Map Amendment request complies with the requirements found within the Master Plan's Entrepreneurial District classification, which is to provide flexibility that encourages the adaptive re-use of properties around the City and located in the Medical Marihuana Overlay District described in Ordinance 2363 – Medical Marihuana Zoning Ordinance.

Medical Marihuana Overlay District

Based on our technical review of the proposed rezoning, the subject site is located in the Cesar Chavez Medical Marihuana Overlay District. In consideration of the proposed rezoning from C-1 Local Business to C-3 Corridor Commercial zoning district, the following Medical Marihuana uses; Provisioning Center, Safety Compliance and Secure Transporter facilities can be located on this site, if all Medical Marihuana buffer distance requirements are met and obtain a Medical Marihuana license from the City of Pontiac and the state.

Existing Zoning Districts

Properties to the north and south are zoned C-3 Corridor Commercial and C-1 Local Business. East of subject site is zoned R-1 One Family Dwelling. West of the site is zoned M-1 Light Manufacturing. The proposed Zoning Map Amendment provides a balance between various commercial zoned areas.

Rezoning Criteria

The Pontiac Planning Commission must consider any of the following criteria [section 6.8C4, A-J] that apply to the rezoning application in making findings, recommendations, and a decision to amend the Official Zoning Map [Section 6.804]. Additionally, the section also stipulates that the Planning Commission may also consider other factors that are applicable to the application, but are not listed among the ten criteria. To assist in the evaluation of these and other criteria, we offer the following findings of fact for your consideration.

Section 6.804 provides review criteria for the Planning Commission to utilize in making its findings, recommendations, and formulating a decision. The ten stated criteria are listed below with our findings:

1. Consistency with the goals, policies and objectives of the Master Plan and any sub-area plans. If conditions have changed since the Master Plan was adopted, consistency with recent development trends in the area shall be considered.

The subject site will conform to the goals and objectives included in the City's Master Plan. The Master Plan created Entrepreneurial districts to redevelop and encourage adaptive reuse of properties to allow various intensity of commercial uses located within specific areas and foster the economic development rebirth of the Cesar Chavez Corridor.

2. Compatibility of the site's physical, geological, hydrological and other environmental features with the uses permitted in the proposed zoning district.

The site has been cleared so it's geological, hydrological, and other environmental features are no longer present on the site.

3. Evidence the applicant cannot receive a reasonable return on investment through developing the property with one (1) or more of the uses permitted under the current zoning.

The existing site itself is not conducive to develop as a local business use. It is clear that the small parcel could not provide a reasonable return on investment.

4. Compatibility of all the potential uses allowed in the proposed zoning district with surrounding uses and zoning in terms of land suitability, impacts on the environment, density, nature of use, traffic impacts, aesthetics, infrastructure and potential influence on property values.

The development of a Medical Marihuana Provisioning Center is compatible with uses allowed within the C-3 zoning district and should not negatively impact density, traffic or property values.

5. The capacity of the City's utilities and services sufficient to accommodate the uses permitted in the requested district without compromising the health, safety and welfare of the City.

The City's utilities does have capacity and services will be sufficient to accommodate the proposed Medical Marihuana Provisioning Center and not compromise the City's health, safety, and welfare.

6. The capability of the street system to safely and efficiently accommodate the expected traffic generated by uses permitted in the requested zoning district.

Cesar Chavez [8usiness Route 24] is a Trunkline owned by the Michigan Department of Transportation. The proposed development will not impact the ability of this state Trunkline and adjoining roads to handle potential traffic.

7. The boundaries of the requested rezoning district are reasonable in relationship to surroundings and construction on the site will be able to meet the dimensional regulations for the requested zoning district.

The boundaries of the rezoning are reasonable in relationship to surroundings and zoning district dimensional requirements.

8. If a rezoning is appropriate, the requested zoning district is considered to be more appropriate from the City's perspective than another zoning district.

With all the previous findings of fact, the boundaries of the proposed C-3 zoning district are reasonable from the City's perspective and comply with the vision found in the City's Master Plan.

9. If the request is for a specific use, rezoning the land is considered to be more appropriate than amending the list of permitted or special land uses in the current zoning district to allow the use.

It would be inappropriate to amend the zoning text for C-1 Local Business zoning district with its primary goal to create settings for commercial development to allow a Medical Marihuana Provisioning Center, retail facilities within the C-1 zoning district.

10. The requested rezoning will not create an isolated or incompatible zone in the neighborhood.

The proposed rezoning does not create an incompatible 'spot zone' within the area and it proposes reasonable continuation of corridor Commercial zoning to the north and south.

ZMA 19-13 – Zoning Map Amendment with Conditions Parcel: 64-14-19-429-013

Resolution

Whereas, The City has received an application for a Zoning Map Amendment with Conditions for 676 Cesar Chavez, identified as PIN 64-14-19-429-013 from Steven Ori for the rezoning of the aforementioned parcel; and

Whereas, The Planning Division has reviewed the applicant's rezoning request in regards to the City's Master Plan and the request conforms to the goals and vision contained within the plan; and

Whereas, The Planning Division has reviewed the applicant's rezoning request and the requirements set forth by Section 6.804 of the Zoning Ordinance, and the Planning Division has determined the aforementioned request and proposed intended use of the property complies with the City of Pontiac Zoning Ordinance; and

Whereas, In accordance with the procedures outlined in the Zoning Ordinance, Sections 6.802 as it relates to Zoning Map Amendments, the request has undergone the required: Technical Review, Public Hearing, and Planning Commission Recommendation; and

Whereas, On January 8, 2020, a Public Hearing was held, and in consideration of public opinion, the Planning Commission recommends City Council approve the Zoning Map Amendment with Conditions request for 676 Cesar Chavez, approving the change from the current C-1 Local Business zoning district to C-3 Corridor Commercial zoning district with Conditions; and

Now Therefore, Be It Resolved, That the City Council for the City of Pontiac approve the Planning Commission recommendation for the Zoning Map Amendment with Conditions (ZMA 19-13) request for 676 Cesar Chavez, also known as Parcel No. 64-14-19-429-013 to amend the current site zoning from C-1 Local Business to C-3 Corridor Commercial zoning district with Conditions.



Department of Building Safety & Planning PLANNING DIVISION

47450 Woodward Ave | PONTIAC, MICHIGAN 48342-5009 TELEPHONE: 248.758.2800 | FAX: 243.758.2627

Mayor Deirdre Waterman

TO:

PONTIAC PLANNING COMMISSION

FROM:

VERN GUSTAFSSON, PLANNING MANAGER

PLANNING DIVISION

SUBJECT:

ZMA 19-13

ZONING MAP AMENDMENT WITH CONDITIONS

STEVEN ORI

676 CESAR CHAVEZ | PIN 64-14-19-429-013

C-1 LOCAL BUSINESS TO C-3 CORRIDOR COMMERCIAL PROPOSED MEDICAL MARIHUANA PROVISIONING CENTER

DATE:

DECEMBER 26, 2019

The City of Pontiac is in receipt of application ZMA 19-13 for a Zoning Map Amendment [rezoning] with conditions per Section 6.807 of the Zoning Ordinance for parcel Number 64-14-19-429-013. The site is located on the east side of Cesar Chavez [Business Route 24], between W. Montcalm Street and Lounsbury Avenue. Steven Ori, the applicant requests a rezoning from C-1 Local Business to C-3 Corridor Commercial. The rezoning would ensure that the proposed Medical Marihuana Provisioning Center is properly zoned. In accordance with Section 6.802 of the City Zoning Ordinance, the request for Zoning Map Amendment requires a technical review, Public Hearing, recommendation by the Planning Commission, and a final decision by City Council.

Summary

- 1. The applicant requests rezoning the subject site from C-1 Local Business to C-3 Corridor Commercial.
- 2. The Master Plan identifies the subject site as Entrepreneurial: Industrial, Commercial & Green. The proposed zoning designation is consistent with this future land use designation.
- 3. The subject property is compatible with C-3 zoning standards.
- 4. If the Zoning Map Amendment is approved, the applicant would be required to comply with Article 6, Chapter 2, and Section 6.204 Site Plan Review of the Pontiac Zoning Ordinance, In addition, ensure all requirements to the Medical Marihuana Zoning Ordinance [Ordinance 2363] are met and obtain a Medical Marihuana license from the City of Pontiac and the state.
- 5. The applicant submitted a condition to the rezoning that the rezoned parcel will revert back to the current zoning district if a properly licensed cannabis facility is not operating and not open to the public within three years from date of Pontiac City Council approval of Zoning Map Amendment with Conditions.

Master Plan

According to the City's 2014 Master Plan Update, Pontiac is staking a claim to a new destiny. It is a City with extraordinary assets and bright economic prospects on which to build a revised destiny with new retail/commercial development. It is with this spirit that is embedded in the Master Plan update.

The subject site is designated as Entrepreneurial: Industrial, Commercial & Green land use category. The primary goal of this category is to provide flexibility that encourages diverse uses in the City. Areas to the north and south are also planned as Entrepreneurial: Industrial, Commercial & Green. Area to the east is planned as Traditional Neighborhood Residential, while Industrial/Manufacturing land use category is designated to the west.

The Zoning Map Amendment request complies with the requirements found within the Master Plan's Entrepreneurial District classification, which is to provide flexibility that encourages the adaptive re-use of properties around the City and located in the Medical Marihuana Overlay District described in Ordinance 2363 – Medical Marihuana Zoning Ordinance.

Medical Marihuana Gverlay District

Based on our technical review of the proposed rezoning, the subject site is located in the Cesar Chavez Medical Marihuana Overlay District. In consideration of the proposed rezoning from C-1 Local Business to C-3 Corridor Commercial zoning district, the following Medical Marihuana uses; Provisioning Center, Safety Compliance and Secure Transporter facilities can be located on this site, if all Medical Marihuana buffer distance requirements are met and obtain a Medical Marihuana license from the City of Pontiac and the state.

Existing Zoning Districts

Properties to the north and south are zoned C-3 Corridor Commercial and C-1 Local Business. East of subject site is zoned R-1 One Family Dwelling. West of the site is zoned M-1 Light Manufacturing. The proposed Zoning Map Amendment provides a balance between various commercial zoned areas.

Rezoning Criteria

The Pontiac Planning Commission must consider any of the following criteria [section 6.804, A-J] that apply to the rezoning application in making findings, recommendations, and a decision to amend the Official Zoning Map [Section 6.804]. Additionally, the section also stipulates that the Planning Commission may also consider other factors that are applicable to the application, but are not listed among the ten criteria. To assist in the evaluation of these and other criteria, we offer the following findings of fact for your consideration.

Section 6.804 provides review criteria for the Planning Commission to utilize in making its findings, recommendations, and formulating a decision. The *ten stated criteria* are listed below with our findings:

1. Consistency with the goals, policies and objectives of the Master Plan and any sub-area plans. If conditions have changed since the Master Plan was adopted, conditions with recent development trends in the area shall be considered.

The subject site will conform to the goals and objectives included in the City's Master Plan. The Master Plan created Entrepreneurial districts to redevelop and encourage adaptive reuse of properties to allow various intensity of commercial uses located within specific areas and foster the economic development rebirth of the Cesar Chavez Corridor.

2. Compatibility of the site's physical, geological, hydrological and other environmental features with the uses permitted in the proposed zoning district.

The site has been cleared so it's geological, hydrological, and other environmental features are no longer present on the site.

3. Evidence the applicant cannot receive a reasonable return on investment through developing the property with one (1) or more of the uses permitted under the current zoning.

The existing site itself is not conducive to develop as a local business use. It is clear that the small parcel could not provide a reasonable return on investment.

4. Compatibility of all the potential uses allowed in the proposed zoning district with surrounding uses and zoning in terms of land suitability, impacts on the environment, density, nature of use, traffic impacts, aesthetics, infrastructure and potential influence on property values.

The development of a Medical Marihuana Provisioning Center is compatible with uses allowed within the C-3 zoning district and should not negatively impact density, traffic or property values.

- 5. The capacity of the City's utilities and services sufficient to accommodate the uses permitted in the requested district without compromising the health, safety and welfare of the City. The City's utilities does have capacity and services will be sufficient to accommodate the proposed Medical Marihuana Provisioning Center and not compromise the City's health, safety, and welfare.
- 6. The capability of the street system to safely and efficiently accommodate the expected traffic generated by uses permitted in the requested zoning district.

Cesar Chavez [Business Route 24] is a Trunkline owned by the Michigan Department of Transportation. The proposed development will not impact the ability of this state Trunkline and adjoining roads to handle potential traffic.

7. The boundaries of the requested rezoning district are reasonable in relationship to surroundings and construction on the site will be able to meet the dimensional regulations for the requested zoning district.

The boundaries of the rezoning are reasonable in relationship to surroundings and zoning district dimensional requirements.

- 8. If a rezoning is appropriate, the requested zoning district is considered to be more appropriate from the City's perspective than another zoning district.
 - With all the previous findings of fact, the boundaries of the proposed C-3 zoning district are reasonable from the City's perspective and comply with the vision found in the City's Master Plan.
- 9. If the request is for a specific use, rezoning the land is considered to be more appropriate than amending the list of permitted or special land uses in the current zoning district to allow the use. It would be inappropriate to amend the zoning text for C-1 Local Business zoning district with its primary goal to create settings for commercial development to allow a Medical Marihuana Provisioning Center, retail facilities within the C-1 zoning district.
- 10. The requested rezoning will not create an isolated or incompatible zone in the neighborhood.

 The proposed rezoning does not create an incompatible 'spot zone' within the area and it proposes reasonable continuation of corridor Commercial zoning to the north and south.

Recommendation

Per the review requirements found in Section 6.804 of the Zoning Ordinance and our findings, we suggest that the Planning Commission consider recommending to City Council the request from Steven Ori to rezone Parcel Number 64-14-19-429-013 [application ZMA 19-13] from C-1 Local Business to C-3 Corridor Commercial with conditions.

| Technical. | Assessment of Site MMOD And Zoning Map Amendment |
|--------------|--|
| Zoning I | Map Amendment Site Assessment |
| Name of I | Development: Pure Life Solutions |
| Name of A | Applicant: Steven Ori |
| Contact at | /for site (Name, Tel): 248-855-5443 |
| Address 8 | Zoning for Development 676 Cesar E. Chavez Ave. |
| | Zoning Change: C-1 Local Commercial |
| | Use: Medical Marijuana Facilities |
| Adjacent I | Property Zoning: |
| North: | C-1 Local Commercial |
| South: | C-3 Corridor Commercial |
| East: | R-1 Residential Dwelling |
| West: | M-2 Heavy Manufacturing |
| | |
| Proposal * | 1 Buffer Measurements |
| | or outside MM Overlay District: Overly Area . Non-Overlay Area |
| If located i | in Overlay District, what is the district?: Cesar Chavez |
| Nearest Sc | chool Facility: Name:ft |
| Nearest Pa | ark Facility: Name: Lakeside Park Distance: >500 ft |
| Nearest Re | eligious Property: Name: $\frac{N/A}{N/A}$ Distance: $\frac{>500}{10}$ ft nild Care Facility: Name: $\frac{N/A}{N/A}$ Distance: $\frac{>500}{10}$ ft |
| Nearest Ch | nild Care Facility: Name: $\frac{N/A}{}$ Distance: $\frac{>500}{}$ ft |

454 ...



Application for Zoning Map Amendment

City of Pontiac

Office of Land Use and Strategic Planning

47450 Woodward Ave, Pontiac, MI 48342

T: 248.758.2800

F: 248.758.2827

| Property/1 | Project Address: 676 Cesar E Chavez Ave. | Office Use Only | |
|--|---|--|--|
| Sidwell Nu | | PF Number: | |
| Date: 08/1 | 5/2019 | | |
| | | | |
| Planning at least respects we consideration review process | | mmission meeting. Applications must be complete in ey etc. Planning staff will schedule the application for | |
| | | | |
| Name | Steven Ori | A | |
| Address | 4905 Seasons Ct. | | |
| City | Troy | | |
| State | Michigan | | |
| ZIP Code | 48098 | | |
| Telephone | Main: Cell: 248-855-5 | 5443 Fax: | |
| E-Mail | steve@franksliquorstore.com | | |
| Name of P The subject | t property is location at 676 Cesar Chavez on to Montcalm St. | he N / S / E / W side of East | |
| | rty is zoned: C1 | | |
| The prope | | | |
| The prope | rty is zoned: C1 | - | |
| The prope Proposed 2 It is propo | rty is zoned: C1 Zoning District: C3 | arijuana Provisioning Center | |

| | | Fax: |
|--|--|---|
| Novi Michigan 48377 Maln: Antooyousef@gmai Owner | l.com | Fax: |
| Michigan 48377 Main: Antooyousef@gmai Owner | l.com | Fax: |
| 48377 Main: Antooyousef@gmail Owner | l.com | Fax: |
| Main: Antooyousef@gmai Owner | l.com | Fax: |
| Antooyousef@gmai | l.com | Fax: |
| X Owner_ | l.com | |
| | | |
| , sketches, site plans, v | ollowing purpose (provide as vritten documents, etc.). | |
| | | |
| | | |
| No. 10. 10. 11. 11. 11. 11. 11. 11. 11. 11 | | |
| amendment is approver the property rights is in the MMOD Cesar Classes including Provisioning Commercial | ved and why such change will of other persons located in the havez Overlay District, which is some Centers. The C-1 zones are Ling Centers District, both within the | not be detrimental to the public ne vicinity of the site. pecifically zoned for Medical .ocal Business Mixed Use District e same mixed use designation. |
| designation would be veri | | |
| 100= | | |
| | , sketches, site plans, vapplying for a Medical Marcel is designated as a Correct Pontiac's Medical Marijonenter Standard Operating Confor the Zoning Maramendment is approved in the MMOD Cesar Consessincluding Provisionare Corridor Commercial | applying for a Medical Marijuana Provisioning Center licentarcel is designated as a C1 classification and needs to be a Pontiac's Medical Marijuana zoning ordinance. Site plans center Standard Operating Plan and design markups of the process of the provisioning Map Amendment, particularly the amendment is approved and why such change will or the property rights of other persons located in the is in the MMOD Cesar Chavez Overlay District, which is some including Provisioning Centers. The C-1 zones are Lare Corridor Commercial Mixed Use District, both within the designation would be consistent with the overall MMOD over |

ADDENDUM FOR APPLICANT STEVEN ORI – PURE LIFE SOLUTIONS

The proposed will be used for the following purpose (provide as much detail as possible with photographs, sketches, site plans, written documents, etc.).

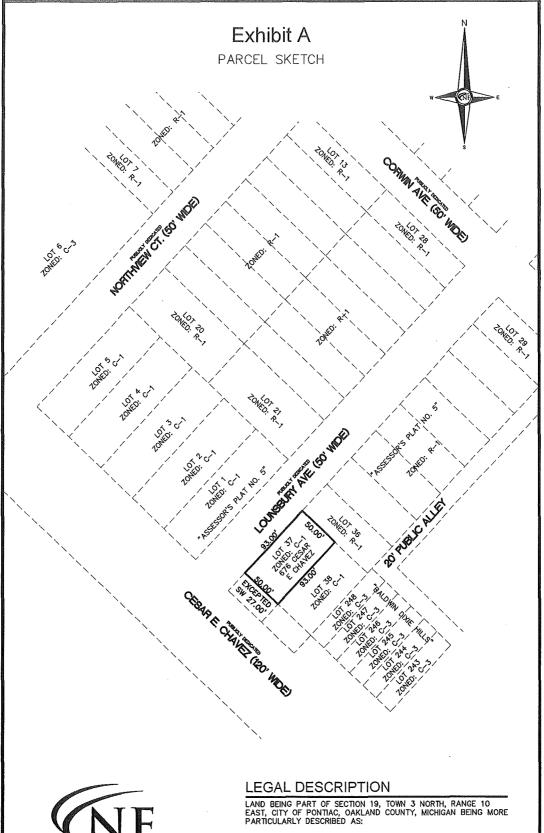
Steve Ori is applying for a Medical Marijuana Provisioning Center license at 676 Cesar E. Chavez Ave. The current parcel is designated as a C-1 classification and needs to be a C-3 designation to meet zoning compliance for Pontiac's Medical Marijuana zoning ordinance. Site plans are forthcoming including the Provisioning Center Standard Operating Plan and design markups of the proposed facility.

State the reason for the Zoning Map Amendment, particularly the manner in which the City will benefit if the amendment is approved and why such change will not be detrimental to the public welfare and/or the property rights of other persons located in the vicinity of the site.

This property is in the MMOD Cesar Chavez Overlay District, which is specifically zoned for Medical Marijuana licenses including Provisioning Centers. The C-1 zones are Local Business Mixed-Use District and C-3 zones are Corridor Commercial Mixed-Use District, both within the same mixed-use designation. Changing the designation of 676 Cesar Chavez Ave. would be consistent with the overall MMOD overlay district application for Medical Marijuana facilities. It is 2 parcels away from current C-3 zoned parcels and would be consistent with the neighboring retail commercial businesses on the eastern side of Cesar Chavez Ave. We don't see any detriment to the public welfare or the infringement of neighboring property rights as only 6 parcels of the commercial strip facing Cesar Chavez are C-1 zoned and the remaining are C-3 zoned.

In addition to the direct benefit from changing the zoning designation, applicant is interested in purchasing the property next door and demolish it for additional parking. This adds value to the 676 Cesar Chavez development and repurpose a property to support a new business venture.

As a condition to the rezoning, the rezoned parcel or property will revert back to the current zoning district if a properly licensed cannabis facility is not operating and not open to the public within three years from date of Pontiac City Council approval Zoning Map Amendment.






ENGINEERS NOWAK & FRAUS ENGINEERS 46777 WOODWARD AVE. PONTIAC, MI 48342-5032 TEL. (248) 332-7931

FAX. (248) 332-8257

LOT 37, EXCEPT THE SOUTHWESTERLY 27 FEET OF "ASSESSOR'S PLAT NO. 5", AS RECORDED IN LIBER 1A, PAGE 5 OF PLATS, OAKLAND COUNTY RECORDS

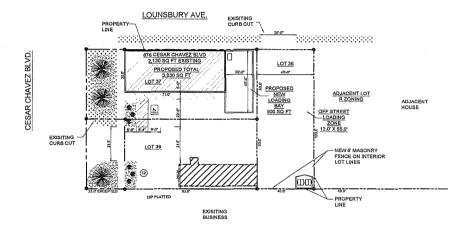
SCALE DATE DRAWN JOB NO. SHEET 1" = 80' 12-30-2019 AJE L455 1 of 1



PROPERTY REZONING SUBMITTAL FOR LOTS 36-38 FROM C1 TO C3 PURE LIFE SOLUTIONS

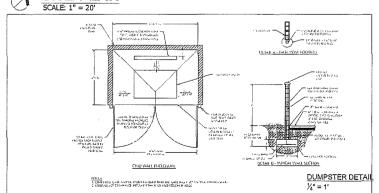
MEDICAL MARIHUANA PROVISIONING CENTER 676 Cesar Chavez Blvd. Pontiac, MI

ADJACENT BUILDING



SITE PLAN

SHE WICH (4") DEPT





DRAWING INDEX:

A1 SITE PLAN AND DATA A2 FLOOR PLAN

AS LIFE SAFETY PLAN

A4 SECURITY AND WASTE PLAN

AS FLEVATIONS

LEGAL DESCRIPTION:

LOT 30 # PART OF THE 140 OF SECTION 18, TOWN 3 NORTH, RANGE 10

EAST, ASSESSORS FLAT NO. 5, RECORDED IN LIBER 1 OF THE
CITY OF PORTING, OMDAND COUNTY, MICHIGAN
(MACANT RESIDENTIAL DOT)

LOT 37 = EXCEPT THE SOUTHWESTERLY 27 FEET THEREOF, ASSESSORS PLAT NO. 5 (676 CEASAR CHAVEZ DR.

LOT 38 = EXCEPT THE SOUTHWESTERLY 27 FEET THEREOF, ASSESSORS PLAT NO. 5 (670 CEASAR CHAVEZ DR.

SITE DATA: ZONING: EXISTING CZ, PROPOSED CS LOT 36 = 4,000 SQ FT LOT 37 = 4,850 SQ FT LOT 38 = 4,850 SQ FT PROPOSED TOTAL = 13,300 SQ FT

BUILDING DATA

EXISTING BUILDING = 2,130 SQ FT

PROPOSED BUILDING = 3930 SQ FT

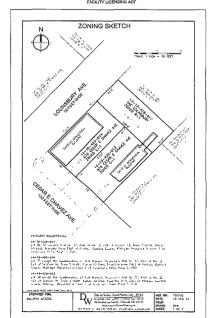
USE GROUP B

1 PERSON 700 Sq. ft. Q.000200 = 16)

OCCLIPANT LOAD = 16 PEOPLE

PARKING REQUIRED: 1 SPACE PER 200 sq. It. (3,000 /200) PARKING REQUIRED = 16 SPACES PARKING PROVIDED = 18 SPACES

CODE REFERENCES
2018 CITY OF PONTIAC LOCAL ORDINANCES
2018 MICHIGAN MEDICAL MARJUANA
FACILITY LICENSING ACT



LICENSE: GIOVANNI LAVIGNE

41000 WOODWARD AVE. SUITE 350 EAST BLOOMFIELD HILLS, MI 48304

586 242 1525

SSUED FOR: Rezening Submitte

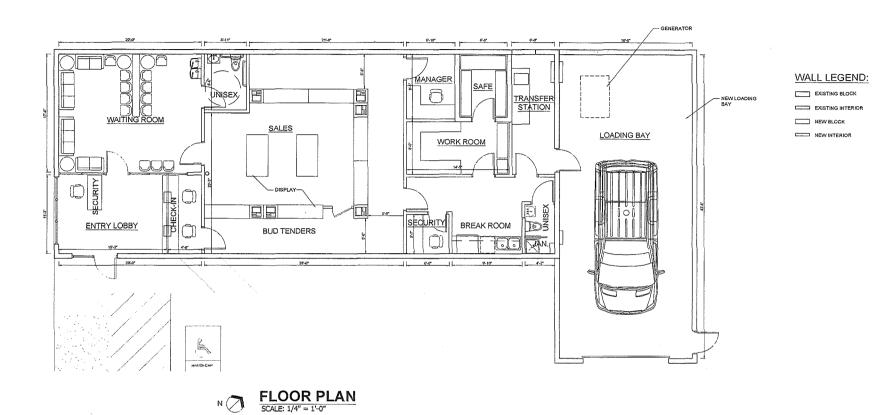
PURE LIFE SOLUTIONS
MEDICAL MARIHUANA
PROVISIONING CENTER

SITE PLAN & DATA

DRAWN: RR, JR CHECKED: GL

SHEET No.

A1



GIOVANNI LAVIGNE VIGNE 41000 WOODWARD AVE. SUITE 350 EAST BLOOMFIELD HILLS, MI 48304 586.242.1525 ISSUED FOR: Rezoning Submittal PROJECT: PURE LIFE SOLUTIONS MEDICAL MARIHUANA PROVISIONING CENTER 676 Cesar Chavez Pontiac, MI.

LICENSE:

40247

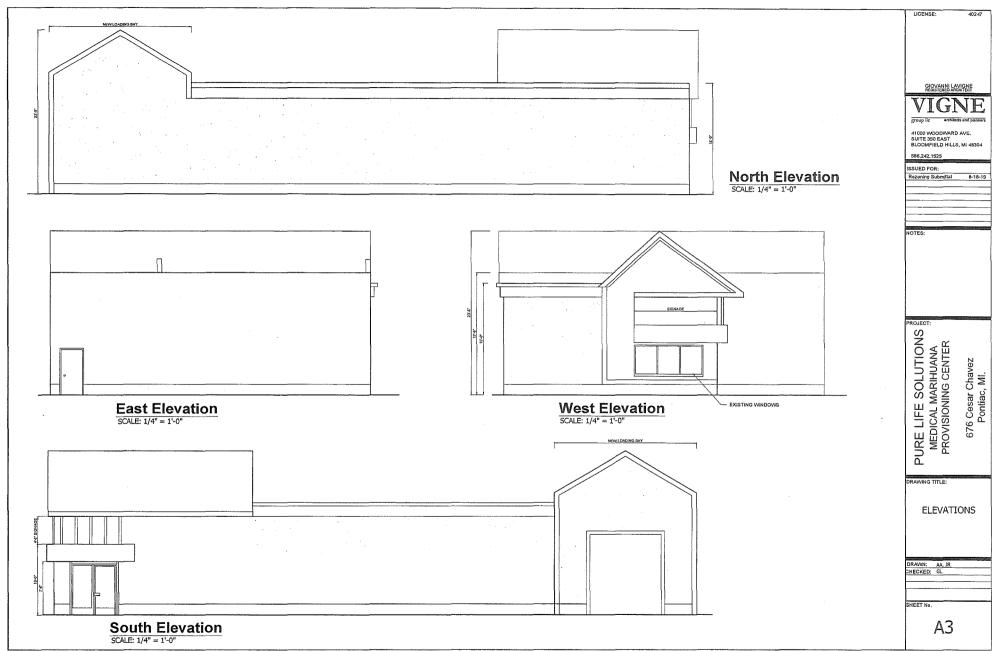
DRAWING TITLE:

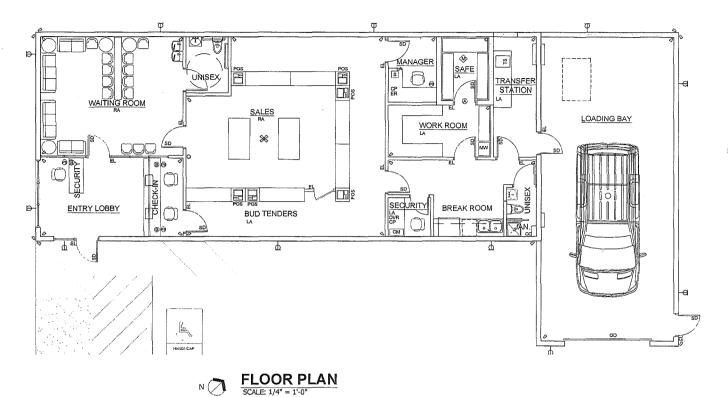
FLOOR PLAN

DRAWN: RR, JR, AA CHECKED: GL

SHEET No.

A2





LEGEND:

- PANIC BUTTON
- (B) DOOR BUZZER
- CCVC CAMERA
- EXIT SIGN
- MOTION SENSOR
- S SAFE
- SD STEEL DOOR
- CM CAMERA MONITOR
- DVR SURVEILLANCE DIGITAL VIDEO RECORDER
- MW SECURED MEDICAL WASTE
- CC SECURED CLEANING CHEMICALS
- CP COLOR PRINTER
- EL ELECTRIC CONTROLLED LOCK
- SG SECURITY GUARD
- ER EMPLOYEE / RECORDS
- RA RESTRICTED ACCESS
- LA LIMITED ACCESS
- OD OVERHEAD DOOR
- ALARMED DOOR
- TS TRANSFER SCALE
- POS POINT OF SERVICE

DISPOSAL PLAN

- MARIHUANA WASTE WILL BE SECURED IN A LOCKED ROOM, CABINET OR TRASH ENCLOSURE.
- MARIHUANA WASTE TO BE SHREDDED & MIXED WITH 50% GENERAL TRASH MIN. PRIOR TO LEAVING FACILITY.
- 3. ANY MARIHUANA THAT DOES NOT MEET QUALITY STANDARDS WILL BE DISPOSED TO PREVENT DIVERSION OF INGESTION /PROCESSING BY ANY PERSON OR ANTIMAL
- MARIHUANA WASTE WILL NOT BE BE BURNED OR FLUSHED INTO THE SEWAGE / STORM SYSTEM.
- LIQUID / RESIN MARIHUANA WASTE TO BE DISPOSED IN COMPLIANCE WITH APPLICABLE WATER QUALITY CONTROL STATUES AND REGULATIONS.
- RECYCLABLE PLASTIC WASTE WILL BE COLLECTED BY A 3RD PARTY.
- . ALL BUSINESS / CUSTOMER PAPER WASTE WILL BE SHREDDED PAPER WASTE CAN BE MIXED WITH MARIHUANA WASTE.

SECURITY PLAN:

- THE FACILITY WILL OPERATE AS MARIJUANA GROW FACILITY CLASS C LICENSE AND PROCESSING FACILITY BUSINESSES LICENSED BY THE STATE OF MICHIGAN AND SUBJECT TO LOCAL ORDINANCES.
- 2. ALL EXTERIOR DOORS WILL HAVE CAMERA COVERAGE.
- ALL WINDOWS WILL HAVE SECURITY ALARMS.
- EXTERIOR LIGHTING WILL HAVE NIGHT
 LIGHT SENSORS
- STAFF WILL RECORD ALL ACTIVITIES.
- ALL EMPLOYEE DOCUMENTS WILL BE SECURED IN A LOCKED CABINET.
- THIS PLAN IS ILLUSTRATIVE IN NATURE, COORDINATE WITH AND DEFER TO SECURITY SYSTEM VENDOR'S DRAWINGS AND SPECIFICATIONS.

GIOVANNI LAVIGNE 41000 WOODWARD AVE. SUITE 350 EAST BLOOMFIELD HILLS, MI 48304 586.242.1525 ISSUED FOR: Rezoning Submittal PROJECT: PURE LIFE SOLUTIONS
MEDICAL MARIHUANA
PROVISIONING CENTER 6 Cesar Chavez Pontiac, MI.

LICENSE:

40247

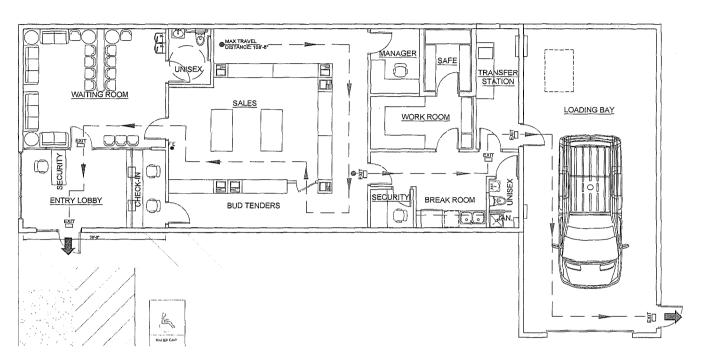
DRAWING TITLE:

SECURITY AND WASTE PLAN

| Market Control | | AYMONDOON AND REPORTED |
|----------------|----|------------------------|
| :NWA | AA | |
| ECKED; | GL | |
| | | |
| | | |

SHEET No.

A4



DNE (1) HOUR
RATED PARTITION
TYPO (2) HOUR
RATED PARTITION
YO MIN FIRE
DOOR
FE FIRE
EXTINGUISHER
EXTINGUISHER
LIGHTINGN W/
EXTENSION W/
LIGHTING USHER
EXTENSION W/
LIGHTING USHER
EXTENSION W/
LIGHTING USHER
EXTENSION W/

DF NET ECCUPANT TAG

GRDSS BCCUPANT TAG

LIFE SAFETY LEGEND

NAME NO. ROOM TAG

DISCHARGE EXIT

GIOVANNI LAVIGNE

LICENSE:

VIGNE

40247

41000 WOODWARD AVE. SUITE 350 EAST BLOOMFIELD HILLS, MI 48304

586.242.1525

ISSUED FOR: Rezoning Submittal

PURE LIFE SOLUTIONS

676 Cesar Chavez Pontiac, MI.

DRAWING TITLE:

LIFE SAFETY PLAN

DRAWN: AA CHECKED: GL

SHEET No.

A5

FLOOR PLAN
SCALE: 1/4" = 1'-0"

#10 RESOLUTION



Department of Building Safety & Planning PLANNING DIVISION

47450 Woodward Ave | PONTIAC, MICHIGAN 48342-5009 TELEPHONE: 248.758.2800 | FAX: 248.758.2827

Armor Deirdre Waterman

TO:

HONORABLE MAYOR, COUNCIL PRESIDENT AND CITY COUNCIL

FROM:

VERN GUSTAFSSON, PLANNING MANAGER

THROUGH THE OFFICE OF DEPUTY MAYOR JAME BAIS-DISESSA

SUBJECT:

ZMA 19-14

RESOULTION TO APPROVE ZONING MAP AMENDMENT

WITH CONDITIONS RAMON DENT

114 W. WALTON SLVD | PIN 54-14-08-380-027

C-1 LOCAL BUSINESS TO C-3 CORRIDOR COMMERCIAL PROPOSED MEDICAL MARIHUANA PROVISIONING CENTER

DATE:

JANUARY 9, 2020

The City of Pontiac is in receipt of application [ZMA 19-14] for a Zoning Map Amendment [rezoning] with conditions per Section 6.807 of the Pontiac Zoning Ordinance for parcel number 64-14-08-380-027. The site is located on the north side of W. Walton Blvd, between Hollywood Avenue and Carlisle Street. Ramon Dent, the applicant requests a rezoning from C-1 Local Business to C-3 Corridor Commercial. The rezoning would ensure that the proposed Medical Marihuana Provisioning Center is properly zoned. At the January 8, 2020 meeting the Planning Commission recommended to City Council the approval of this Zoning Map Amendment with Conditions.

Summary

- 1. The applicant requests rezoning the subject site from C-1 Local Business to C-3 Corridor Commercial.
- 2. The Master Plan identifies the subject site as Entrepreneurial: Residential, Commercial & Green. The proposed zoning designation is consistent with this future land use designation.
- 3. The subject property is compatible with C-3 zoning standards.
- 4. If the Zoning Map Amendment is approved, the applicant would be required to comply with Article 6, Chapter 2, and Section 6.204 Site Plan Review of the Pontiac Zoning Ordinance, In addition, ensure all requirements to the Medical Marihuana Zoning Ordinance [Ordinance 2363] are met and obtain a Medical Marihuana license from the City of Pontiac and the state.
- 5. The applicant submitted a condition to the rezoning that the rezoned parcel will revert back to the current zoning district if a properly licensed cannabis facility is not operating and not open to the public within three years from date of Pontiac City Council approval of Zoning Map Amendment with Conditions.

Master Plan

According to the City's 2014 Master Plan Update it is a City with extraordinary assets and bright, new economic prospects on which to build a revised destiny with new retail/commercial development. It is with this spirit that is embedded in the Master Plan update.

The subject site is designated as Entrepreneurial: Residential, Commercial & Green mixed-use land use category that allows flexibility in use and form to encourage the positive re-use of marginal commercial property locations around the City. These areas have been identified with the potential to be catalysts for other positive re-investment in the Walton Soulevard Corridor by entrepreneurs to start businesses and create jobs in the process.

Areas to the east and west are also planned as Entrepreneurial: Residential, Commercial & Green. Area to the north is planned as Traditional Neighborhood Residential, while Entrepreneurial: industrial, Commercial & Green land use category is designated to the south.

The Zoning Map Amendment request complies with the requirements found within the Master Plan's Entrepreneurial District classification, which is to spur neighborhood economic development in areas to allow flexibility to attract creative and motivated entrepreneurs and located in the Medical Marihuana Overlay District described in Ordinance 2363 – Medica! Marihuana Zoning Ordinance.

Medical Marihuana Overlay District

Based on our technical review of the proposed rezoning, the subject site is located in the Walton Boulevard Medical Marihuana Overlay District. In consideration of the proposed rezoning from C-1 Local Business to C-3 Corridor Commercial zoning district, the following Medical Marihuana uses; Provisioning Center, Safety Compliance and Secure Transporter facilities may be located on this site, if all requirement of the Medical Marihuana Zoning Ordinance [Ordinance 2363] are met and obtain a Medical Marihuana license from the City of Pontiac and the state.

Existing Zoning Districts

Properties to the east and west are zoned C-3 Corridor Commercial and C-1 Local Business. North of subject site is zoned R-1 One Family Dwelling. South of the site is zoned M-1 Light Manufacturing. The proposed Zoning Map Amendment provides a mix between various commercial zoned areas.

Rezoning Criteria

The Pontiac Planning Commission must consider any of the following criteria [section 6.804, A-J] that apply to the rezoning application in making findings, recommendations, and a decision to amend the Official Zoning Map [Section 6.804]. Additionally, the section also stipulates that the Planning Commission may also consider other factors that are applicable to the application, but are not listed among the ten criteria. To assist in the evaluation of these and other criteria, we offer the following findings of fact for your consideration.

Section 6.804 provides review criteria for the Planning Commission to utilize in making its findings, recommendations, and formulating a decision. The ten stated criteria are listed below with our findings:

 Consistency with the goals, policies and objectives of the Master Plan and any sub-area plans. If conditions have changed since the Master Plan was adopted, consistency with recent development trends in the area shall be considered.

The subject site conforms to the goals and objectives included in the City's Master Plan. The Master Plan created Entrepreneurial districts to develop and encourage adaptive re-use of properties to allow various intensity of commercial uses located within specific areas and foster the rebirth of the Walton Blvd Corridor.

2. Compatibility of the site's physical, geological, hydrological and other environmental features with the uses permitted in the proposed zoning district.

The site is occupied by a commercial use; so it's geological, hydrological, and other environmental features are no longer present on the site.

3. Evidence the applicant cannot receive a reasonable return on investment through developing the property with one (1) or more of the uses permitted under the current zoning.

The applicant did not demonstrate an inability to receive a reasonable return on investment with the existing zoning.

4. Compatibility of all the potential uses allowed in the proposed zoning district with surrounding uses and zoning in terms of land suitability, impacts on the environment, density, nature of use, traffic impacts, cesthetics, infrastructure and potential influence on property values.

The development of a Medical Marihuana Provisioning Center is compatible with surrounding uses and in terms of land suitability, impact on the environment, density, traffic impacts, aesthetics, and infrastructure.

5. The capacity of the City's utilities and services sufficient to accommodate the uses permitted in the requested district without compromising the health, safety and welfare of the City.

The City's utilities have capacity and services will be sufficient to accommodate the proposed Medical Marihuana Provisioning Center and not compromise the City's health, safety, and welfare.

6. The capability of the street system to safely and efficiently accommodate the expected traffic generated by uses permitted in the requested zoning district.

Walton Boulevard is a Major Road under the jurisdiction of the City of Pontiac. The proposed development will not impact the ability of this Major Road and adjoining roads to handle potential traffic.

7. The boundaries of the requested rezoning district are reasonable in relationship to surroundings and construction on the site will be able to meet the dimensional regulations for the requested zoning district.

The boundaries of the rezoning are reasonable in relationship to surroundings and zoning district dimensional requirements.

8. If a rezoning is appropriate, the requested zoning district is considered to be more appropriate from the City's perspective than another zoning district.

With all the previous findings of fact, the boundaries of the proposed C-3 zoning district are reasonable from the City's perspective and comply with the vision found in the City's Master Plan.

- 9. If the request is for a specific use, rezoning the land is considered to be more appropriate than amending the list of permitted or special land uses in the current zoning district to allow the use. It would be inappropriate to amend the zoning text for C-1 Local Business zoning district to allow a Medical Marihuana Provisioning Center, retail facilities within the C-1 zoning district.
- 10. The requested rezoning will not create an isolated or incompatible zone in the neighborhood.

 The proposed rezoning does not create an incompatible 'spot zone' within the area and it proposes reasonable continuation of Corridor Commercial zoning to the east and west.

ZMA 19-14 – Zoning Map Amendment with Conditions Parcel: 64-14-08-380-027

Resolution

Whereas, The City has received an application for a Zoning Map Amendment with Conditions for vacant property, identified as PIN 64-14-08-380-027 from Ramon Dent for the rezoning of the aforementioned parcel; and .

Whereas, The Planning Division has reviewed the applicant's rezoning request in regards to the City's Master Plan and the request conforms to the goals and vision contained within the plan; and

Whereas, The Planning Division has reviewed the applicant's rezoning request and the requirements set forth by Section 6.804 of the Zoning Ordinance, and the Planning Division has determined the aforementioned request and proposed intended use of the property complies with the City of Pontiac Zoning Ordinance; and

Whereas, In accordance with the procedures outlined in the Zoning Ordinance, Sections 6.802 as it relates to Zoning Map Amendments, the request has undergone the required: Technical Review, Public Hearing, and Planning Commission Recommendation; and

Whereas, On January 8, 2020, a Public Hearing was held, and in consideration of public opinion, the Planning Commission recommends City Council approve the Zoning Map Amendment with Conditions request for 114 W. Walton Blvd, approving the change from the current C-1 Local Business zoning district to C-3 Corridor Commercial zoning district with Conditions; and

Now Therefore, Be It Resolved, That the City Council for the City of Pontiac approve the Planning Commission recommendation for the Zoning Map Amendment with Conditions (ZMA 19-14) request for 114 W. Walton Blvd, also known as Parcel No. 64-14-08-380-027 to amend the current site zoning from C-1 Local Business to C-3 Corridor Commercial zoning district with Conditions.



Department of Building Safety & Planning PLANNING DIVISION

47450 Woodward Ave | PONTIAC, MICHIGAN 48342-5009 TELEPHONE: 248.758.2800 | FAX: 248.758.2827

Mayor Deirdre Waterman

TO:

PONTIAC PLANNING COMMISSION

FROM:

VERN GUSTAFSSON, PLANNING MANAGER

PLANNING DIVISION

SUBJECT:

ZMA 19-14

ZONING MAP AMENDMENT WITH CONDITIONS

RAMON DENT

114 W. WALTON BLVD | PIN 64-14-03-380-027

C-1 LOCAL BUSINESS TO C-3 CORRIDOR COMMERCIAL PROPOSED MEDICAL MARIHUANA PROVISIONING CENTER

DATE:

DECEMBER 26, 2019

The City of Pontiac is in receipt of application [ZMA 19-14] for a Zoning Map Amendment [rezoning] with conditions per Section 6.807 of the Pontiac Zoning Ordinance for parcel number 64-14-08-380-027. The site is located on the north side of W. Walton Blvd, between Hollywood Avenue and Carlisle Street. Ramon Dent, the applicant requests a rezoning from C-1 Local Business to C-3 Corridor Commercial. The rezoning would ensure that the proposed Medical Marihuana Provisioning Center is properly zoned. In accordance with Section 6.802 of the City Zoning Ordinance, the request for Zoning Map Amendment requires a technical review, Public Hearing, recommendation by the Planning Commission, and a final decision by City Council.

Summary

- 1. The applicant requests rezoning the subject site from C-1 Local Business to C-3 Corridor Commercial.
- 2. The Master Plan identifies the subject site as Entrepreneurial: Residential, Commercial & Green. The proposed zoning designation is consistent with this future land use designation.
- 3. The subject property is compatible with C-3 zoning standards.
- 4. If the Zoning Map Amendment is approved, the applicant would be required to comply with Article 6, Chapter 2, and Section 6.204 Site Plan Review of the Pontiac Zoning Ordinance, In addition, ensure all requirements to the Medical Marihuana Zoning Ordinance [Ordinance 2363] are met and obtain a Medical Marihuana license from the City of Pontiac and the state.
- 5. The applicant submitted a condition to the rezoning that the rezoned parcel will revert back to the current zoning district if a properly licensed cannabis facility is not operating and not open to the public within three years from date of Pontiac City Council approval of Zoning Map Amendment with Conditions.

Master Plan

According to the City's 2014 Master Plan Update it is a City with extraordinary assets and bright, new economic prospects on which to build a revised destiny with new retail/commercial development. It is with this spirit that is embedded in the Master Plan update.

The subject site is designated as Entrepreneurial: Residential, Commercial & Green mixed-use land use category that allows flexibility in use and form to encourage the positive re-use of marginal commercial property locations around the City. These areas have been identified with the potential to be catalysts for other positive re-investment in the Walton Boulevard Corridor by entrepreneurs to start businesses and create jobs in the process.

Areas to the east and west are also planned as Entrepreneurial: Residential, Commercial & Green. Area to the north is planned as Traditional Neighborhood Residential, while Entrepreneurial: industrial, Commercial & Green land use category is designated to the south.

The Zoning Map Amendment request complies with the requirements found within the Master Plan's Entrepreneurial District classification, which is to spur neighborhood economic development in areas to allow flexibility to attract creative and motivated entrepreneurs and located in the Medical Marihuana Overlay District described in Ordinance 2363 – Medical Marihuana Zoning Ordinance.

Medical Marihuana Overlay District

Based on our technical review of the proposed rezoning, the subject site is located in the Walton Boulevard Medical Marihuana Overlay District. In consideration of the proposed rezoning from C-1 Local Business to C-3 Corridor Commercial zoning district, the following Medical Marihuana uses; Provisioning Center, Safety Compliance and Secure Transporter facilities may be located on this site, if all requirement of the Medical Marihuana Zoning Ordinance [Ordinance 2363] are met and obtain a Medical Marihuana license from the City of Pontiac and the state.

Existing Zoning Districts

Properties to the east and west are zoned C-3 Corridor Commercial and C-1 Local Business. North of subject site is zoned R-1 One Family Dwelling. South of the site is zoned M-1 Light Manufacturing. The proposed Zoning Map Amendment provides a mix between various commercial zoned areas.

Rezoning Criteria

The Pontiac Planning Commission must consider any of the following criteria [section 6.804, A-J] that apply to the rezoning application in making findings, recommendations, and a decision to amend the Official Zoning Map [Section 6.804]. Additionally, the section also stipulates that the Planning Commission may also consider other factors that are applicable to the application, but are not listed among the ten criteria. To assist in the evaluation of these and other criteria, we offer the following findings of fact for your consideration.

Section 6.804 provides review criteria for the Planning Commission to utilize in making its findings, recommendations, and formulating a decision. The *ten stated criteria* are listed below with our findings:

1. Consistency with the goals, policies and objectives of the Master Plan and any sub-area plans. If conditions have changed since the Master Plan was adopted, consistency with recent development trends in the area shall be considered.

The subject site conforms to the goals and objectives included in the City's Master Plan. The Master Plan created Entrepreneurial districts to redevelop and encourage adaptive re-use of properties to allow various intensity of commercial uses located within specific areas and foster the rebirth of the Walton Blvd Corridor.

2. Compatibility of the site's physical, geological, hydrological and other environmental features with the uses permitted in the proposed zoning district.

The site is occupied by a commercial use; so it's geological, hydrological, and other environmental features are no longer present on the site.

3. Evidence the applicant cannot receive a reasonable return on investment through developing the property with one (1) or more of the uses permitted under the current zoning.

The applicant did not demonstrate an inability to receive a reasonable return on investment with the existing zoning.

4. Compatibility of all the potential uses allowed in the proposed zoning district with surrounding uses and zoning in terms of land suitability, impacts on the environment, density, nature of use, traffic impacts, aesthetics, infrastructure and potential influence on property values.

The development of a Medical Marihuana Provisioning Center is compatible with surrounding uses and in terms of land suitability, impact on the environment, density, traffic impacts, aesthetics, and infrastructure.

5. The capacity of the City's utilities and services sufficient to accommodate the uses permitted in the requested district without compromising the health, safety and welfare of the City. The City's utilities have capacity and services will be sufficient to accommodate the proposed Medical Marihuana Provisioning Center and not compromise the City's health, safety, and welfare.

6. The capability of the street system to safely and efficiently accommodate the expected traffic generated by uses permitted in the requested zoning district.

Walton Boulevard is a Major Road under the jurisdiction of the City of Pontiac. The proposed development will not impact the ability of this Major Road and adjoining roads to handle potential traffic.

7. The boundaries of the requested rezoning district are reasonable in relationship to surroundings and construction on the site will be able to meet the dimensional regulations for the requested zoning district.

The boundaries of the rezoning are reasonable in relationship to surroundings and zoning district dimensional requirements.

8. If a rezoning is appropriate, the requested zoning district is considered to be more appropriate from the City's perspective than another zoning district.

With all the previous findings of fact, the boundaries of the proposed C-3 zoning district are reasonable from the City's perspective and comply with the vision found in the City's Master Plan.

- 9. If the request is for a specific use, rezoning the land is considered to be more appropriate than amending the list of permitted or special land uses in the current zoning district to allow the use. It would be inappropriate to amend the zoning text for C-1 Local Business zoning district to allow a Medical Marihuana Provisioning Center, retail facilities within the C-1 zoning district.
- 10. The requested rezoning will not create an isolated or incompatible zone in the neighborhood.

 The proposed rezoning does not create an incompatible 'spot zone' within the area and it proposes reasonable continuation of Corridor Commercial zoning to the east and west.

Recommendation

Per the review requirements found in Section 6.804 of the Zoning Ordinance and our findings, we suggest that the Planning Commission consider recommending to City Council the request from Ramon Dent to rezone Parcel Number 64-14-08-380-027 [application ZMA 19-14] from C-1 Local Business to C-3 Corridor Commercial with conditions.

| Technical. | Assessment of Site MMOD And Zoning Map Amendment |
|--------------|--|
| Zoning A | Aap Amendment Site Assessment |
| Name of E | Development: Lucid Pontiac |
| Name of A | Applicant Ramon Dent |
| | ffor site (Name, Tel): 310-926-2089 |
| | Zoning for Development 114 W. Walton Blvd. |
| | Zoning Change: C-3 Corridor Commercial |
| | _{Use:} Medical Marijuana Facilities |
| Adjacent I | Property Zoning: |
| North: | R-1 Residential Dwelling |
| South: | M-1 Light Manufacturing |
| Easť: | C-1 Local Commercial |
| West: | C-1 Local Commercial |
| | |
| Drangesi 4 | Buffer Measurements |
| • | |
| | or outside MM Overlay District: V Overly Area literal Non-Overlay Area |
| If located i | n Overlay District, what is the district?: Walton Blvd. |
| Nearest Sc | hool Facility: Name: Owen Elementary/ Kennedy Center Distance: >1,000 ft |
| Mearest Pa | rk Facility: Name: Jaycee Park Distance: >500_ft |
| Nearest Re | ligious Property: Name: Berea Family Tabernacle of Faith Distance: >500 ft |
| | ild Care Facility: Name: NA Distance: >500 ft |



Application for Zoning Map Amendment

City of Pontiac

Office of Land Use and Strategic Planning

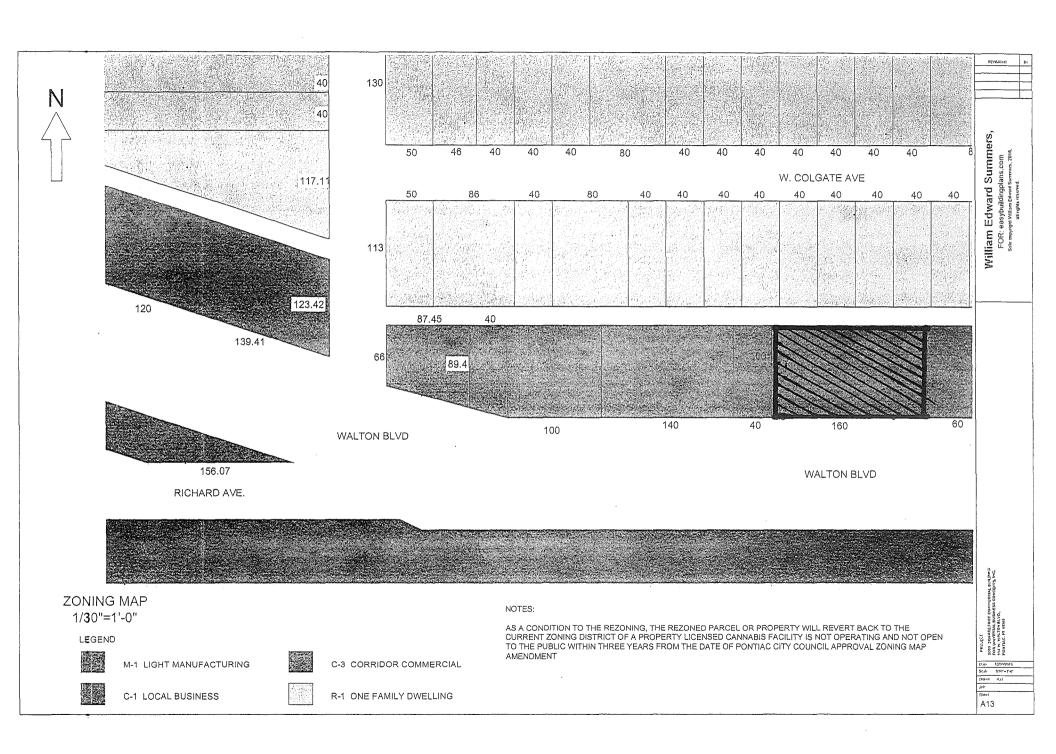
47450 Woodward Ave, Pontiac, MI 48342 T: 248.758.2800 F: 248.758.2827

| Property/Pr | oject Address: 114 W Walton Bvd | | Office Use Only |
|---|---|------------------|--|
| | nber: 14-08-380-027 | | PF Number: 2MA 19-14 |
| Date: 8-15-1 | 9 | 1 | |
| Planning at lead all respects with consideration be review process. | st 30 days prior to the regularly scheduled Planning h supporting documents such as site plan, property by the Planning Commission in accordance with the | g Comi survey | abmitted to the Office of Land Use and Strategic mission meeting. Applications must be complete in etc. Planning staff will schedule the application for ed schedule. Incomplete applications will delay the |
| | <u>lease print or type)</u> | | |
| Name | Ramon Dent | , <u>.</u> | |
| Address | 615 Griswold Suite 1300 | | |
| City | Detroit | | |
| State | Michigan | | |
| ZIP Code | 48226 | | |
| Telephone | Main: 310-926-2089 Cell: 310-92 | 26-20 | 089 Fax: |
| E-Mail | rdent@usafetyconcepts.com | | |
| Name of Pro The subject p between Carli The propert Proposed Zo It is propose The subject | | SC/_space/ | |

| Property O | wner Information | | |
|---|---|--|--|
| Name | Stanley Johnson | | |
| Address | 3632 Sandview Dr. W | | |
| City | University Place | | |
| State | Washington | | |
| ZIP Code | 98466 | | |
| Telephone | Main: 253-973-2476 | Cell: 253-973-2476 | Fax: |
| E-Mail | stan32j@gmail.com | | |
| The propose photograph The propose See attached | s, sketches, site plans, writt d will be used as a retail space, d documents | wing purpose (provide as a en documents, etc.). occupying a medical marijuan | much detail as possible with |
| benefit if th welfare and The zoning an | e amendment is approved a for the property rights of or mendment would change from a C1 | and why such change will a ther persons located in the to a C3 to accomodate a retail sp | not be detrimental to the public vicinity of the site. ace. The zone amendment will allow |
| | ness use. It will create new jobs | | |
| | vill be a beutification to the neigling further enviromental damage | | mental to the public because it's |
| | erical establishment with high traffic. W | · | |
| | | | |
| Signature | on to Character on the | | ire of Applicant |

State of Michigan County of Oakland

On this __day of _____, A.D., 20____, before me personally appeared the above named person, who being duly sworn, stated he/she has read the foregoing application, by him/her signed, and know the contents thereof, and that the same is true of his/her own knowledge, except as to the matters therein stated to be upon information and belief and so as to those matters he/she believes it to be true.



#11 RESOLUTION



Department of Building Safety & Planning PLANNING DIVISION

47450 Woodward Ave | PONTIAC, MICHIGAN 48342-5009 TELEPHONE: 248.758.2800 | FAX: 248.758.2827

Mayor Deirdre Waterman

TO:

HONORABLE MAYOR, COUNCIL PRESIDENT AND COUNCIL PRESIDENT

FROM:

VERN GUSTAFSSON, PLANNING MANAGER

THROUGH THE OFFICE OF DEPUTY MAYOR JANE BAIS DISESSA

SUBJECT:

ZMA 19-15

ZOHING MAP AMENDMENT WITH COMDITIONS

JOSE GRANDADOS

108 W. WALTON BLVD | PIN 64-14-03-380-028

C-7. LOCAL BUSINESS TO C-3 CORRIDOR COMMERCIAL

PROPOSED MEDICAL MARIHUANA PROVISIONING CENTER

DATE:

JANUARY 9, 2019

The City of Pontiac is in receipt of application [ZMA 19-15] for a Zoning Map Amendment [rezoning] with conditions per Section 6.807 of the Pontiac Zoning Ordinance for parcel number 64-14-08-380-028. The site is located on the north side of W. Walton Blvd, between Hollywood Avenue and Carlisle Street. Jose Grandados, the applicant requests a rezoning from C-1 Local Business to C-3 Corridor Commercial. The rezoning would ensure that the proposed Medical Marihuana Provisioning Center is properly zoned. At the January 8, 2020 meeting the Planning Commission recommended to City Council the approval of this Zoning Map Amendment with Conditions.

Summary

- 1. The applicant requests rezoning the subject site from C-1 Local Business to C-3 Corridor Commercial.
- 2. The Master Plan identifies the subject site as Entrepreneurial: Residential, Commercial & Green. The proposed zoning designation is consistent with this future land use designation.
- 3. The subject property is compatible with C-3 zoning standards.
- 4. If the Zoning Map Amendment is approved, the applicant would be required to comply with Article 6, Chapter 2, and Section 6.204 Site Plan Review of the Pontiac Zoning Ordinance, In addition, ensure all requirements to the Medical Marihuana Zoning Ordinance [Ordinance 2363] are met and obtain a Medical Marihuana license from the City of Pontiac and the state.
- 5. The applicant submitted a condition to the rezoning that the rezoned parcel will revert back to the current zoning district if a properly licensed cannabis facility is not operating and not open to the public within three years from date of Pontiac City Council approval of Zoning Map Amendment with Conditions.

Mlaster Plan

According to the City's 2014 Master Plan Update it is a City with extraordinary assets and bright, new economic prospects on which to build a revised destiny with new retail/commercial development. It is with this spirit that is embedded in the Master Plan update.

The subject site is designated as Entrepreneurial: Residential, Commercial & Green mixed-use land use category that allows flexibility in use and form to encourage the positive re-use of under-utilized property locations around the City. These areas have been identified with the potential to be catalysts for other positive re-investment in the Walton Boulevard Corridor by entrepreneurs to start businesses and create jobs in the process.

Areas to the east and west are also planned as Entrepreneurial: Residential, Commercial & Green. Area to the north is planned as Traditional Neighborhood Residential, while Entrepreneurial: industrial, Commercial & Green land use category is designated to the south.

The Zoning Map Amendment request complies with the requirements found within the Master Plan's Entrepreneurial District classification, which is to spur neighborhood economic development in areas to allow flexibility to attract creative and motivated entrepreneurs.

Medical Marihuana Overlay District

Based on our technical review of the proposed rezoning, the subject site is located in the Walton Boulevard Medical Marihuana Overlay District. In consideration of the proposed rezoning from C-1 Local Business to C-3 Corridor Commercial zoning district, the following Medical Marihuana uses; Provisioning Center, Safety Compliance and Secure Transporter facilities may be located on this site, if all requirement of the Medical Marihuana Zoning Ordinance [Ordinance 2363] are met and obtain a Medical Marihuana license from the City of Pontiac and the state.

Existing Zoning Districts

Properties to the east and west are zoned C-3 Corridor Commercial and C-1 Local Business. North of subject site is zoned R-1 One Family Dwelling. South of the site is zoned M-1 Light Manufacturing. The proposed Zoning Map Amendment provides a mix between various intensity of commercial zoned areas, which implements the Master Plan's Future Land Use category; Entrepreneurial: Residential, Commercial & Green.

Rezoning Criteria

The Pontiac Planning Commission must consider any of the following criteria [section 6.804, A-J] that apply to the rezoning application in making findings, recommendations, and a decision to amend the Official Zoning Map [Section 6.804]. Additionally, the section also stipulates that the Planning Commission may also consider other factors that are applicable to the application, but are not listed among the ten criteria. To assist in the evaluation of these and other criteria, we offer the following findings of fact for your consideration.

Section 6.804 provides review criteria for the Planning Commission to utilize in making its findings, recommendations, and formulating a decision. The *ten stated criteria* are listed below with our findings:

 Consistency with the goals, policies and objectives of the Master Plan and any sub-area plans. If conditions have changed since the Master Plan was adopted, consistency with recent development trends in the area shall be considered.

The subject site conforms to the goals and objectives included in the City's Master Plan. The Master Plan created Entrepreneurial districts to redevelop and encourage adaptive re-use of properties to allow various intensity of commercial uses located within specific areas and foster the economic development rebirth of the Walton Blvd Corridor.

2. Compatibility of the site's physical, geological, hydrological and other environmental features with the uses permitted in the proposed zoning district.

The site is occupied by a commercial use; so it's geological, hydrological, and other environmental features are no longer present on the site.

3. Evidence the applicant cannot receive a reasonable return on investment through developing the property with one (1) or more of the uses permitted under the current zoning.

The applicant did not demonstrate an inability to receive a reasonable return on investment with the existing zoning.

4. Compatibility of all the potential uses allowed in the proposed zoning district with surrounding uses and zoning in terms of land suitability, impacts on the environment, density, nature of use, traffic impacts, aesthetics, infrastructure and potential influence on property values.

The development of a Medical Marihuana Provisioning Center is compatible with surrounding uses and in terms of land suitability, impact on the environment, density, traffic impacts aesthetics, and infrastructure.

5. The capacity of the City's utilities and services sufficient to accommodate the uses permitted in the requested district without compromising the health, safety and welfare of the City. The City's utilities have capacity and services will be sufficient to accommodate the proposed Medical Marihuana Provisioning Center and not compromise the City's health, safety, and welfare.

6. The capability of the street system to safely and efficiently accommodate the expected traffic generated by uses permitted in the requested zoning district.

Walton Boulevard is a Major Road under the jurisdiction of the City of Pontiac. The proposed development will not impact the ability of this Major Road and adjoining roads to handle potential traffic.

7. The boundaries of the requested rezoning district are reasonable in relationship to surroundings and construction on the site will be able to meet the dimensional regulations for the requested zoning district.

The boundaries of the rezoning are reasonable in relationship to surroundings and zoning district dimensional requirements.

8. If a rezoning is appropriate, the requested zoning district is considered to be more appropriate from the City's perspective than another zoning district.

With all the previous findings of fact, the boundaries of the proposed C-3 zoning district are reasonable from the City's perspective and comply with the vision found in the City's Master Plan.

- 9. If the request is for a specific use, rezoning the land is considered to be more appropriate than amending the list of permitted or special land uses in the current zoning district to allow the use. It would be inappropriate to amend the zoning text for C-1 Local Business zoning district to allow a Medical Marihuana Provisioning Center, retail facilities within the C-1 zoning district.
- 10. The requested rezoning will not create an isolated or incompatible zone in the neighborhood.

 The proposed rezoning does not create an incompatible 'spot zone' within the area and it proposes reasonable continuation of Corridor Commercial zoning to the east and west.

ZMA 19-15 – Zoning Map Amendment with Conditions Parcel: 64-14-08-380-028

Resolution

Whereas, The City has received an application for a Zoning Map Amendment with Conditions for 108 w. Walton Blvd, identified as PIN 64-14-08-380-028 from Jose Grandados for the rezoning of the aforementioned parcel; and

Whereas, The Planning Division has reviewed the applicant's rezoning request in regards to the City's Master Plan and the request conforms to the goals and vision contained within the plan; and

Whereas, The Planning Division has reviewed the applicant's rezoning request and the requirements set forth by Section 6.804 of the Zoning Ordinance, and the Planning Division has determined the aforementioned request and proposed intended use of the property complies with the City of Pontiac Zoning Ordinance; and

Whereas, In accordance with the procedures outlined in the Zoning Ordinance, Sections 6.802 as it relates to Zoning Map Amendments, the request has undergone the required: Technical Review, Public Hearing, and Planning Commission Recommendation; and

Whereas, On January 8, 2020, a Public Hearing was held, and in consideration of public opinion, the Planning Commission recommends City Council approve the Zoning Map Amendment with Conditions request for 108 W. Walton Blvd, approving the change from the current C-1 Local Business zoning district to C-3 Corridor Commercial zoning district with Conditions; and

Now Therefore, Be It Resolved, That the City Council for the City of Pontiac approve the Planning Commission recommendation for the Zoning Map Amendment with Conditions (ZMA 19-15) request for 108 W. Walton Blvd, also known as Parcel No. 64-14-08-380-028 to amend the current site zoning from C-1 Local Business to C-3 Corridor Commercial zoning district with Conditions.



Department of Building Safety & Planning PLANNING DIVISION

47450 Woodward Ave | PONTIAC, MICHIGAN 48342-5009 TELEPHONE: 248.758.2800 | FAX: 248.758.2827

Mayor Deirdre Waterman

TO:

PONTIAC PLANNING COMMISSION

FROM:

VERN GUSTAFSSON, PLANNING MANAGER

PLANNING DIVISION

SUBJECT:

ZMA 19-15

ZONING MAP AMENDMENT WITH CONDITIONS

JOSE GRNADADOS

108 W. WALTON BLVD | PIN 64-14-08-380-028

C-1 LOCAL BUSINESS TO C-3 CORRIDOR COMMERCIAL PROPOSED MEDICAL MARIHUANA PROVISIONING CENTER

DATE:

DECEMBER 26, 2019

The City of Pontiac is in receipt of application [ZMA 19-15] for a Zoning Map Amendment [rezoning] with conditions per Section 6.807 of the Pontiac Zoning Ordinance for parcel number 64-14-08-380-028. The site is located on the north side of W. Walton Blvd, between Hollywood Avenue and Carlisle Street. Jose Grandados, the applicant requests a rezoning from C-1 Local Business to C-3 Corridor Commercial. The rezoning would ensure that the proposed Medical Marihuana Provisioning Center is properly zoned. In accordance with Section 6.802 of the City Zoning Ordinance, the request for Zoning Map Amendment requires a technical review, Public Hearing, recommendation by the Planning Commission, and a final decision by City Council.

Summary

- 1. The applicant requests rezoning the subject site from C-1 Local Business to C-3 Corridor Commercial.
- 2. The Master Plan identifies the subject site as Entrepreneurial: Residential, Commercial & Green. The proposed zoning designation is consistent with this future land use designation.
- 3. The subject property is compatible with C-3 zoning standards.
- 4. If the Zoning Map Amendment is approved, the applicant would be required to comply with Article 6, Chapter 2, and Section 6.204 Site Plan Review of the Pontiac Zoning Ordinance, In addition, ensure all requirements to the Medical Marihuana Zoning Ordinance [Ordinance 2363] are met and obtain a Medical Marihuana license from the City of Pontiac and the state.
- 5. The applicant submitted a condition to the rezoning that the rezoned parcel will revert back to the current zoning district if a properly licensed cannabis facility is not operating and not open to the public within three years from date of Pontiac City Council approval of Zoning Map Amendment with Conditions.

Master Plan

According to the City's 2014 Master Plan Update it is a City with extraordinary assets and bright, new economic prospects on which to build a revised destiny with new retail/commercial development. It is with this spirit that is embedded in the Master Plan update.

The subject site is designated as Entrepreneurial: Residential, Commercial & Green mixed-use land use category that allows flexibility in use and form to encourage the positive re-use of under-utilized property locations around the City. These areas have been identified with the potential to be catalysts for other positive re-investment in the Walton Boulevard Corridor by entrepreneurs to start businesses and create jobs in the process.

Areas to the east and west are also planned as Entrepreneurial: Residential, Commercial & Green. Area to the north is planned as Traditional Neighborhood Residential, while Entrepreneurial: industrial, Commercial & Green land use category is designated to the south.

The Zoning Map Amendment request complies with the requirements found within the Master Plan's Entrepreneurial District classification, which is to spur neighborhood economic development in areas to allow flexibility to attract creative and motivated entrepreneurs.

Medical Marihuana Overlay District

Based on our technical review of the proposed rezoning, the subject site is located in the Walton Boulevard Medical Marihuana Overlay District. In consideration of the proposed rezoning from C-1 Local Business to C-3 Corridor Commercial zoning district, the following Medical Marihuana uses; Provisioning Center, Safety Compliance and Secure Transporter facilities may be located on this site, if all requirement of the Medical Marihuana Zoning Ordinance [Ordinance 2363] are met and obtain a Medical Marihuana license from the City of Pontiac and the state.

Existing Zoning Districts

Properties to the east and west are zoned C-3 Corridor Commercial and C-1 Local Business. North of subject site is zoned R-1 One Family Dwelling. South of the site is zoned M-1 Light Manufacturing. The proposed Zoning Map Amendment provides a mix between various intensity of commercial zoned areas, which implements the Master Plan's Future Land Use category; Entrepreneurial: Residential, Commercial & Green.

Rezoning Criteria

The Pontiac Planning Commission must consider any of the following criteria [section 6.804, A-J] that apply to the rezoning application in making findings, recommendations, and a decision to amend the Official Zoning Map [Section 6.804]. Additionally, the section also stipulates that the Planning Commission may also consider other factors that are applicable to the application, but are not listed among the ten criteria. To assist in the evaluation of these and other criteria, we offer the following findings of fact for your consideration.

Section 6.804 provides review criteria for the Planning Commission to utilize in making its findings, recommendations, and formulating a decision. The *ten stated criteria* are listed below with our findings:

1. Consistency with the goals, policies and objectives of the Master Plan and any sub-area plans. If conditions have changed since the Master Plan was adopted, consistency with recent development trends in the area shall be considered.

The subject site conforms to the goals and objectives included in the City's Master Plan. The Master Plan created Entrepreneurial districts to redevelop and encourage adaptive re-use of properties to allow various intensity of commercial uses located within specific areas and foster the economic development rebirth of the Walton Blvd Corridor.

2. Compatibility of the site's physical, geological, hydrological and other environmental features with the uses permitted in the proposed zoning district.

The site is occupied by a commercial use; so it's geological, hydrological, and other environmental features are no longer present on the site.

3. Evidence the applicant cannot receive a reasonable return on investment through developing the property with one (1) or more of the uses permitted under the current zoning.

The applicant did not demonstrate an inability to receive a reasonable return on investment with the existing zoning.

4. Compatibility of all the potential uses allowed in the proposed zoning district with surrounding uses and zoning in terms of land suitability, impacts on the environment, density, nature of use, traffic impacts, aesthetics, infrastructure and potential influence on property values.

The development of a Medical Marihuana Provisioning Center is compatible with surrounding uses and in terms of land suitability, impact on the environment, density, traffic impacts aesthetics, and infrastructure.

5. The capacity of the City's utilities and services sufficient to accommodate the uses permitted in the requested district without compromising the health, safety and welfare of the City.

The City's utilities have capacity and services will be sufficient to accommodate the proposed Medical Marihuana Provisioning Center and not compromise the City's health, safety, and welfare.

6. The capability of the street system to safely and efficiently accommodate the expected traffic generated by uses permitted in the requested zoning district.

Walton Boulevard is a Major Road under the jurisdiction of the City of Pontiac. The proposed development will not impact the ability of this Major Road and adjoining roads to handle potential traffic.

7. The boundaries of the requested rezoning district are reasonable in relationship to surroundings and construction on the site will be able to meet the dimensional regulations for the requested zoning district.

The boundaries of the rezoning are reasonable in relationship to surroundings and zoning district dimensional requirements.

8. If a rezoning is appropriate, the requested zoning district is considered to be more appropriate from the City's perspective than another zoning district.

With all the previous findings of fact, the boundaries of the proposed C-3 zoning district are reasonable from the City's perspective and comply with the vision found in the City's Master Plan.

- 9. If the request is for a specific use, rezoning the land is considered to be more appropriate than amending the list of permitted or special land uses in the current zoning district to allow the use. It would be inappropriate to amend the zoning text for C-1 Local Business zoning district to allow a Medical Marihuana Provisioning Center, retail facilities within the C-1 zoning district.
- 10. The requested rezoning will not create an isolated or incompatible zone in the neighborhood.

 The proposed rezoning does not create an incompatible 'spot zone' within the area and it proposes reasonable continuation of Corridor Commercial zoning to the east and west.

Recommendation

Per the review requirements found in Section 6.804 of the Zoning Ordinance and our findings, we suggest that the Planning Commission consider recommending to City Council the request from Jose Grandados to rezone Parcel Number 64-14-08-380-028 [application ZMA 19-15] from C-1 Local Business to C-3 Corridor Commercial with conditions.

| Technical Assessmen | t of Site MMOD And Zoning Map Amendment |
|--------------------------|--|
| Zoning Map Amer | ndment Site Assessment |
| Name of Developmen | TBD |
| | Joe Granados |
| Contact at/for site (Na | me, Tel): <u>248-495-0984</u> |
| Address & Zoning fo | r Development 108 W. Walton |
| Proposed Zoning Ch | _{ange:} C-3 Corridor Commercial |
| | dical Marijuana Facilities |
| Adjacent Property Zo | |
| | esidential Dwelling |
| South: M-1 Li | ght Manufacturing |
| East: C-1 Lo | ocal Commercial |
| West: C-1 Lo | ocal Commercial |
| | |
| | |
| Proposal 1 Buffer Me | asurements |
| | MM Overlay District: Overly AreaNon-Overlay Area |
| If located in Overlay I | District, what is the district?: Walton Blvd. |
| Nearest School Facility | /: Name: Owen Elementary/ Kennedy Center Distance: >1,000 ft |
| Nearest Park Facility: I | Name: Jaycee Park |
| Nearest Religious Prop | perty: COPD: Berea Family Tabernacle of Faith Distance: ≥ 431 ft |
| Nearest Child Care Fa | cility: Name: N/A Distance: >500 ft |
| | perty: CCRC: Berea Family Tabernacle of Faith Distance: >538 ft |



Application for Zoning Map Amendment

City of Pontiac

Office of Land Use and Strategic Planning

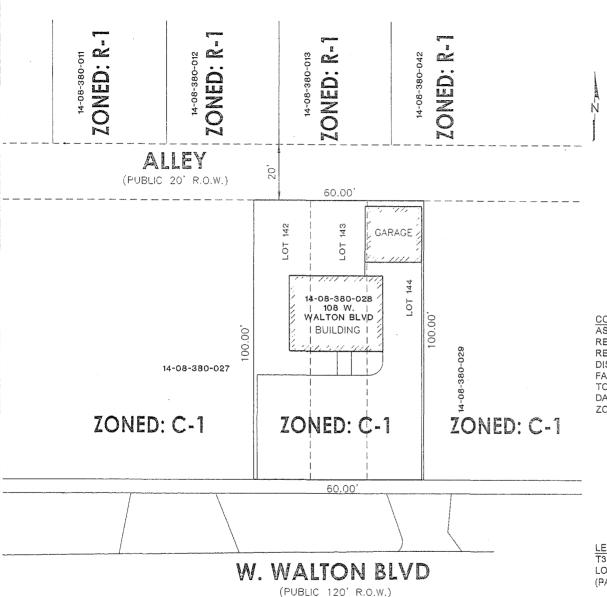
47450 Woodward Ave, Pontiac, MI 48342


T: 248.758.2800

F: 248.758.2827

| Property/Project Address: 108 W Walton | | Office Us | e Only, v | |
|---|--|---|--------------------------------|---|
| Sidwell Nur | nber: 64-14-08-380-028 | | Office Us PF Number | er: 2MA |
| Date: 11/11/2019 | | | | |
| Planning at lea all respects wit consideration t review process | ast 30 days prior to the regularly softh supporting documents such as site by the Planning Commission in acco | neduled Planning Come plan, property survey | mission meeti etc. Planning | e Office of Land Use and Strategic ng. Applications must be complete in staff will schedule the application for accomplete applications will delay the |
| Name | Jose Granados | | | |
| Address | 108 W Walton | | | |
| City | Pontiac | • | | |
| State | Michigan | | | |
| ZIP Code | 48340 | | | |
| Telephone | Main: | Cell: 248-495-09 | 84 | Fax: |
| E-Mail | imprede24@hotmail.com | l | | |
| Project and Property Information Name of Proposed Development: The subject property is location at 108 W Walton Blvd on the N / S / E / W side of Walton Blvd between Hollywood Ave and Carlisle St . | | | | |
| The property is zoned: C1 | | | | |
| Proposed Zoning District: C3 | | | | |
| It is proposed that the property will be used as: \\\\\\\\\\\\\\\\\\\\\\\\\\\\\\\\\\\ | | | | |
| The subject property is legally described as follows (include sidwell numbers): | | | | |
| T3N,R10E,SEC B MARIMONT SUB LOTS 142,143 &144 Parcel ID 64-14-08-380-028 | | | | |
| | | | | |

| Name | Granados Properties LL0 | 5 | |
|---------------------------|--|-------------------------------|--|
| Address | 6337 Cambourne | , | |
| City | Dearborn hts | | |
| State | Michigan | | |
| ZIP Code | 48127 | | |
| Telephone | Main: | ^{Cell:} 248-495-0984 | Fax; |
| E-Mail | imprede24@hotmail.com | | , , |
| | - | | |
| benefit if t | ason for the Zoning Map Ame he amendment is approved and d/or the property rights of oth | d why such change will r | not be detrimental to the publ |
| benefit if t | ne amendment is approved an | d why such change will r | not be detrimental to the publ |
| benefit if the welfare an | ne amendment is approved an | d why such change will i | not be detrimental to the publ |
| benefit if the welfare an | he amendment is approved and dor the property rights of oth of Owner | d why such change will i | not be detrimental to the public vicinity of the site. |





VICINITY MAP

CONDITIONAL REZONING STATEMENT
AS A CONDITION TO THE REZONING, THE
REZONED PARCEL OR PROPERTY WILL
REVERT BACK TO THE CURRENT ZONING
DISTRICT IF A PROPERLY LICENSED CANNABIS
FACILITY IS NOT OPERATING AND NOT OPEN
TO THE PUBLIC WITHIN THREE YEARS FROM
DATE OF PONTIAC CITY COUNCIL APPROVAL
ZONING MAP AMENDMENT

LEGAL DESCRIPTION
T3N, R10E, SEC 8 MARIMONT SUB
LOTS 142, 143 & 144
(PARCEL ID 14-08-380-028)





Triumph Engineering & Design, Inc. 107755.5AGENAY 51. SUITED GRAND BLANC. MI 48429 IFN 810.5847164 IFN 810.5847362

108 W. WALTON PONTIAC, OAKLAND CO, MI SCALE DIAGRAM SEC.8(C)(19)



| ** [**:[1] | |
|----------------|--------------|
| ISSUED FOR | DATE |
| NEZO-III-G | 10/70/19 |
| | |
| | |
| | - |
| | - |
| | |
| | |
| | |
| | - |
| | |
| | |
| | · |
| | |
| | |
| | |
| | |
| | |
| | 1 |
| 9140 | |
| DRAVEL ACA | |
| CHECKED JT | |
| SCALE. 1'- to | |
| Setting OH BOL | OF VA. VALLE |
| SHEET TITLE | |
| REZONING PL | AH. |
| SHEET | |
| | |

RZ-1

AIELLO & ASSOCIATES, P.L.L.C.

Attomeys and Counselors at Law 32411 Mound Road Warren, Michigan 48092

CHRISTOPHER P. AIELLO AARON D. GEYER Aaron@Chrisiaello.com TELEPHONE (586) 303-2211 FACSIMILE (586) 303-1259

January 2, 2020

City of Pontiac
Planning Division
Attn: Vern Gustafsson, Planning Manager
47450 Woodward Avenue
Pontiac, Michigan 48342
Sent by Email (vgustafsson@pontiac.mi.us) and by First Class Mail

Re: Rezoning of 108 W Walton Blvd

Dear Mr. Gustafsson:

The applicant has applied to the ZBA to have the real property located at 108 W. Walton Blvd. rezoned to support an application for licensing of a medical marihuana provisioning center in the Walton Blvd Overlay District.

As a condition to the rezoning, the rezoned parcel or property will revert back to the current zoning district if a properly licensed cannabis facility is not operating and not open to the public within three years from date of Pontiac City Council approval Zoning Map Amendment'

Thank you for your cooperation in this matter.

Very truly yours, AIELLO & ASSOCIATES, PLLC

Aaron D. Geyer

Aaron D. Geyer Attorney at Law

#12 RESOLUTION



Department of Building Safety & Planning PLANNING DIVISION

47450 Woodward Ave | PONTIAC, MICHIGAN 48342-5009 TELEPHONE: 248.758.2800 | FAX: 248.758.2827

Mayor Deirgre Waterman

TO:

HONORABLE MAYOR, COUNCIL PRESIDENT AND CITY COUCIL

EROM:

VERN GUSTAFSSOM, PLANNING MANAGER

THROUGH THE OFFICE OF DEPUTY MAYOR IANE BAIS-DISESSA

SUBJECT:

ZMA 19-18

ZONING MAP AMENDMENT WITH CONIDTIONS

WILLIAM MOESTA

228 W. WALTON BLVD | PIN 54-14-08-354-010

C-1 LOCAL BUSINESS TO C-3 CORRIDOR COMMERCIAL PROPOSED MEDICAL MARIHUANA PROVISIONING CENTER

CATE:

JANUARY 9, 2019

The City of Pontiac is in receipt of application [ZMA 19-16] for a Zoning Map Amendment [rezoning] with conditions per Section 6.807 of the Pontiac Zoning Ordinance for parcel number 64-14-08-354-010. The .33 acre site is located on the north side of W. Walton Bivd, between W. New York Avenue and Carlisle Street. William Moesta, the applicant requests a rezoning from C-1 Local Business to C-3 Corridor Commercial. The rezoning would ensure that the proposed Medical Marihuana Provisioning Center is properly zoned. At the January 8, 2020 meeting the Planning Commission recommended to City Council the approval of this Zoning Map Amendment with Conditions.

Summary

- 1. The applicant requests rezoning the subject site from C-1 Local Business to C-3 Corridor Commercial.
- 2. The Master Plan identifies the subject site as Entrepreneurial: Residential, Commercial & Green. The proposed zoning designation is consistent with this future land use designation.
- 3. The subject property is compatible with C-3 zoning standards.
- 4. If the Zoning Map Amendment is approved, the applicant would be required to comply with Article 6, Chapter 2, and Section 6.204 Site Plan Review of the Pontiac Zoning Ordinance, In addition, ensure all requirements to the Medical Marihuana Zoning Ordinance [Ordinance 2363] are met and obtain a Medical Marihuana license from the City of Pontiac and the state.
- 5. The applicant submitted a condition to the rezoning that the rezoned parcel will revert back to the current zoning district if a properly licensed cannabis facility is not operating and not open to the public within three years from date of Pontiac City Council approval of Zoning Map Amendment with Conditions.

Master Plan

According to the City's 2014 Master Plan Update it is with extraordinary assets and bright, new economic prospects on which to build a revised destiny with new retail/commercial development. It is with this spirit that is embedded in the Master Plan update.

The subject site is designated as Entrepreneurial: Residential, Commercial & Green mixed-use land use category that allows flexibility in use and form to encourage the positive re-use of under-utilized property or redevelop locations around the City. These areas have been identified with the potential to be catalysts for other positive re-investment in these neighborhoods and/or corridors by entrepreneurs to start businesses and create jobs in the process.

Areas to the east and west are also planned as Entrepreneurial: Residential, Commercial & Green. Area to the north is planned as Traditional Neighborhood Residential, while Entrepreneurial: industrial, Commercial & Green, a mixed-use land use category is designated to the south.

The Zoning Map Amendment request complies with the requirements found within the Master Plan's Entrepreneurial District classification, which is to spur neighborhood/corridor economic development in areas to allow flexibility to attract creative and motivated entrepreneurs located in the Medical Marihuana Overlay District described in Ordinance 2363 – Medical Marihuana Zoning Ordinance.

Medical Marihuana Overlay District

Based on our technical review of the proposed rezoning, the subject site is located in the Walton Boulevard Medical Marihuana Overlay District. In consideration of the proposed rezoning from C-1 Local Business to C-3 Corridor Commercial zoning district, the following Medical Marihuana uses; Provisioning Center, Safety Compliance and Secure Transporter facilities may be located on this site, if all requirement of the Medical Marihuana Zoning Ordinance [Ordinance 2363] are met and obtain a Medical Marihuana license from the City of Pontiac and the state.

Edisting Zoning Districts

Properties to the east and west are zoned C-3 Corridor Commercial and C-1 Local Business. North of subject site is zoned R-1 One Family Dwelling. South of the site is zoned C-3 and C-1. The proposed Zoning Map Amendment provides a mix between various commercial zoned areas.

Rezoning Criteria

The Pontiac Planning Commission must consider any of the following criteria [section 6.804, A-J] that apply to the rezoning application in making findings, recommendations, and a decision to amend the Official Zoning Map [Section 6.804]. Additionally, the section also stipulates that the Planning Commission may also consider other factors that are applicable to the application, but are not listed among the ten criteria. To assist in the evaluation of these and other criteria, we offer the following findings of fact for your consideration.

Section 6.804 provides review criteria for the Planning Commission to utilize in making its findings, recommendations, and formulating a decision. The *ten stated criteria* are listed below with our findings:

1. Consistency with the goals, policies and objectives of the Master Plan and any sub-area plans. If conditions have changed since the Master Plan was adopted, consistency with recent development trenas in the area soull be considered.

The subject site conforms to the goals and objectives included in the City's Master Plan. The Master Plan created Entrepreneurial districts to redevelop and encourage adaptive re-use of properties to allow various intensity of commercial uses located within specific areas and foster the rebirth of the Walton Blvd Corridor.

2. Compatibility of the site's physical, geological, hydrological and other environmental features with the uses permitted in the proposed zoning district.

The site is currently developed as a restaurant use; so it's geological, hydrological, and other environmental features are no longer present on the site.

3. Evidence the applicant cannot receive a reasonable return on investment through developing the property with one (1) or more of the uses permitted under the current zoning.

The applicant did not demonstrate an inability to receive a reasonable return on investment with the existing zoning.

4. Compatibility of all the potential uses allowed in the proposed zoning district with surrounding uses and zoning in terms of land suitability, impacts on the environment, density, nature of use, traffic impacts, aesthetics, infrastructure and potential influence on property values.

The development of a Niedical Marihuana Provisioning Center is compatible with surrounding uses and in terms of land suitability, impact on the environment, density, traffic impacts, aesthetics, and infrastructure.

5. The capacity of the City's utilities and services sufficient to accommodate the uses permitted in the requested district without compromising the health, safety and welfare of the City.

The City's utilities have capacity and services will be sufficient to accommodate the proposed

The City's utilities have capacity and services will be sufficient to accommodate the proposed Medical Marihuana Provisioning Center and not compromise the City's health, safety, and welfare.

6. The capability of the street system to safely and efficiently accommodate the expected traffic generated by uses permitted in the requested zoning district.

Walton Boulevard is a Major Road under the jurisdiction of the City of Pontiac. The proposed development will not impact the ability of this Major Road and adjoining roads to handle potential traffic.

7. The boundaries of the requested rezoning district are reasonable in relationship to surroundings and construction on the site will be able to meet the dimensional regulations for the requested zoning district.

The boundaries of the rezoning are reasonable in relationship to surroundings and zoning district dimensional requirements.

8. If a rezoning is appropriate, the requested zoning district is considered to be more appropriate from the City's perspective than another zoning district.

With all the previous findings of fact, the boundaries of the proposed C-3 zoning district are reasonable from the City's perspective and comply with the vision found in the City's Master Plan.

- 9. If the request is for a specific use, rezoning the land is considered to be more appropriate than amending the list of permitted or special land uses in the current zoning district to allow the use. It would be inappropriate to amend the zoning text for C-1 Local Business zoning district to allow a Medical Marihuana Provisioning Center, retail facilities within the C-1 zoning district.
- 10. The requested rezoning will not create an isolated or incompatible zone in the neighborhood.

 The proposed rezoning does not create an incompatible 'spot zone' within the area and it proposes reasonable continuation of Corridor Commercial zoning to the east and west.

ZMA 19-16 – Zoning Map Amendment with Conditions Parcel: 64-14-08-354-010

Resolution

Whereas, The City has received an application for a Zoning Map Amendment with Conditions for 228 W. Walton Blvd, identified as PIN 64-14-08-354-010 from William Moesta for the rezoning of the aforementioned parcel; and

Whereas, The Planning Division has reviewed the applicant's rezoning request in regards to the City's Master Plan and the request conforms to the goals and vision contained within the plan; and

Whereas, The Planning Division has reviewed the applicant's rezoning request and the requirements set forth by Section 5.804 of the Zoning Ordinance, and the Planning Division has determined the aforementioned request and proposed intended use of the property complies with the City of Pontiac Zoning Ordinance; and

Whereas, In accordance with the procedures outlined in the Zoning Ordinance, Sections 6.802 as it relates to Zoning Map Amendments, the request has undergone the required: Technical Review, Public Hearing, and Planning Commission Recommendation; and

Whereas, On January 8, 2020, a Public Hearing was held, and in consideration of public opinion, the Planning Commission recommends City Council approve the Zoning Map Amendment with Conditions request for 228 W. Walton Blvd, approving the change from the current C-1 Local Business zoning district to C-3 Corridor Commercial zoning district with Conditions; and

Now Therefore, Be It Resolved, That the City Council for the City of Pontiac approve the Planning Commission recommendation for the Zoning Map Amendment with Conditions (ZMA 19-16) request for 228 W. Walton Blvd, also known as Parcel No. 64-14-08-354-010 to amend the current site zoning from C-1 Local Business to C-3 Corridor Commercial zoning district with Conditions.



Department of Building Safety & Planning PLANNING DIVISION

47450 Woodward A | PONTIAC, MICHIGAN 48342-5009 TELEPHONE: 248.758.2800 | FAX: 248.758.2827

Mayor Deirdre Waterman

TO:

PONTIAC PLANNING COMMISSION

FROM:

VERN GUSTAFSSON, PLANNING MANAGER

PLANNING DIVISION

SUBJECT:

ZMA 19-16

ZONING MAP AMENDMENT WITH CONIDTIONS

WILLIAM MOESTA

228 W. WALTON BLVD | PIN 64-14-08-354-010

C-1 LOCAL BUSINESS TO C-3 CORRIDOR COMMERCIAL PROPOSED MEDICAL MARIHUANA PROVISIONING CENTER

DATE:

DECEMBER 30, 2019

The City of Pontiac is in receipt of application [ZMA 19-16] for a Zoning Map Amendment [rezoning] with conditions per Section 6.807 of the Pontiac Zoning Ordinance for parcel number 64-14-08-354-010. The .33 acre site is located on the north side of W. Walton Blvd, between W. New York Avenue and Carlisle Street. William Moesta, the applicant requests a rezoning from C-1 Local Business to C-3 Corridor Commercial. The rezoning would ensure that the proposed Medical Marihuana Provisioning Center is properly zoned. In accordance with Section 6.802 of the City Zoning Ordinance, the request for Zoning Map Amendment requires a technical review, Public Hearing, recommendation by the Planning Commission, and a final decision by City Council.

Summary

- 1. The applicant requests rezoning the subject site from C-1 Local Business to C-3 Corridor Commercial.
- 2. The Master Plan identifies the subject site as Entrepreneurial: Residential, Commercial & Green. The proposed zoning designation is consistent with this future land use designation.
- 3. The subject property is compatible with C-3 zoning standards.
- 4. If the Zoning Map Amendment is approved, the applicant would be required to comply with Article 6, Chapter 2, and Section 6.204 Site Plan Review of the Pontiac Zoning Ordinance, In addition, ensure all requirements to the Medical Marihuana Zoning Ordinance [Ordinance 2363] are met and obtain a Medical Marihuana license from the City of Pontiac and the state.
- 5. The applicant submitted a condition to the rezoning that the rezoned parcel will revert back to the current zoning district if a properly licensed cannabis facility is not operating and not open to the public within three years from date of Pontiac City Council approval of Zoning Map Amendment with Conditions.

Master Plan

According to the City's 2014 Master Plan Update it is with extraordinary assets and bright, new economic prospects on which to build a revised destiny with new retail/commercial development. It is with this spirit that is embedded in the Master Plan update.

The subject site is designated as Entrepreneurial: Residential, Commercial & Green mixed-use land use category that allows flexibility in use and form to encourage the positive re-use of under-utilized property or redevelop locations around the City. These areas have been identified with the potential to be catalysts for other positive re-investment in these neighborhoods and/or corridors by entrepreneurs to start businesses and create jobs in the process.

Areas to the east and west are also planned as Entrepreneurial: Residential, Commercial & Green. Area to the north is planned as Traditional Neighborhood Residential, while Entrepreneurial: industrial, Commercial & Green, a mixed-use land use category is designated to the south.

The Zoning Map Amendment request complies with the requirements found within the Master Plan's Entrepreneurial District classification, which is to spur neighborhood/corridor economic development in areas to allow flexibility to attract creative and motivated entrepreneurs located in the Medical Marihuana Overlay District described in Ordinance 2363 – Medical Marihuana Zoning Ordinance.

Medical Marihuana Overlay District

Based on our technical review of the proposed rezoning, the subject site is located in the Walton Boulevard Medical Marihuana Overlay District. In consideration of the proposed rezoning from C-1 Local Business to C-3 Corridor Commercial zoning district, the following Medical Marihuana uses; Provisioning Center, Safety Compliance and Secure Transporter facilities may be located on this site, if all requirement of the Medical Marihuana Zoning Ordinance [Ordinance 2363] are met and obtain a Medical Marihuana license from the City of Pontiac and the state.

Existing Zoning Districts

Properties to the east and west are zoned C-3 Corridor Commercial and C-1 Local Business. North of subject site is zoned R-1 One Family Dwelling. South of the site is zoned C-3 and C-1. The proposed Zoning Map Amendment provides a mix between various commercial zoned areas.

Rezoning Criteria

The Pontiac Planning Commission must consider any of the following criteria [section 6.804, A-J] that apply to the rezoning application in making findings, recommendations, and a decision to amend the Official Zoning Map [Section 6.804]. Additionally, the section also stipulates that the Planning Commission may also consider other factors that are applicable to the application, but are not listed among the ten criteria. To assist in the evaluation of these and other criteria, we offer the following findings of fact for your consideration.

Section 6.804 provides review criteria for the Planning Commission to utilize in making its findings, recommendations, and formulating a decision. The *ten stated criteria* are listed below with our findings:

1. Consistency with the goals, policies and objectives of the Master Plan and any sub-area plans. If conditions have changed since the Master Plan was adopted, consistency with recent development trends in the area shall be considered.

The subject site conforms to the goals and objectives included in the City's Master Plan. The Master Plan created Entrepreneurial districts to redevelop and encourage adaptive re-use of properties to allow various intensity of commercial uses located within specific areas and foster the rebirth of the Walton Blvd Corridor.

2. Compatibility of the site's physical, geological, hydrological and other environmental features with the uses permitted in the proposed zoning district.

The site is currently developed as a restaurant use; so it's geological, hydrological, and other environmental features are no longer present on the site.

3. Evidence the applicant cannot receive a reasonable return on investment through developing the property with one (1) or more of the uses permitted under the current zoning.

The applicant did not demonstrate an inability to receive a reasonable return on investment with the existing zoning.

4. Compatibility of all the potential uses allowed in the proposed zoning district with surrounding uses and zoning in terms of land suitability, impacts on the environment, density, nature of use, traffic impacts, aesthetics, infrastructure and potential influence on property values.

The development of a Medical Marihuana Provisioning Center is compatible with surrounding uses and in terms of land suitability, impact on the environment, density, traffic impacts, aesthetics, and infrastructure.

5. The capacity of the City's utilities and services sufficient to accommodate the uses permitted in the requested district without compromising the health, safety and welfare of the City.

The City's utilities have capacity and services will be sufficient to accommodate the proposed Medical Marihuana Provisioning Center and not compromise the City's health, safety, and welfare.

6. The capability of the street system to safely and efficiently accommodate the expected traffic generated by uses permitted in the requested zoning district.

Walton Boulevard is a Major Road under the jurisdiction of the City of Pontiac. The proposed development will not impact the ability of this Major Road and adjoining roads to handle potential traffic.

7. The boundaries of the requested rezoning district are reasonable in relationship to surroundings and construction on the site will be able to meet the dimensional regulations for the requested zoning district.

The boundaries of the rezoning are reasonable in relationship to surroundings and zoning district dimensional requirements.

8. If a rezoning is appropriate, the requested zoning district is considered to be more appropriate from the City's perspective than another zoning district.

With all the previous findings of fact, the boundaries of the proposed C-3 zoning district are reasonable from the City's perspective and comply with the vision found in the City's Master Plan.

- 9. If the request is for a specific use, rezoning the land is considered to be more appropriate than amending the list of permitted or special land uses in the current zoning district to allow the use. It would be inappropriate to amend the zoning text for C-1 Local Business zoning district to allow a Medical Marihuana Provisioning Center, retail facilities within the C-1 zoning district.
- 10. The requested rezoning will not create an isolated or incompatible zone in the neighborhood.

 The proposed rezoning does not create an incompatible 'spot zone' within the area and it proposes reasonable continuation of Corridor Commercial zoning to the east and west.

Recommendation

Per the review requirements found in Section 6.804 of the Zoning Ordinance and our findings, we suggest that the Planning Commission consider recommending to City Council the request from William Moesta to rezone Parcel Number 64-14-08-354-010 [application ZMA 19-16] from C-1 Local Business to C-3 Corridor Commercial.

| Technical As | sessment of Site MMOD And Zoning Map Amendment |
|-----------------|---|
| Zoning Ma | p Amendment Site Assessment |
| Mame of Dev | velopment: Coney Cozy Cafe |
| Name of Ap | plicant: William Moesta |
| | r site (Name, Tel): 248-425-2780 |
| | Coning for Development 228 W. Walton |
| Proposed Zo | oning Change: C-3 Corridor Commercial |
| | se: Medical Marijuana Facilities |
| Adjacent Pro | operty Zoning: |
| North: | R-1 Residential Dwelling |
| South: | C-3 Corridor Commercial |
| East: | C-1 Local Commercial |
| West: | C-3 Corridor Commercial |
| | |
| | |
| Proposal 1 E | duffer Measurements |
| | r outside MM Overlay District: V Overly Area Non-Overlay Area |
| If located in (| Overlay District, what is the district?: Walton Blvd. |
| | ol Facility: Name: Owen Elementary/ Kennedy Center Distance: >1,000 ft |
| Nearest Park | Facility: Name: Hawthorne Park Distance: >500 ft |
| Nearest Relig | ious Property: Name: Berea Family Tabernacle of Faith Distance: >500 ft |
| Nearest Child | Care Facility: Name: N/A Distance: ≥ 500 ft |



Application for Zoning Map Amendment

City of Pontiac

ty of Pontiac
Office of Land Use and Strategic Planning

47450 Woodward Ave, Pontiac, IVII 48342


T: 248.758.2800 F: 248.758.2827

| Property/Pr | roject Address: | st holled | Office Use Only |
|---|---|--|--|
| Sidwell Nur | nber: | | PF Number: ZMA - 19 - 10 |
| Date: 12 | -6-19 | | |
| Planning at lea all respects wit consideration b review process. | ist 30 days prior to the regularly sol h supporting documents such as site by the Planning Commission in acco | heduled Planning Com e plan, property survey | abmitted to the Office of Land Use and Strategic mission meeting. Applications must be complete in etc. Planning staff will schedule the application for ed schedule. Incomplete applications will delay the |
| Name | william me | 36 g La | |
| Address | | by Blyd | |
| City | | . 48340 | |
| State | Michegan | <i>y</i> ::- <u>y</u> ::- <u>y</u> | |
| ZIP Code | 48340 | ì | |
| Telephone | Main: | Cell: 14 425 | 2740 Fax: |
| E-Mail | WIMESTA | Bl Delo | Com |
| Name of Pro The subject p between The propert Proposed Zo It is propose | y is zoned:and | es in the on the laboration on the laboration of | SISIE/W side of Weston |
| The subject : | property is legally described | l as follows (includ | le sidwell numbers): |
| | | | |

| FIGDELEA CAR | ner_Information | |
|-----------------------------------|---|-------------|
| Name | William Macsty | |
| Address | 2379 Wood Lours Do | |
| City | 4 /m/Enford | |
| State | Michigan | |
| ZIP Code | 48329 | |
| elephone | Main: Cell: 48 435 2780 Fax: | |
| E-Mail | WTMESto (E) not. Can | |
| hotographs | Agent/rep. of the owner Other d will be used for the following purpose (provide as much detail as possible with , sketches, site plans, written documents, etc.). | |
| | | • |
| - Park of the second of the first | | |
| | | _ |
| | · | - |
| | | - - - |
| ate the reas | on for the Zoning Man Amendment, particularly the manner in which the City wil | |
| | on for the Zoning Map Amendment, particularly the manner in which the City will amendment is approved and why such change will not be detrimental to the public | |
| enefit if the | on for the Zoning Map Amendment, particularly the manner in which the City wil | |
| enefit if the | on for the Zoning Map Amendment, particularly the manner in which the City will amendment is approved and why such change will not be detrimental to the public or the property rights of other persons located in the vicinity of the site. | |
| enefit if the | on for the Zoning Map Amendment, particularly the manner in which the City will amendment is approved and why such change will not be detrimental to the public | |
| enefit if the | on for the Zoning Map Amendment, particularly the manner in which the City will amendment is approved and why such change will not be detrimental to the public or the property rights of other persons located in the vicinity of the site. | |
| enefit if the | on for the Zoning Map Amendment, particularly the manner in which the City will amendment is approved and why such change will not be detrimental to the public or the property rights of other persons located in the vicinity of the site. | |
| enefit if the | on for the Zoning Map Amendment, particularly the manner in which the City will amendment is approved and why such change will not be detrimental to the public or the property rights of other persons located in the vicinity of the site. | |
| enefit if the | on for the Zoning Map Amendment, particularly the manner in which the City will amendment is approved and why such change will not be detrimental to the public or the property rights of other persons located in the vicinity of the site. | |
| enefit if the | on for the Zoning Map Amendment, particularly the manner in which the City will amendment is approved and why such change will not be detrimental to the public or the property rights of other persons located in the vicinity of the site. | |
| enefit if the | on for the Zoning Map Amendment, particularly the manner in which the City will amendment is approved and why such change will not be detrimental to the public or the property rights of other persons located in the vicinity of the site. | |
| enefit if the velfare and | on for the Zoning Map Amendment, particularly the manner in which the City will amendment is approved and why such change will not be detrimental to the public or the property rights of other persons located in the vicinity of the site. Show of home have hard to the public of the site. | |
| enefit if the relfare and | on for the Zoning Map Amendment, particularly the manner in which the City will amendment is approved and why such change will not be detrimental to the public or the property rights of other persons located in the vicinity of the site. Show of home have been detrimental to the public or the property rights of other persons located in the vicinity of the site. | |
| enefit if the relfare and | on for the Zoning Map Amendment, particularly the manner in which the City will amendment is approved and why such change will not be detrimental to the public or the property rights of other persons located in the vicinity of the site. Show of home have been detrimental to the public or the property rights of other persons located in the vicinity of the site. | |
| enefit if the | on for the Zoning Map Amendment, particularly the manner in which the City will amendment is approved and why such change will not be detrimental to the public or the property rights of other persons located in the vicinity of the site. Show of home have been detrimental to the public or the property rights of other persons located in the vicinity of the site. | |

therein stated to be upon information and belief and so as to those matters he/she believes it to be true.

228 W WALTON BLVD



not always be present on the map.

Oakland County Executive



248425 2780 · Cell 1. Alport IT May Concerns NS A Condition to The recoving. The recoved Parcel or Reparty Will revert back to the Consul Coving district of a Thopashy Licenself Canabis Lacility is not operating And not open to the public Within three years from date of Pontine City Courcil Apprount Tours Mas some downt. Janks, Covey Cake me. 228 W. Water Blud. Pontlac, 1/1: 48540

#13 RESOLUTION



CITY OF PONTIAC OFFICIAL MEMORANDUM

TO:

Honorable Council President and City Council Members

FROM:

Dr. Deirdre Waterman, Mayor

DATE:

November 14, 2019

Cc:

Jane Bais DiSessa, Deputy Mayor; Anthony Chubb, City Attorney: and

Garland Doyle, Interim City Clerk

RE:

Resolution to Re-Appoint the following individuals to the City's Planning

Commission: Mona Parlove for a term ending June 30, 2021 and Dayne

Thomas to the Planning for a term ending June 30, 2022.

As you are aware, the Planning Commission has several members with expired terms, in order to address this matter, for your consideration, the following resolution is recommended:

Whereas, Article V. Section 2-372 of the Municipal Code, the Planning Commission is comprised of six non-elected officials and the Mayor or his/her designee; and

Whereas, there are currently several appointments with expired terms on the Planning Commission; and

Whereas, according to State Law and City Ordinance, the Mayor shall appoint the commissioners subject to the approval by a majority of the City Council.

Now therefore, be it resolved that based upon the recommendation of the Mayor, that the City Council reappoint Mona Parlove to serve on the City's Planning Commission for a term ending June 30, 2021 and to reappoint Dayne Thomas to serve on the City's Planning Commission for a term ending June 30, 2022.

Attachments

ibd

Subject: Follow up to the interview of my Planning Commission appointment

Good afternoon, City Council Members -

Thank you for the opportunity to talk with you yesterday. I know how busy everyone is, so I appreciated the time you each had to share with me.

After we parted company, I had a few thoughts I wanted to share. The initial interview I had with the Council Members last year was much shorter. This year, we certainly did not have enough time to discuss all the topics mentioned, nor did I have the ability to answer all the questions which were asked of me, due to the limited time of our meeting.

Please be aware that I've had over 45 agenda items I was asked to consider while having the honor of being a Planning Commissioner, thus far. While one item of the 45 seemed to be the primary focus of our meeting yesterday -- the drag racing event on the Silverdome grounds — the other 44 items which were considered over the course of this year were important items to the appropriate petitioners, as well. If there were any outstanding concerns from those approximately 44 items, I think someone would have mentioned something yesterday...so, from that perspective, I am happy that most everything else seems to be satisfactory..

In regard to my showing empathy and compassion toward my fellow residents who have come out to express their feelings about the various petitioner's requests for variances or special exceptions from the Planning Commission, a few moments from my "tenure" come to mind. The first was when a petitioner wanted to build a Dollar Store within an extremely close proximity to our City Hall. Though the parcel was zoned to accept that proposed business, neighbors came to share their opposition to having an adjoining parcel modified to allow the business to move forward. After much consideration of the residents' comments and overall positions, I voted to deny that petitioner's request for the variance that was sought.

In November, a petitioner wanted to repurpose a former General Motors plant site, and needed a special exception permit to move forward with his intended plan. Several residents came out, and shared their views. When it was discovered the petitioner was potentially creating a nuisance at the site for the neighbors (with noise & dust), we worked collectively to address the solution to the request. Per always, I was extremely mindful of the residents that evening. The decision made by my fellow Commissioners and myself was one that reached a middle ground, which seemingly worked for pretty much everyone in the room that evening.

In some cases, while I do listen to all residents who publicly share their feelings, I may not feel it is best for the City to "go along with" the residents who have spoken their views at a Planning Commission meeting. For example, a couple of months ago, a long-time business owner in Pontiac wanted to add packaged beer and wine sales to his existing Dollar Store business. Many neighbors came out in full support of that business owner, and shared their reasons of support of the request. However, my personal feeling was that we already have far too many opportunities to purchase alcohol in the city. Even though neighbors came out to let the Commissioners know their feelings, I voted to deny the requested variance. I was evaluating the long term ramifications, while being mindful of what I think is best for our City. The requested way of "enhancing" an existing business by that business owner did not make sense to me, even though the majority of the neighbors who spoke that night were in support of the business owner's request.

Dr Taylor Burks brought up extra vehicle parking at the Silverdome, which had been approved for car storage. That vote had taken place prior to my being a Planning Commissioner. She also mentioned a former Planning Commissioner who had chosen to take herself off the Commission. No one has stepped away from the Planning Commission while I have been a part of it, so I don't know what Dr Taylor Burkes was referencing.

As a follow up to the drag strip event in August on the Silverdome grounds....I did subsequently learn the event was a huge success for those who put it on. So much so, the event creators are hoping to repeat the event in 2016, ideally somewhere in Pontiac. I understand there were over 10,000 people who attended. To have more than 10,000 people for one event

Mona Parlove 1

in our great city for only a few hours is pretty impressive, I think. I spoke to several people who visited, and they all had a fun time, they loved seeing the tremendous turn out, and I did not hear one negative comment. I still think the vote to approve the permit was the right vote for Pontiac, overall. If the request were to put a permanent drag strip at that site, my vote would not have been the same.

As for the Silverdome, itself, I am beyond disappointed in what I see has happened to that structure. However, the Planning Commission does not have the authority to enforce code violations. I mentioned that fact the night we approved the permit for the drag strip event. Please do keep that one fact in mind, Council Members, especially as we move forward—the Planning Commission must consider what is put in front of us as a commission, and we can't make building owners and business owners comply with code requirements. My suggestion for Pontiac to deal with the Silverdome owner would be to find a way to place liens on the title to the property, for outstanding fees and fines which he most certainly must owe the city, by now. Hopefully, that will be the impetus for him to start to comply with what is required of him as a property owner. When he sells the property, he would have to pay off the liens that have been placed against the title, or he cannot transfer the ownership to the new buyer.

When Mayor Waterman asked me to be a Planning Commissioner, I was extremely humbled and Incredibly honored. I still feel that way, and I shall for as long as my commission lasts. My mind is open when I attend every Planning Commission meeting. I listen closely to all information presented by those who speak and share what they have to share. I am not capricious in my decisions. I do not know where the term "executive branch" comes from, when asked yesterday if that is what I consider when I render a decision for a petitioner. Rather, I try to look ahead at what is best for the City, as a whole.

I have had several people tell me that they like to watch our current Planning Commission meetings when we are in session, or, when the meetings rerun on the cable channel. They appreciate how we have respectful dialogue with each other, as well as the whole approach we take in being courteous to those who come into the Planning Commission meetings. I appreciate those comments, and I think our group of Commissioners are very gracious in how we treat each other and our guests in the audience — which would include our fellow residents. As Commissioners, accepted our appointments without any provisions for monetary compensation. We do our best, with the overall concern we have for a better Pontiac.

It is critical for all of us to collectively move Pontiac forward. Every single day, I do what I can to improve the undeserved reputation our City has, that our community is perceived as 'undesirable'. That the City has 'nothing to offer', and why would anyone want to live or work where all of us have chosen to live and work.

I believe I can be more effective in helping Pontiac succeed by being a Planning Commissioner. I am extremely proud of what I have contributed to the City, thus far. I have done so by conducting myself in a very fair and respectful way, while in the Planning Commission chambers, as well as in all aspects of my life. I believe we all lead by example, and I think it is critical to treat every single person with dignity.

I very much look forward to continuing my work as a Planning Commissioner. Additionally, I hope we can all find a time to sit together, as a collective group — the Mayor, City Council Members, Zoning Board Members, the Planning Commissioners, and anyone else within our City Hall who wants to see the City of Pontiac succeed — so we can not only learn a bit more about each other, but all work together in moving Pontiac forward with the same cohesive plan and positive outcome in mind.

Thank you -

Mona Parlove Associate Broker Hall & Hunter, Realtors 248.514.0685 cell

Mona Parlove, Planning Commission Application

Page 3 of 3

Interests/Reasons/Qualifications:

I am extremely passionate about being a part of the positive momentum that is underway in Pontiac. My belief is the level of integrity in our City needs to be simultaneously raised and embraced as a realistic expectation for our community. As a long-time resident, I feel I have a responsibility to help make a difference. It is a failacy to think that "someone else" is going to suddenly show up and "fix" everything. Rather, those who are going to make the needed corrections and improvements are people just like myself...the ones who are trying be good neighbors, while going through their day. Understanding that we are all responsible for where we live, and how we are each the face and the fabric of our community is a core belief of mine, and an important attribute which I would bring to the Planning Commission.

Boards/Commissions/Committees on which I have served:

Pontlac Master Plan Steering Committee, from March 2014 to present

District 2 Advisory Group, co-chair, from January 2014 to present

Elective offices I have held:

None

Other organizations, Pertinent Education, Hobbies/Interests

I have been a licensed real estate agent since 1987 (27 years, and a broker for 10 years), practicing my profession on a full time basis the entire time. I have acquired an expansive (mental) database of information, as it pertains to construction and materials used in residential, and sometimes, commercial applications. While serving on the Planning Commission, I will be able to readily access this acquired information while making the important decisions presented to the City by various netitioners.

Also, I have been in virtually every community in Oakland County, as well as scores in Wayne, Macomb, Livingston & Washtenaw Counties. The "real time" experiences of transacting real estate in these communities affords me the opportunity to see how the various neighboring municipalities function on a daily basis, as well as with an overall longer view.

I am a member of the Pontjac Women's Round Table, focusing on positive interaction and change in the City of Pontjac.

Interests are expansive – food (cooking & enjoying), running, biking, interacting with people, art, reading, writing, music of all types, travel, volunteering, photography, independent films, baseball, trying to learn something about everything, being a good person that makes a small difference every day if possible.

To be asked to be a Planning Commissioner is an honor beyond my greatest dreams. If confirmed, I will do all I can to help move Pontiac forward and in a direction the residents can all be groud of.



Click here to print the completed CITY OF Potent for mailing to the City Clerk.

13 100

CANDIDATE QUESTIONNAIRE BOARDS & COMMISSIONS

| | CORMON DISTRICT | |
|---|---|--|
| DATE September 30, 2014 | · | • |
| NAME_Mona Parlove . | | |
| ADDRESS |) ZIF | ,48341 |
| PHONE (home) | PHONE (business or cell). | |
| EMAIL | | , |
| The City of Pontlee wishes to thank you for Commission. Your Candidate Questionnaire with any Board or Commission that you expressed updated Candidate Questionnaire at any time, Please be advised that the information contain the Mayor, City Council and other appropriate Commissions. Page 2 of this Candidate Questions. | ili be kept on file and ontored for consideration an interest in for a period of two years. Please the first in for a period of two years. Please the first interest in for a personnel as vecencies or openings occur on thomation may also be included in any City Go | n for posted openings on se feel free to submit an nd will be reviewed by the various Boards or uncil Meeting Agenda |
| Packet which is published and made available phone numbers and a-mail, contained here on the below boards or com- | Page 1 will not be published in an Agenda Pag | cket. |
| www.pontlao.ml.us. | , | |
| BOARDS/COMMISSIONS ON WHICH YOU WANT TO S | SERVE: | |
| Appointed by City Council | Appointed by Mayor, Confirmed by City Council | |
| □ Board of Appeals □ Income Tax Board of Review □ Zonling Board of Appeals □ Board of Reviow □ General Employee Retirement System | ☐ Tax Increment Financing At Redevelopment Authority ☐ Historic District Commission ☐ Local Officers Compensation ☐ Arts Commission ☐ Construction Code Board of Benning Commission ☐ Housing Commission, HeCou | oth, he count consense on commission Appeals, he constitution |
| | | |

Rev 01/14

Paga 1 of 2

79 293

| PONTIAG RES | SIDENT FOR: auxipus, 20 disension 191 years | |
|--|--|-----|
| ÓCCHPATION | · Rosidential Real Estato Salos | |
| 00001111121 | et # | • . |
| INTERESTO/ | REASONS/QUALIFIDATIONS BEE MITTACHED | |
| HOARDS/COM | mmissions/committees on which you have served (List Municipalities and Dates/VIE) | |
| None | FIGES THAT YOU HAVE HELD HIZATIONS PERTINENT EDUCATION HOBBIES/INTERESTS (**) | |
| ADDITIONAL | | |
| | completed form to: City of Pohiliso, Clerk's Office, 47450 Woodward Avenue, Pohiliso, Mi 48342or fax to Dior click the e-mail tobion the first page to send form by e-mail. | |
| | disclosure of potential conflict of interest | |
| decision maki | old any potential conflict of Interest, I, the undersigned, agree not to be involved in any recommendations or ng regarding any agencylles) or antity(les) for which I serve in the following capacity(les) which may contract or Nit the City of Pooliac. | |
| Agency: Capacity in W Signature: Date: | Does not apply Alcy 1. Serve: Milling 1. 1. 1. 1. 1. 1. 1. 1. 1. 1. 1. 1. 1. | • |
| | • • | |

Rev 01/14

Paga 2 of 2

July 31, 2018

Dear Honorable Mayor Waterman

Thank you for the opportunity to serve the Pontiac Planning Commission.

As you know, I have served on the Planning Commission since 2011, and during my tenure as Chairman, I have presided over more than 400 planning proposals and in turn, the Planning Commission have approved some of the biggest developments in Pontiac history, including but not limited to:

- ➤ · M-1 Concourse
- ➢ Ultimate Soccer
- > Wessen Lawn Tennis Club
- > Challenger Stamping
- > Williams Aerospace
- > GM Global Propulsion Systems (multiple expansions)
- > Washington Junior High School repurposed as Senior Living

Indeed, during my tenure as Chair, the Pontiac Planning Commission have recommended for approval a glut of vacant industrial sites that were repurposed into viable, tax revenue producing enterprises for which the City of Pontiac can be proud.

Moreover, during my tenure the Planning Commission have approved hundreds of smaller commercial enterprises as well which are the lifeblood of any community, and altogether, large and small, it has resulted in hundreds of thousands of dollars of new tax revenue for the City of Pontiac.

I am especially proud of the fact that a multitude of business owners, large and small, have thanked me for the respect and dignity for which they were treated by our commissioners during their presentations to Planning Commission: I am proud of that, because as Chair I seek proper decorum and for the most part, my wishes have been fulfilled.

In closing, my professional background earned over 40 years in Marketing, Product Planning and Product Development with some of the largest corporations in the world has uniquely prepared me to Chair the Pontiac Planning Commission, so I think I am well suited to bring professional guidance and expertise to the Planning Commission for another term.

Thank you for the opportunity to serve you and the City of Pontiac.

Respectfully,
Dayne Thomas
Chair, Pontiac Planning Commission
Chair, GM Modern Housing Board of Directors

Personal Bio Dayne Thomas Chairman, Pontiac Planning Commission

Pontiac, MI 48342 dayne@daynethomas.net

Dayne Thomas was born and raised in Pontiac, Michigan but a business odyssey took him across the US and Asia Pacific...and then back!

He worked for companies as diverse as GM, BMW, AIG, Aon and Gulf States Financial Services and lived and worked in cities as diverse as Pontiac, Denver, Houston, LA, NY, Hong Kong, Tokyo and Melbourne (Australia).

Dayne Thomas was born and raised on Pontiac's near north side in the modest, Historic neighborhood known as GM Modern Housing...a planned housing development conceived by Pierre DuPont, GM Chairman and largest shareholder of GM (at the time), as well as patriarch of DuPont Companies. It was Pierre DuPont who visualized and developed the 61 acre site circa 1919 to 1926.

Dayne Thomas family moved to Pontiac in the mid 1930's...his father worked at Baldwin Rubber Company (a major automotive supplier of the day), where he was responsible for Chemical Department and Salvage...while his mother worked at Pontiac Motor in Salary Payroll.

The family moved into their home on Oliver Street, (GM Modern Housing) in September 1945 and Dayne Thomas was born in November 1945.

The tragic death of Dayne's father in 1956 meant the family would not move from Oliver Street, so the modest house on Oliver Street, in GM Modern Housing is the only family home Dayne Thomas has known.

Dayne Thomas matriculated Pontiac Schools: McCarroll Elementary, Lincoln Jr. High School and Pontiac Northern High School where he played Football, Basketball and Tennis (as Captain) and graduated in 1963. Prior to his senior year, he was nominated by VFW to attend prestigious, Wolverine Boy State.

Dayne Thomas went on to study Communication Arts at Michigan State University where he graduated with a BA Degree in Advertising in 1972 after proudly serving 2nd Infantry Division in the Republic of Korea during the Viet Nam era. He earned the rank of Sergeant/SP5 and was awarded an Army Commendation Medal as well as an Expedition Medal awarded by Republic of Korea.

Next page...

Dayne Thomas commenced his professional career with GMC Truck & Coach in Pontiac, Michigan as a Sales Engineer in 1972.

In 1980, as the domestic auto industry was suffering thru major economic turmoil, Dayne Thomas accepted a post with BMW of North America as a District Sales Manager living in Denver and overseeing the Rocky Mountain Region.

Then in 1984, Dayne Thomas moved to Southern California (Orange County) and accepted a post with General Group of Companies as Sales Manager in the Automotive Financial Services sector, overseeing the contiguous US.

In 1996, Dayne Thomas accepted a post with AIG as Regional Director in Southeast Asia, based in Hong Kong, overseeing consumer financial service operations in Singapore, Malaysia, Indonesia, Thailand, Philippine's and Guam.

In 1998, after overseeing the successful launch of consumer financial service programs with AIG in Southeast Asia, Dayne Thomas accepted a post with Aon Corp as Regional VP based in Tokyo, successfully overseeing a consumer financial service program developed specifically for Best Denki, Japan's largest electronic retailer.

In 1999, Dayne Thomas took a post with Aon in Melbourne (Australia) as Regional VP overseeing consumer financial service program developed exclusively for Fisher-Paykel, New Zealand's premier Consumer Appliance Manufacturer.

In 2002, Dayne Thomas repatriated to the US and accepted a post with Gulf States Financial Services (an affiliate of Toyota Financial Services) as Sr. Manager, Product Development based in Houston, TX.


In the fall of 2009, Dayne Thomas came full circle and moved back into the modest boyhood home where he was raised in Pontiac. The neighborhood is listed upon the National Register of Historic Places, and he has set about to restore the home true to its historical character.

Dayne Thomas says: "So many people have helped me, so I came back...to give back. While others moved out...I moved back...to give back to the city that gave me a start".

Dayne Thomas is single (divorced, no children) and proudly serves as Chairman, Pontiac Planning Commission; serves as Chair, GM Modern Housing Board of Directors (an association he founded), and served upon Master Plan Advisory Committee

Dayne is also owner/proprietor of "Oliver Street Farms and Vineyards", a personal revitalization project founded to clean up Urban blight and repurpose abandon parcels and convert dust and blight into Community Gardens...Orchards...Vineyards...and Open Air Farmers Market!

Dayne Thomas is a proud son of Pontiac...and a proud Alumnus of Michigan State University!



Pontiac, Michigan 48342 dayne@daynethomas.net

Professional Overview:

More than 40 years of experience in Marketing, Product Planning and Product Development domestically and internationally.

Professional Skills:

Planning, development and execution

Professional Experience:

GMC Truck & Coach (HQ, Pontiac, Michigan):

- > Sales Engineer
- > Market Research Analyst
- > Government Sales
- Municipal Fleet Sales
- ➢ Government Sales
- ➢ District Mgr

BMW North America (HQ, Montvale, NJ):

Sales Manager serving Rocky Mountain Region

General Group International (HQ, Harbor City, California-Automotive Financial Services):

Sales Manager serving contiguous 48 states

American International Group (HQ, New York-Insurance & Financial Services):

Regional VP (Southeast Asia Regional Office-Hong Kong, serving Singapore, Malaysia, Indonesia, Philippines' and Guam)

Aon Corp (HQ, Chicago, Illinois-Insurance & Financial Services):

- Regional Director (Tokyo, serving Japan and Korea)
- > Regional Director (Melbourne, Australia, serving Australia and New Zealand)

Gulf States Financial Services (HQ, Houston, Texas-Automotive Financial Services):

> Senior Manager/Product Planning, serving US Gulf States)

Civic Engagement:

- Chair, Pontiac Planning Commission (2011 to 2018)
- > Chair (and founder), GM Modern Housing Board of Directors (2016 to 2018)
- > Owner/Proprietor: Oliver Street Orchard/Vineyards/Community Gardens

#14 RESOLUTION



CITY OF PONTIAC OFFICIAL MEMORANDUM

TO:

Honorable Council President and City Council Members

FROM:

Dr. Deirdre Waterman, Mayor

DATE:

November 27, 2019

Cc:

Jane Bais DiSessa, Deputy Mayor; Anthony Chubb, City Attorney: and

Garland Doyle, Interim City Clerk

RE:

Resolution to Re-Appoint the following individuals to the City's Planning

Commission: Lucy Payne for a term ending June 30, 2023 and Ashley

Fegley to the Planning for a term ending June 30, 2022.

As you are aware, the Planning Commission has several members with expired terms, in order to address this matter, for your consideration, the following resolution is recommended:

Whereas, Article V. Section 2-372 of the Municipal Code, the Planning Commission is comprised of six non-elected officials and the Mayor or his/her designee; and

Whereas, there are currently several appointments with expired terms on the Planning Commission; and

Whereas, according to State Law and City Ordinance, the Mayor shall appoint the commissioners subject to the approval by a majority of the City Council.

Now therefore, be it resolved that based upon the recommendation of the Mayor, that the City Council reappoint Lucy Payne to serve on the City's Planning Commission for a term ending June 30, 2023 and to reappoint Ashley Fegley to serve on the City's Planning Commission for a term ending June 30, 2022.

Attachments

jbd

Lucy Payne

February 5, 2014

City of Pontiac Community Plauning Commissioners 47450 Woodward Aye. Pontiac, MI 48342

RE: City of Pontiac Planning Commissioners

To: The City of Pontiac Mayor and Planning Commissioners.

The attached resume will provide details of my previous and present qualifications and experience.

For the past 26 years, I have served as a Patient Relations Representative and Customer Service Trainer at Saint Joseph Mercy Oakland (SJMO). During that time, I have worked dlligently to foster mutually beneficial relationships with not only the associates, administrative team, medical staff, nursing and ancillary personnel and the City of Pontiac community. In my past role, I engaged the hospital personnel, physicians in resolving/mediating challenging issues that often involved risk cases with multiple departments and services in meeting customers expectations and satisfaction. The scope of my work provided me with a unique perspective on the wants and needs of patients, their families, and the community needs as well.

I am proud to have been involved in a number of SIMO committees that were charged with orchestrating some of SIMO most successful quality improvement activities such as Customer Service Training, Bruergency Department process improvement Task Force, Bruergency Wait Time and Dress-Code initiatives. I was also very instrumental in collaborating with SIMO Buildings and Ground Department, SMART Transportation Services and the City of Pontiac Building Department in implementing and the building of a bus shelter for the comfort of patients and the community that use the public transportation system.

My area of experience include organizational management, problem solving, investigation, mediation, behavioral management, grief consulting, interaction with diverse groups and addressing concerns of the community. I have also gained experience through my work as a consultant of a broad spectrum of business exposures to case studies and best practices in a variety of industries as an independent business owner Payne & Payne Consulting, LLC.

My educational credentials include a Associate Degree in Liberal Arts from Oakland Community College, Bachelor of Science degree in Human Resource Development from Oakland University, Master of Arts degree in Organizational Management and a Certificate of Mediator Training from Oakland Medication Center.

It has been my experience that committees and boards are most effective with individuals that are diverse in areas of knowledge, skills and expertise. As a visionary, I am very interested in utilizing my skills in the revitalization of the City of Pontiao's future plans that promotes a healthy and safe environment for our city residents, while generating revenue for the city.

It has been my absolute pleasure and an honor to serve with the City of Pontiac Mayor and Planning Commissioners. I look forward to utilizing my experience in building and bridging gaps in communication, strategic planning, creative thinking, collaboration, negotiation, and customer service. I look forward to my continual servicing the community and collaborating with you in designing the future City of Pontiac.

Sincerely,

Lucy Payne, BB, MS Payne & Payne Consulting, LLC

LUCY PAYNE

CAREER SUMMARY

An accomplished senior-level patient relations representative with 27+ years of experience managing customer grievances at St. Joseph Mercy-Oakland in Pontiac, Michigan, a 457-bed health system serving a diverse patient population in an urban setting. Collaborated with the CEO and C-level leadership team, physicians, risk management, nursing and others in resolving issues. Expertise in investigating and analyzing grievance data to proactively formulate strategies for preventing grievances and improving systems and processes. Grievance mitigation supported by achievement of a Master of Arts in Organizational Management, a Bachelor of Science in Human Resource Development, a certificate in Civil Mediator Training, and completion of a pre-licensing course in Life and Health Insurance.

PROFESSIONAL EXPERIENCE

P & P Consulting, LLC, Bingham Farms, Michigan 2003 – present Consultant - Organizational Management / 2003 – present Problem Resolution / Wediation

- Consulted on management and customer relations for a wide variety of businesses as a principal with P & P Consulting, LLC
 - Analyzed business process flow for medical group practices, automobile dealerships, and financial services firms; recommended process improvements
 - Trained staffs in customer service improvement techniques

Saint Joseph Mercy-Oakland, Pontiac, Michigan . 1984 - 8/2012
Patient Relations Representative 1984 - 8/2012

Patient Relations Management

- Managed oustomer complaints within St. Joseph Mercy-Oakland health system; complaints involve a wide-range of issues/disciplines (e.g., staff, billing, food service, housekeeping, safety, parking, pharmacy services, physical plant, etc.)
 - Interviewed customers to determine nature of complaint; employed customer relationship management and mediation techniques to negotiate win-win resolutions to issues identified
 - Collaborated with physicians and nursing and ancillary department heads and staff to improve customer service as well as investigate and resolve customer service issues
 - Identified incidents with the potential for legal / risk management involvement; advised risk management department heads of complaint;
 collaborated with risk management on incident investigation; served as liaison between patient/family and risk management department
 - Documented all customer complaints on computer database; tracked resolution of issues
 - Analyzed billing issues and made determination regarding billing, adjustments / reimbursement
 - Reviewed patient medical charts to determine validity of patient care issues / complaints; met with department heads, medical staff, nursing and ancillary staff to discuss issue resolution and future process improvement strategies
- Served as a liaison between customers/families and the Gift of Life and Michigan

Lucy Payne Page 2 of 2

> Bye Bank organizations, encouraging organ donation, providing grief counseling services, and educating patients and families on organ, tissue and eye transplants

- Responded to code calls and served as liaison between family members and physicians; provided grief/crisis counseling to patients and families
- Testified in court proceedings and assisted attorneys in lawsuit preparations
- Interviewed new hires for Patient Services Department; facilitated one-on-one
 and group interviews as well as candidate hiring discussions
- Trained medical residents and all new employees in customer/patient service
- Managed Oakland University Internship Program for Patient Representatives Process Improvement
- Analyzed all customer complaints to determine trends; met with department heads on an individual basis when tronds were evident; followed-up to ensure problem resolution.
- · Reengineered the patient death process and fetal demise protocols
- Championed the installation of a bus shelter near the hospital grounds; managed project coordination between the hospital's Administration and Buildings and Grounds Dept., the City of Pontiac and SMART Transit
- Compiled and analyzed patient satisfaction data on Briergenoy Services; drafted report / presented findings to Process Improvement Team; worked with physicians and staff to improve response time and customer relations
- Resolved employee identification by customers challenge by instituting a colorcoded uniform (by staff classification) policy
- Collaborated with security and risk management personnel to reengineer process for securing patient belongings; instituted policy debiting departmental budgets for patient reimbursement for lost items

| Waterford School District, Waterford, Michigan | 1974-82 / 1988-97 |
|--|-------------------|
| Substitute Teacher (Grades K-12) | 1988 - 1997 |
| Instructional Technician (Grades K-12), | 1974 - 1982 |
| Montgomery Developmental Training Center | |
| | |

| Detroit College of Business, Femdale, Michigen | <u> 1976 - 19</u> 80 |
|---|----------------------|
| Dean of Students / Proctor (part-time position) | 1976 - 1980 |
| Pontiac Schools/Seniors Fitness Program (part-time) | 1982-1982 |

Master of Arts in Organizational Management University of Phoenix, Troy, Michigan Campus

February 2004

Bachelor of Science in Human Resource Development June 1985 Oakland University, Rochester, Michigan

Givil Mediator Training, 40-Hour Course
Oakland Mediation Center, Bloomfield Hills, MI

November 2012

Additional Professional Development:

- Certificate, Pre-Licensing Course in Life & Health Insurance, Financial Services Institute, Novi, MI, November 2013
- · Planning Commissioner, City of Pontiac, MI, 11/2012 present
- Board Member, Baldwin Center, Pontiac, MI, 2005 2013
- · Committee Appointments at Saint Joseph Mercy-Oakland, Pontiac, MI
 - Member, Chief Executive Officer Advisory Committee, 2002
 - Member, Speaker's Bureau, 1991 8/2012
 - Founder and Chair, Hospital Grievance Committee, 2003 8/2012

Honors/Awards

APPOINTMENTS

Honored as one of the top donor facilitators, Michigan Bye Bank, 2000

EDUCATION

E. Ashley Fegley



Objective

Contribute to my community by volunteering for the Pontiac Planning Commission

Education

2009-2012 Lawrence Technological University

Southfield, MI

Master of Architecture Professional Degree Program

- Concentration in Sustainability Studies
- GPA: 3.5

2007

New Horizons Computer Learning Center

Troy, MI

Certificate of Completion for Macromedia Classes

• Web design with Dreamweaver and Flash

2001-2005 Lawrence Technological University

Southfield, MI

· Bachelor of Science in Architecture

- GPA: 3:5
- * Computer programs: Autocad 2005, 3dmax, Adobe Illustrator and Photoshop
- * Building Systems: commercial and residential
- Structural Engineering
- · Landscape Design

1997-2001

Oakland Community College

Oaldand County, MI

Associate in Applied Science: Computer Information Systems

- GPA: 3.7
- Networking
- Web design

Work Experience

2005-current Alexander Bogaerts + Associates, P.C.

Bloomfield Hills, MI

- Construction documentation
- SPA, PDD, PUD documentation
- Website design and implementation, www.bogaerts.us & www.newtonrifles.com
- · Head of the ITT department
- * Code Research
- · Presentation work: rendering elevations and site plans
- * Specifications and materials research

2001-2006

Oaldand Hills Equestrian Center

Oakland Township, MI

1999-2001

Riding Instructor (Self-employed)

Macomb Township, MI

1997-1999

Springbrook Stables

Sterling Heights, MI

opingotook stables

• Taught all aspects of equine care

• Evaluated and trained horses for sale or purchase

Job required extensive knowledge and communication skills

Taught classes containing 1-4 students ranging in ages from 6-60 years.

Competed and trained students in Hunter/Jumper shows within Midwest

2000-2001 Healt

Health Improvement Network

Southfield, MI

Performed office and clerical tasks: typed dictations and filed paperwork

1999-2000 Goldner-Walsh Nursery

Pontiac, MI

· Provided friendly customer service

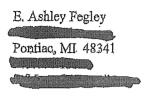
· Helped propagate new plants and cared for existing

1996-1997

Racetrack Veterinary Services

Livonia, MI

- Performed office and clerical tasks: helped with billing and handled collections
- * Assisted veterinarians
- Developed x-rays and sterilized equipment



August 3, 2018

Building, Safety and Planning Division City Hall 47450 Woodward Avenue Pontiac, MI 48342 248.758.2816

RE: City of Pontiac Planning Commissioner Appointment

Dear Mayor Waterman,

For the past fifteen years, I have called Pontiac home. I love the area, my neighbors and the community. I am invested in the City of Pontiac and would like to continue to serve the City as a member of the Pontiac Planning Commission.

I have been working in the building industry as a Project Manager at Alexander V. Bogaerts + Associates for over 13 years. The firm has a vast experience with a wide variety of building typologies for over 39 years. It has specializes in residential housing such as custom single family, production single family, condominiums, apartments, and senior housing but also takes on projects that are commercial, office and renovations. Being a small firm, I have been able to work on many of these types of projects. Currently, I have begun taking the ARE 5.0 NCARB tests to earn my Architectural License and hope to have it next year. I thoroughly enjoy my occupation and believe my experience is an asset to the commission and the City of Pontiac.

Sincerely.

E, Ashley Fegley



CITY OF PONTIAC



CANDIDATE QUESTIONNAIRE BOARDS & COMMISSIONS

| | | COUNCIL DISTRICT_ | |
|---|--|--|---|
| DATE | August 3, 2018 | | |
| NAME | E. Ashley Fegley | | , |
| ADDRESS | | • | Zip 48341 |
| PHONE (hom | ne) | PHONE (business or cell) | 248.334.5000 |
| EMAIL | | | |
| Commission any Board or updated Can Please be ad the Mayor, Commissions Packet which phone numbinformation rewww.pontlac. | Pontiac wishes to thank you for you Your Candidate Questionnaire will Commission that you expressed and didate Questionnaire at any time. It is concil and other appropriate pears. Page 2 of this Candidate Question is published and made available ers and e-mail, contained here on Page 1 of the below boards or commendate. MISSIONS ON WHICH YOU WANT TO SEI | be kept on file and entered for con Interest in for a period of two yet in this Questionnaire is not confirsonnel as vacancles or openings nnaire may also be included in a for public inspection in print and age 1 will not be published in an Aussions can be found on the City's | nsideration for posted openings on ears. Please feel free to submit an idential, and will be reviewed by occur on the various Boards or ny City Council Meeting Agenda on the Internet. Your address, genda Packet. |
| Appointed by | | Appointed by Mayor | |
| □ Zoning Boa □ Board of R | x Board of Review ard of Appeals | Redevelopment / Historic District (Local Officers Co Arts Commission | nancing Authority/Brownfield Authority Commission, No Council Confirmation Impensation Commission Be Board of Appeals, No Council Confirmation Sission |

| PONTIAC RESIDENT FOR; _+/- 15years | , |
|---|----------|
| OCCUPATION Project Manager at an Architectural Firm | |
| | |
| INTERESTS/REASONS/QUALIFICATIONS I have enjoyed applying my professional experience to serving on the Pontiac Planning Commission and would like to continue doing so. BOARDS/COMMISSIONS/COMMITTEES ON WHICH YOU HAVE SERVED (LIST MUNICIPALITIES AND DATES) Pontiac Planning Commission 2011 - current | |
| None ** | • |
| OTHER ORGANIZATIONS PERTINENT EDUCATION HOBBIES/INTERESTS 2012-2016 - Pontiac Youth Assistance website design and implementation 2014-2017 - Destination Imagination team coach at Martell Elementary in Troy, MI ADDITIONAL INFORMATION | |
| Please return completed form to: City of Pontiac, Clerk's Office, 47450 Woodward Avenue, Pontiac, MI 48342 or fax 248.758.4744 or click the e-mail tab on the first page to send form by e-mail. | t to _ ' |
| DISCLOSURE OF POTENTIAL CONFLICT OF INTEREST | · |
| In order to avoid any potential conflict of interest, i, the undersigned, agree not to be involved in any recommendation decision making regarding any agency(les) or entity(les) for which I serve in the following capacity(les) which may consubcontract with the City of Pontiac. | |
| Agency: Alexander V. Bogaerts + Associates, P.C. | |
| Capacity In Which I Serve: Project Manager Signature: Con Control of the Control | |

#15 RESOLUTION



CITY OF PONTIAC Department of Building Safety & Planning Planning Division

47450 Woodward Ave • Pontiac, Michigan 48342 Telephone: (248) 758-2800

Mayor Deirdre Waterman

TO:

HONORABLE MAYOR, COUNCIL PRESIDENT AND CITY COUNCIL

FROM:

VERN GUSTAFSSON – PLANNING MANAGER

DONOVAN SMITH - CITY PLANNER

THROUGH THE OFFICE OF DEPUTY MAYOR, JANE BAIS-DISESSA

SUBJECT:

RESOLUTION TO SCHEDULE PUBLIC HEARING

2020-2024 CITY OF PONTIAC PARKS & RECREATION MASTER PLAN

DATE:

JANUARY 8, 2020

The City of Pontiac is in the final stages of completing the 2020-2024 Parks & Recreation Master Plan. To ensure the 2020-2024 Parks & Recreation Master Plan is completed, adopted, and the city remains eligible for DNR Trust Fund Grants for the year 2020 through 2024, the Planning Division has provided a schedule to accomplish this by February 1, 2020 Department of Natural Resources deadline.

In compliance with the Department of Natural Resources (DNR) requirements for Parks & Recreation Masterplan adoption, the Planning Division is requesting the Pontiac City Council to hold a Public Hearing on January 21, 2020. This process allows the city to take advantage of the potential funding and grant benefits as well as adopting a sound Parks & Recreation Master Plan that is designed as a guide for improving our community health and wellness programs and our city park systems.

The Planning Division request the following action of City Council at the regular schedule meeting January 14, 2020:

- 1. Request to schedule Public Hearing for January 21st
- 2. Public Hearing and Resolution for adoption on January 21st



CITY OF PONTIAC Department of Building Safety & Planning Planning Division

47450 Woodward Ave • Pontiac, Michigan 48342 Telephone: (248) 758-2800

Mayor Deirdre Waterman

City of Pontiac Parks and Recreation Master Plan 2020-2024 For the City of Pontiac, Oakland County, Michigan

Resolution to Schedule Public Hearing

WHEREAS, that the Pontiac City Council will hold a PUBLIC HEARING at its Regular Meeting on January 14, 2020 beginning at 6:30 p.m. at the Pontic City Hall, 47450 Woodward Avenue Pontiac, Michigan 48342 in the upper level Council Chambers to receive comments on the proposed 2020-2024 City of Pontiac Parks and Recreation Master Plan.

WHEREAS, the 2020-2024 Parks & Recreation Master Plan can be viewed on the City of Pontiac Website: http://www.pontiac.mi.us/departments/community_development/planning_and_zoning/parks_and_rec reation_masterplan.php

WHEREAS, NOTICE IS FURTHER GIVEN that the text of the proposed Parks and Recreation Master Plan may be examined at the Pontiac Public Library, 60 East Pike Street, Pontiac, Michigan 48342 and Pontiac City Hall 47450 Woodward Avenue Pontiac, Michigan 48342 during normal business hours.

NOW, THEREFORE BE IT RESOLVED, that a Public Hearing for the City of Pontiac 2020-2024 Parks & Recreation Master Plan be held on January 14, 2020 beginning at 6:30 p.m. at the Council Chambers in Pontiac City Hall, 47450 Woodward Avenue, Pontiac, Michigan 48342.



CITY OF PONTIAC Department of Building Safety & Planning Planning Division

47450 Woodward Ave • Pontiac, Michigan 48342 Telephone: (248) 758-2800

Mayor Deirdre Waterman

City of Pontiac Parks and Recreation Master Plan 2020-2024 For the City of Pontiac, Oakland County, Michigan

Resolution for 2020-2024 Parks and Recreation Master Plan Adoption

WHEREAS, the City of Pontiac has undertaken a planning process to determine the recreation and natural resource conservation needs and desires of its residents covering a five-year period for the years 2020 through 2024, and

WHEREAS, the City of Pontiac began the process of developing a citywide recreation plan in accordance with the most recent guidelines developed by the Department of Natural Resources that were made available to local communities, and

WHEREAS, residents of the City of Pontiac were provided with a well-advertised opportunity during the development of the draft plan to express opinions, ask questions, and discuss all aspects of the parks and recreation plan, and

WHEREAS, the public was given a well-advertised opportunity and reasonable accommodations to review the final draft plan for a period of at least 30 days, and

WHEREAS, a public hearing was held on January 14, 2020 at Pontiac City Hall to provide an opportunity for all residents of the planning area to express opinions, ask questions, and discuss all aspects of the City of Pontiac Parks and Recreation Master Plan 2020-2024, and

WHEREAS, the City of Pontiac has developed the plan as a guideline for improving recreation and enhancing natural resource conservation for the City of Pontiac, and

WHEREAS, after the public hearing, the Pontiac City Council voted to adopt the City of Pontiac Parks and Recreation Master Plan 2020-2024.

NOW, THEREFORE BE IT RESOLVED the Pontiac City Council hereby adopts the City of Pontiac Parks and Recreation Master Plan 2020-2024.